CO ENVIRONMENTAL RESOURCE INVENTORY OD





 Image: Contract of the contract

fregati

prepared by:



with: The Environmental Commission of Evesham Township

2009



The Delaware Valley Regional Planning Commission is dedicated to uniting the region's elected officials, planning professionals and the public with a common vision of making a great region even greater. Shaping the way we live, work and

play, DVRPC builds consensus on improving transportation, promoting smart growth, protecting the environment and enhancing the economy. We serve a diverse region of nine counties: Bucks, Chester, Delaware, Montgomery and Philadelphia in Pennsylvania; and Burlington, Camden, Gloucester and Mercer in New Jersey. DVRPC is the federally designated Metropolitan Planning Organization for the Greater Philadelphia Region - leading the way to a better future.

The symbol in our logo is adapted from the official DVRPC seal, and is designed as a stylized image of the Delaware Valley. The circular shape symbolizes the region as a whole. The diagonal line represents the Delaware River and the two adjoining crescents represent the Commonwealth of Pennsylvania and the State of New Jersey."

DVRPC fully complies with Title VI of the Civil Rights Act of 1964 and related statutes and regulations in all programs and activities. DVRPC'S website may be translated into Spanish, Russian, and Traditional Chinese online by visiting www.dvrpc.org. Publication and other public documents can be made available in alternative languages or formats, if requested. For more information, please call (215) 238-2871.

This Environmental Resource Inventory was funded by a Smart Growth Assistance Grant from the Association of New Jersey Environmental Commission's (ANJEC). Matching funds were provided by the Township of Evesham and by the Delaware Valley Regional Planning Commission.

TABLE OF CONTENTS

| ACKNOWLEDGEMENTS | v |
|---|----|
| INTRODUCTION | 1 |
| BRIEF HISTORY | 3 |
| EVESHAM TOWNSHIP: LOCATION, SIZE, & LAND USE | 9 |
| THE PINELANDS | 9 |
| NATURAL RESOURCES | 15 |
| PHYSIOGRAPHY | |
| TOPOGRAPHY AND SURFACE LANDSCAPES | |
| SOILS | |
| Soil Quality Classification | |
| Hydric Soils | |
| Soil Series | |
| Soil Limitations for Development | |
| STEEP SLOPES | |
| CLIMATE | |
| Precipitation and Storm Events | |
| Growing Seasons | |
| AIR QUALITY | |
| SURFACE WATER RESOURCES | |
| Watersheds | |
| Streams | |
| Lakes and Ponds | |
| Wetlands | |
| Agricultural Wetlands | |
| Vernal Pools | |
| Floodplains | |
| Surface Water Quality | |
| Causes of Water Quality Impairments | |
| Aquifers | |
| Groundwater Recharge | |
| Water Supply Wells | |
| BIOLOGICAL RESOURCES | |
| NATURAL VEGETATION | |
| Wetlands | |
| Upland Forests | |
| Grasslands and Agricultural Lands | |
| LANDSCAPE PROJECT PRIORITY HABITATS | |
| Landscape Project Data on Upland Forest Habitat | |
| Landscape Project Data on Emergent Wetland Habitat | |
| Landscape Project Data on Forested Wetland Habitat | |
| Landscape Project Data on Grassland-Species Habitat | |
| NEW JERSEY PINELANDS STUDIES | |
| ANIMAL COMMUNITIES | |
| Invertebrates | |
| Vertebrates | |
| THE BUILT ENVIRONMENT. | |
| POPULATION AND HOUSING | |
| TRANSPORTATION | |
| MUNICIPAL SERVICES | |
| Drinking Water | |
| | |

| Sewer | 88 |
|---|-----|
| Trash and Recycling | 89 |
| Education | 89 |
| HISTORIC RESOURCES | |
| EXISTING OPEN SPACE | 96 |
| ENVIRONMENTAL ISSUES | 101 |
| KNOWN CONTAMINATED SITES | 101 |
| The Ellis Property | 101 |
| The Aerohaven Site | 102 |
| The PH-32 Nike Missile Battery | 108 |
| RADON | |
| FLOODING | |
| DRINKING WATER WELLS | |
| Tetrachloroethylene Contamination in Evesham Township Wells | |
| Berlin Well #12 | |
| SOURCES OF INFORMATION | 113 |
| CITATIONS | 122 |
| APPENDICES | 125 |
| Appendix A: Vernal Pools in Evesham Township | |
| Appendix B: Federal & State Conservation Programs for Farmers | |
| Appendix C: Private Well Testing Act | |
| Appendix D: Streamside Plants Documented In Pineland Areas Of Evesham Township | |
| Appendix G: State Threatened and Endangered Species | |
| Appendix H: Partial Inventory Of Locally Significant Historic Sites In Evesham Township | |

TABLES

| Table 1: | Type and Size of Pinelands Management Areas | 10 |
|-----------|--|-----|
| Table 2: | Evesham General Land Use/Land Cover Classes (2002) | 11 |
| | Evesham Township Detailed Land Use/Land Cover (2002) | |
| Table 4: | Evesham Township Soils | 18 |
| Table 5: | Agricultural Values for Evesham Soils | 16 |
| Table 6: | Soil Limitations for Development | 23 |
| | Air Quality Index | |
| | Watersheds and Subwatersheds in Evesham | |
| Table 9: | Evesham Township Streams | 36 |
| | Flood Hazard Area Acreage | |
| Table 11: | Water Quality Classifications of Streams in Evesham | 43 |
| Table 12: | 2008 Draft Integrated List of Waterbodies by Subwatershed, Evesham Township | 46 |
| Table 13: | New Jersey's 303(d) Draft List of Impaired Waters with Priority Ranking, August 2008 | 47 |
| Table 14: | New Jersey AMNET Sampling Locations for Evesham Waterways | 48 |
| Table 15: | Pinelands Water Quality Monitoring Sites in the Rancocas Creek Basin in Evesham | |
| | Township | 50 |
| Table 16: | Stormwater Management Statewide Basic Requirements | 53 |
| | Evesham NJPDES Permits | |
| | Public Water Supply Wells | |
| | Public Non-Community Wells | |
| Table 20: | Evesham Township Natural Vegetation | 68 |
| Table 21: | Landscape Project Habitat Rankings – Acreage in Evesham | 74 |
| | Recent Development Approvals | |
| Table 23: | Schools in Evesham Township | 90 |
| Table 24: | Sites listed on the National or State Registers of Historic Places | 93 |
| Table 25: | Known Contaminated Sites in Evesham Township | 103 |
| Table 26: | Dams Damaged in Evesham Township, July 2004 | 111 |

FIGURES

| Figure 1: | Original Evesham Township | 3 |
|------------|---|----|
| - | The Location of Evesham Township | |
| Figure 3: | The New Jersey Pinelands Management Area | 9 |
| Figure 4: | The Physiographic Regions of New Jersey | 15 |
| Figure 5: | Rancocas Creek Watershed | 31 |
| Figure 6: | Pennsauken Creek Watershed | 32 |
| Figure 7: | Mullica River Watershed | 35 |
| Figure 8: | Cooper River Watershed | 35 |
| | Wetlands | |
| Figure 10: | Parts of a Flood Hazard Area | 40 |
| | Aquifers of Southern New Jersey along a line from Camden to Atlantic City | |
| Figure 12: | Water Supply Critical Area Number 2 | 58 |
| Figure 13: | Phragmites | 71 |
| Figure 14: | Dragonfly Nymph and Adult | 79 |
| Figure 15: | Growth of Evesham Township Population and Housing by Year | 85 |
| Figure 16: | 2000 Evesham Township Population by Age and Gender | 86 |
| Figure 17: | Home Construction Date in Evesham Township | 86 |
| Figure 18: | Map of Marlton, 1859 | 95 |
| | | |

MAPS

| Map 1. | Evesham Township | 7 |
|---------|--------------------------------------|----|
| Map 2. | Aerial Photo (2005) | |
| Map 3. | NJDEP Generalized Land Cover (2002) | 13 |
| | Soils | |
| Map 5. | Agricultural Quality of Soils | |
| Map 6. | Watersheds | |
| Map 7. | Wetlands, Vernal Pools, Dams | |
| Map 8. | Flood Hazard Areas and Steep Slopes | 41 |
| Map 9. | Geologic Outcrops | 61 |
| Map 10. | Groundwater Recharge | |
| Map 11. | Public Water Supply Wells | 65 |
| Map 12. | Natural Vegetation | 69 |
| Map 13. | Landscape Project Priority Habitats | 70 |
| Map 14. | Approved Sewer Service Area | 91 |
| Map 15. | Historic District and Historic Sites | |
| Map 16. | Existing Open Space | |
| Map 17. | Zoning | |
| Map 18. | Known Contaminated Sites | |

Acronyms

| Acronym | Description | Acronym | Description |
|----------|---|---------|---|
| - | - | | New Jersey Department of Environmental |
| AMNET | Ambient Biomonitoring Network | NJDEP | Protection |
| | Association of New Jersey Environmental | | |
| ANJEC | Commissions | NJDOT | New Jersey Department of Transportation |
| | | | New Jarsey Dollution Discharge Elimination |
| 1.01 | | NIDDEC | New Jersey Pollution Discharge Elimination |
| AQI | Air Quality Index | NJPDES | System |
| ASMN | Ambient Stream Monitoring Network | NPL | National Priorities List |
| BMPs | Best Management Practices | NR | National Register of Historic Places |
| CAA | Clean Air Act | NRCS | Natural Resources Conservation Service |
| ~~~ . | Comprehensive Environmental Response, | 0.000 | |
| CERCLA | Compensation, and Liability Act | OPRA | Open Public Records Act |
| CLG | Certified Local Government | PCBs | polychlorinated biphenyls |
| CMP | Pinelands Comprehensive Management Plan | PCE | tetrachloroethlylene |
| CREP | Conservation Reserve Enhancement Program | PDC | Pinelands Development Credit Program |
| CRP | Conservation Reserve Program | PMI | Pinelands Macrobiotic Index |
| DVRPC | Delaware Valley Regional Planning Commission | PNR | Pinelands National Reserve |
| EIS | Environmental Impact Statement | Ppb | Parts per billion |
| EMUA | Evesham Municipal Utilities Authority | PRM | Potomac-Raritan-Magothy aquifer |
| EPA | U.S. Environmental Protection Agency | PRP | primary responsible party |
| EQIP | Environmental Quality Incentive Program | PUD | Planned Unit Developments |
| FEMA | Federal Emergency Management Agency | PWTA | Private Well Testing Act |
| | Farm Service Agency (within U.S. Department | | - |
| FSA | of Agriculture) | SHPO | State Historic Preservation Office |
| GIS | Geographic Information Systems | TCE | trichloroethylene |
| HUC | Hydrologic Unit Code | TMDL | Total Maximum Daily Load |
| пос | Hydrologic Unit Code | INDL | United Nations Educational, Scientific, and |
| | | UNITSCO | |
| LEED | Leadership in Energy and Environmental Design | UNESCO | Cultural Organization |
| MCL | Maximum Contaminant Level | USDA | U.S. Department of Agriculture |
| mgd | million gallons per day | USGS | U.S. Geological Survey |
| MOA | Memorandum of Agreement | UST | Underground Storage Tank |
| MS4 | Municipal Separate Stormwater Sewer System | VOCs | Volatile Organic Compound |
| N.J.A.C. | New Jersey Administrative Code | WMA | Watershed Management Areas |
| NAAQS | National Ambient Air Quality Standards | | |

ACKNOWLEDGEMENTS

Many thanks are due to the organizations that provided funding for this *Environmental Resource Inventory for Evesham Township*. They are:

- The Association of New Jersey Environmental Commissions (ANJEC) Smart Growth Assistance Grant Program, funded by the Geraldine R. Dodge Foundation.
- The Delaware Valley Regional Planning Commission
- The Township of Evesham


Township Council, Township of Evesham

Mayor Randy Brown Deputy Mayor Michael Schmidt Councilwoman Deborah Sarcone Councilwoman Alicia Marrone Councilman John McKenna

Evesham Township Environmental Commission

Rodger Nogaki, Alternate Steffi Pharo Arthur Stengel Stephen Sobocinski Carmen Tierno Gary Toothman, Chair Ila Vassallo John Volpa

Special appreciation goes to the staff of various Evesham Township departments, including: Tom Czierniecki, Township Manager, who sparked the project; Gloria Recigno (Township Manager's Office); Terri Bracchi (Community Development Coordinator); Carlos Martinez (Director of Community Development); Nick Italiano (Department of Seniors and Recreation); Joe Rizuto (Evesham MUA); Rocco Maellano (EMUA); Blackwell Albertson (Township Assessor); Lisa Ott (GIS and Information Systems); Bill Cromie (Department of Public Works Director); and especially Regina Kinney (Secretary to the Planning Board, Open Space Committee, and Environmental Commission). Information about Pinelands studies was contributed by Nicholas Procopio and David Kutner, who also reviewed sections of the ERI. Their review is greatly appreciated. Special thanks go to Ken Tischner and Stephen Sobocinski for reviewing the Bird list. Overall review of the ERI was conducted by the Environmental Commission and also by the members of the Open Space Committee, all of whom were very helpful.



Courtesy of John Volpa

Lake in Evesham

INTRODUCTION

The purpose of an Environmental Resource Inventory is to identify and describe the natural resources of a community. A community's natural resources – its soil, water, air, forests, fields, and waterways – are fundamental to its character. They are the foundation for its economic success and its quality of life. The protection and wise use of those resources is essential to the public health, safety, and welfare of current and future residents. The Environmental Resource Inventory provides the basis for the development of methods and steps to preserve, conserve, and utilize those resources.

Natural resources have long shaped the lives of Evesham's residents. Long before European settlement, the area's streams and fertile soils attracted Lenape Native Americans to Burlington County. European settlers also took advantage of the high-quality agricultural soils in the northern part of the township and also began damming the local streams to build grist mills and saw mills.

One of Evesham's special features is that approximately three-quarters of the township's area falls within the Pinelands, a sensitive ecological region on New Jersey's outer coastal plain. The Pinelands region is one of the last remaining large tracts of forest land on the entire East Coast, and is home to multiple endangered species. The area has sandy, acidic soils, which cover the Kirkwood-Cohansey aquifer, one of the world's largest underground aquifers.

As development increases in Burlington County, documentation of Evesham Township's natural resources has become a necessity, especially if it is to support future residents. Resources such as surface and ground water will become increasingly important to the residents of the township and neighboring communities. Evesham Township's water, wetlands, forests, and grasslands provide significant habitat for a wide variety of plants and animals. The quality of these areas is important in maintaining the health and vitality of the township. With a detailed knowledge of these resources, Evesham Township's citizens will be able to balance the pressures of growth with conservation, while maintaining and shaping their community's identity and the sense of place it provides.

Preparing an Environmental Resource Inventory requires gathering all the existing information that can be found about a township's resources, and presenting it in a form that is useful to a broad audience. The inventory reflects a particular moment in time, and it is assumed that it will be updated as new data becomes available.

Several documents and reports were utilized in preparing the *Environmental Resource Inventory for Evesham Township*. These reports and a number of reference works are listed at the end of this document.

The maps and data relating to natural resources are derived primarily from the New Jersey Department of Environmental Protection's (NJDEP's) Geographic Information System mapping. Other sources include *The Landscape Project* produced by the Endangered and Nongame Species Program of the New Jersey Division of Fish and Wildlife, reports by the US Geologic Service and New Jersey Geologic Service, and mapping data compiled and prepared by the

Delaware Valley Regional Planning Commission (DVRPC). Information from these sources that is specific to Evesham Township has been included whenever it was available. Information from other reports about specific sites has also been incorporated, along with data provided by township and county staffs. The Environmental Resource Inventory has been reviewed and corrected by members of the Environmental Commission and other township officials.

Somewhat lengthy introductions to some topics, especially surface water monitoring and groundwater, have been included in the ERI to give readers background on these complex topics. Hopefully, that background will also assist the Environmental Commission and other township officials to obtain additional data from state sources in the future and to determine the types of investigations that still need to be conducted.



Courtesy of John Volpa

A Bog in Evesham

AR. Laured Experimental Focient Acuitord Shamore Washington

Source: Evesham Township

Figure 1: Original Evesham Township

Seven townships were created from the land area occupied by the original Evesham Township

BRIEF HISTORY

Early Settlement

Before European settlers arrived in the Delaware Valley, American Indians populated the area now known as Burlington County. Recent archaeological findings show that humans have been present in the region for 8,000-10,000 years. The Lenape Indians, sometimes also referred to as the Delawares, resided in the area today called New Jersey when European settlers first arrived. Burlington County's Lenape were known as the Unami, or Turtle tribe. They farmed and fished during the warm seasons, and moved inland to headwater areas for hunting in the winter.

European Settlement

The first European settlers in the Delaware Valley were the Dutch, who founded a colony near what is today Gloucester City in Camden County. They called the Delaware River the Zuydt, or South River, to distinguish it from the Hudson River in the north. Belgian Walloons fleeing persecution built the first recorded settlement in New Jersey on Burlington Island. They opened a trading post to barter with the indigenous people. In 1638, Swedish and Finnish settlers ventured to the Delaware Valley.

English Settlement

In 1644, King Charles II of England took control of much of America's eastern seaboard, and deeded most of present-day New Jersey to his brother, the Duke of York. In 1677, the *Kent* brought English and Irish Quakers to Burlington County. They renamed the river the "Delaware" in honor of Sir Thomas West, Lord de la Warr. The London Quakers chose to settle between the Rancocas and Pennsauken Creeks, which was known as the London Tenth. Evesham Township is either named for the borough of Evesham, England (near Stratford-upon-Avon) or it may also honor Thomas Eves, one of the first settlers, who purchased 1,000 acres north of present day Greenfield Road in 1676. Other early settlers included the Hewlings, Ballinger, Evans, Wills, Inskeep, Lippincott, and Haines families according to a "Cultural Resources Survey Update" conducted by the Preservation Design Partnership in 1996.

Early Government

Evesham Township was first created in 1688, when Burlington County was divided into 8 areas, each under a constable's jurisdiction. The eastern boundary followed the South Branch of the Rancocas, the southern boundary followed the Mullica River, and the western boundary was

Cropwell Creek (see Figure 1). Evesham incorporated in 1692 as one of thirteen townships in Burlington. In 1798, the New Jersey legislature incorporated Evesham as one of New Jersey's original 104 townships. Over the next century, portions of the township broke away to form other townships, including Washington (1802), Medford (1847), and Mount Laurel Townships (1872). Shamong, Hainesport, and Lumberton townships were later divided off of Medford Township.

Agriculture, Industry, and Commerce

Early settlers in Evesham were mostly farmers. The Lenape raised corn, tobacco, vegetable crops, and fruit. English settlers also participated in farming. Most of the farms were either dairy or produce farms, whose products were often taken to Camden, where they were then moved to Philadelphia by ferry for distribution. Farms tended to be located in the northern portion of the township because the settlers often found the sandy, acidic soils of southern Evesham inappropriate for raising crops. This explains why the central portion of southern New Jersey is often referred to as the "Pine Barrens."

By the 1800s, many saw mills and grist mills had been built in Burlington County. They were powered by damming small stream tributaries to form millponds and lakes. Indeed, all of southern New Jersey lakes are man-made, although the mills that they powered are usually long gone. John Borton erected Evesham's first gristmill around 1740 at the corner of Route 73 and Braddock's Mill Road. There were also at least six other grist mills, two fulling mills, and one saw mill. In the 1830s and 1840s, marl—a mixture of green clay and shells that could be used as a fertilizer—was discovered in the area. As the extraction business boomed, the population grew and residents prospered. Local settlements were even renamed in honor of the resource—giving rise to the name Marlton, as well as the hamlet of Marlboro. Between 1846 and 1863, there was a glassworks in Kresson on the east side of present Route 73. In addition to agriculture and mills, other industries which were present in the Pinelands included lumbering, pitch/tar/turpentine production, charcoal production, bog iron manufacturing, glass manufacturing, sand and gravel mining, and tanning.

In the 1880s and 1890s, Evesham grew larger and developed more services for its residents. In 1880, a brick schoolhouse was built. In 1897, a water company laid the first water mains, and a gas works was built. The Marlton Firehouse Co. No. 1 opened in 1901. A newspaper called *The Central Record* reported the news, while a library circulated books.

Transportation

The earliest roads in Evesham were trails used by native peoples, which tended to follow the higher ground between streams or sometimes ran along stream banks. European settlers moved in and expanded these



Source: www.waymarking.com Marlton Fire Company #1

roads, which initially led between households and mills, rather than between towns. Much of the early transportation took place on the water. For example, between the 1820s and the early 20th century, steamboats traveled up the Rancocas Creek to Lumberton on the South Branch and Mount Holly on the North Branch. The boats were not only used to bring materials for manufacturing but also to transport passengers.

In the late 1880s, railroads began to replace the waterways as the primary means of transport. By 1881, an extension had been built to connect the Camden and Atlantic Railroad to the Amboy Division of the Pennsylvania Rail Road at Medford. The extension was known as the Philadelphia Marlton and Medford Railroad, which connected Haddonfield to Medford through the northern section of Evesham. There were three regularly scheduled stops in Evesham (Cropwell, Marlton, and Elmwood Road), as well as several flag stops. There were generally four weekday round trips, and two round trips on Sundays. The trains usually had cars for both passengers and freight. Common cargo included milk cans, marl, U.S. mail, feed, coal, and building materials. By the 1920s, competition from the automobile made train travel less profitable. In 1923, the railroad reduced the number of trips it offered. The last passenger train operated on September 24, 1927. Today Route 70 is located where the railroad tracks once were.

Route 70 is a major east-west route connecting Philadelphia and the coastal resort towns of the Central Jersey shore. Route 73, which connects Northeast Philadelphia with the Atlantic City Expressway, intersects with Route 70 at the Marlton Circle in Evesham. Although the Marlton Circle is in the northwest section of Evesham, it serves as a functional center of the township. It lies just west of the Olde Marlton historic district. Routes 70 and 73 provide easy access to Interstate



Source: Evesham Township

Marlton Station, built in 1881

295 and the New Jersey Turnpike. The developed areas of the township are within a 20-30 minute drive of Camden and Center City Philadelphia, via Route 70. Route 73 connects Evesham residents to other business centers in New Jersey.

Recent Housing and Development

Most of Evesham's growth has occurred in the 20th century. Evesham was ranked as one of the 50 best places to live in the Philadelphia metropolitan area according to the October 2006 issue of *Philadelphia* magazine. Nearly 94% of Evesham's housing units in existence in 2000 were built after 1960. Major subdivisions include: Brush Hollow, Briarwood, Kings Grant, Compass Point, The Sanctuary, Stone Mountain, Willow Ridge, Rainwood, Woodstream, The Maples,

Marlton Lakes, and Stow Acres. Age-restricted housing – for childless households with at least one member over the age of 55 – is also becoming popular in New Jersey, and Evesham is no exception. The 2006 Master Plan identified a total of 1,689 units of age-restricted housing, 985 of which were completed or under construction, 83 of which were approved but not started, and 621 of which were proposed but not approved.

The Pinelands

Suburban sprawl is a major issue in the Delaware Valley. Since 1970, the population of the Philadelphia metropolitan region has remained stable (less than 3% increase), but the amount of developed land has expanded by nearly half (43.5%). By 1972, people recognized the need for land-use management and groundwater protection, especially in the Pinelands region. The Pinelands Comprehensive Management Plan (CMP), which was adopted in 1980, controls the growth in the central part of southern New Jersey. The CMP is different from other land-use regulation and planning programs because it uses an ecosystem approach to protect natural resources. Pinelands protection arose, in part, because of proposals for transporting the groundwater beneath the Pinelands to other regions for water supply. Indeed, it was a similar plan in the 1800s – to utilize the groundwater as a water source for Philadelphia – that led Joseph Wharton to acquire the extensive lands now named for him (the Wharton State Forest).

The National Pinelands Reserve includes all of the land in Evesham south of Route 70. The New Jersey Pinelands Area is slightly smaller than the Pinelands National Reserve. The boundary passes along Route 70 and then south through Evesham along Braddock Mill Road, Tomlinson Mill Road, Elmwood Road, and Marlton Pike. Development south or east of these roads must be consistent with the Pinelands Comprehensive Management Plan (CMP). The densely populated areas of southern Evesham, such as the Marlton Lakes section, and the Bartons Run and Kings Grant Planned Unit Developments (PUDs), were approved before the CMP went into effect.

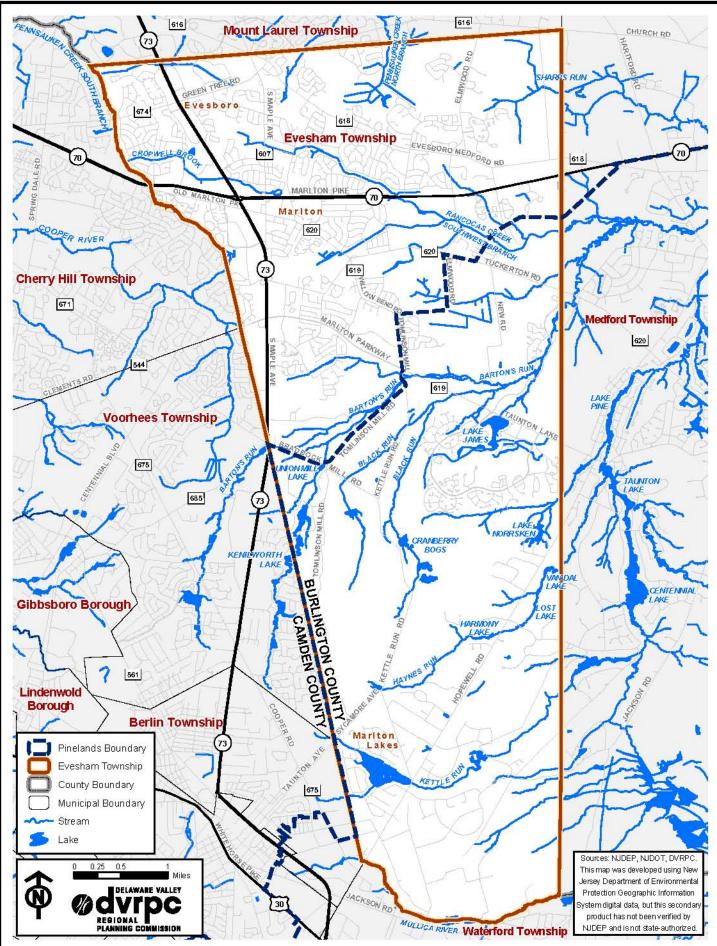


Courtesy of John Volpa

Pitch Pines

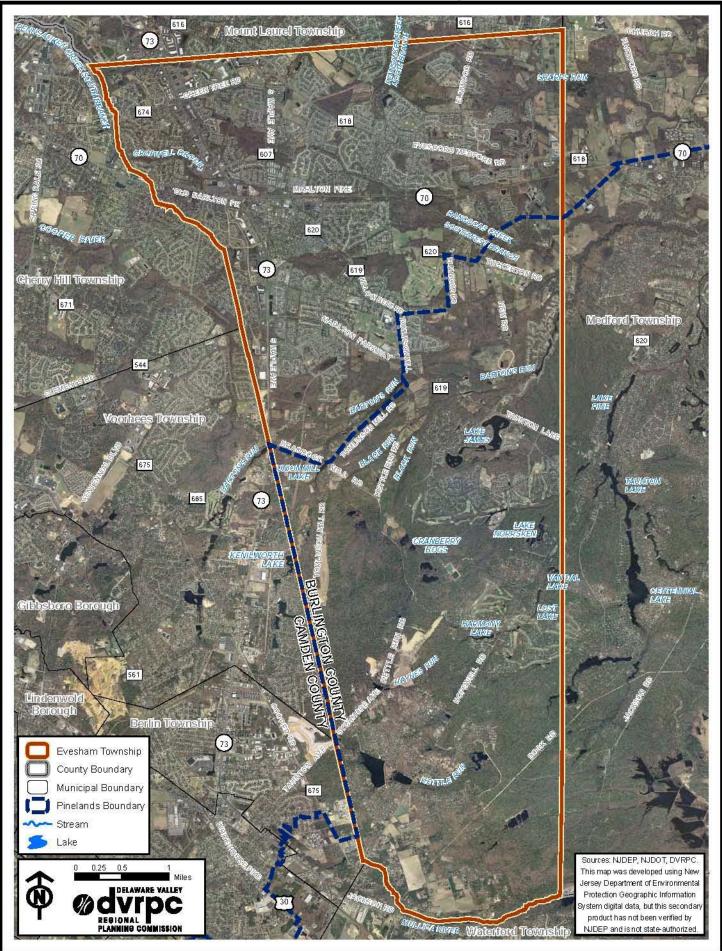
Evesham Township

Map 1: Evesham Township



Evesham Township

Map 2: Aerial Photo (2007)

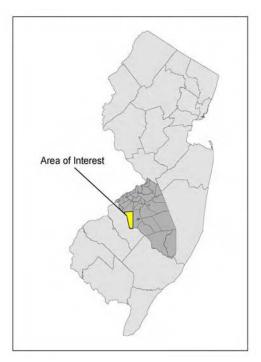


EVESHAM TOWNSHIP: LOCATION, SIZE, & LAND USE

Evesham is located in Burlington County, New Jersey, adjacent to the Burlington-Camden county line (see Figure 2). It is surrounded by six municipalities: Mount Laurel to the north, Medford to the east, Waterford in Camden County to the south, and Berlin, Voorhees, and Cherry Hill townships in Camden County to the west (See **Map 1: Evesham Township**).

Evesham Township occupies approximately 18,930 acres, or 29.5 square miles, on the coastal plain of New Jersey, and had a population of 42,275 in 2000.

The portion of Evesham Township north of Taunton Lake Road and Marlton Parkway is densely populated (See **Map 2: Aerial Photo**). The New Jersey Turnpike and Route 73 allow Evesham residents easy access to metropolitan Philadelphia. The middle portion of Evesham is traversed by several streams flowing from the higher elevation in the southwestern part of the township to the lower elevations in the north and east. Much of the middle of the township is covered by wetlands. The southern portion of Evesham is located within the Pinelands Management Area and is dominated by wooded areas.





THE PINELANDS



Source: DVRPC

Figure 3: The New Jersey Pinelands Management Area The Pinelands Commission describes the Pinelands as "a patchwork of pine oak forests, tea-colored streams and rivers, spacious farms, crossroad hamlets, and small towns stretched across southern New Jersey." The area, which is located on the Outer Coastal Plain, is generally flat, with soils that tend to be extremely sandy and acidic. It is one of the largest remaining tracts of wilderness on the eastern seaboard of the United States.

Congress created the Pinelands National Reserve under the 1978 National Parks and Recreation Act. It was the first National Reserve in the United States. In 1979, New Jersey created the Pinelands Commission, whose purpose is to preserve, protect, and enhance the natural and cultural resources of the Pinelands National Reserve (PNR). The PNR includes 1.1 million acres and covers 22% of New Jersey's land area, including all or part of over fifty municipalities in seven counties. UNESCO designated the area a U.S. Biosphere Reserve in 1983, and in 1988 it became an International Biosphere Reserve. The majority of the area is privately-owned, and one third is publicly owned. In general, the term "Pine Barrens" refers to the ecosystem, and the term "Pinelands" refers to the areas of the Pine Barrens that are regulated by federal and state legislation. Approximately three quarters of Evesham is within the Pinelands Management Area (see Figure 3). The Pinelands Commission engages in land use planning and serves as the regulatory agency that implements the Pinelands' Comprehensive Management Plan. The Plan includes nine land-use management areas, as outlined in Table 1 below.

| bie 1. Type and bize of 1 inclands management in | | | |
|--|---------------|--|--|
| Pinelands Management Area | Size in Acres | | |
| Preservation Area District | 288,300 | | |
| Forest Area | 245,500 | | |
| Rural Development Area | 112,500 | | |
| Regional Growth Area | 77,200 | | |
| Agricultural Production Area | 68,500 | | |
| Military and Federal Installation Area | 46,000 | | |
| Special Agricultural Production Area | 40,300 | | |
| Pinelands Villages | 24,200 | | |
| Pinelands Towns | 21,500 | | |

Table 1: Type and Size of Pinelands Management Areas

Source: NJDEP, Bureau of Geographic Information Systems

In order to guide growth in the Pinelands into areas where infrastructure is available and away from preservation and agricultural areas, the Pinelands Commission developed the Pinelands Development Credit (PDC) Program. Agricultural and preservation lands are designated as "sending areas," while regional growth areas and other areas where development is permitted are designated "receiving areas." Each credit is worth the right to build an additional four houses in a regional growth area. Payment for the additional density—the credit—is used to compensate the owner in a sending area. For example, if the zoning in one part of a development area normally allows a base density of 20 homes on a 10 acre tract, a developer could buy 2 PDCs (worth a total of 8 houses) and instead build 28 units on the property. The credits can be bought and sold either privately or through the Pinelands Development Credit Bank.

Table 2: Evesham General Land Use/Land Cover (2002) shows Evesham's land use/land cover grouped into general categories. *Table 3: Evesham Township Detailed Land Use/Land Cover (2002)* breaks down the data into more detailed land cover categories based on 2002 data from the New Jersey Department of Environmental Protection, which is the most recent land use data available that includes categories of vegetative cover. See Map 3: NJDEP Generalized Land Cover (2002).

| General Land Use/ Land Cover Class | Acres | Percent |
|---------------------------------------|-----------|---------|
| AGRICULTURE | 847.26 | 4.48 |
| BARREN LAND | 298.18 | 1.58 |
| FOREST | 4,333.04 | 22.89 |
| URBAN | 7,409.86 | 39.14 |
| WATER | 291.06 | 1.54 |
| WETLANDS | 5,751.53 | 30.38 |
| TOTAL | 18,930.94 | 100.00 |

Table 2: Evesham General Land Use/Land Cover Classes (2002)

Source: NJDEP, Bureau of Geographic Information Systems

| Land Use Categories | Acres | Percent of Total Land Area |
|--|----------|----------------------------------|
| AGRICULTURAL WETLANDS (MODIFIED) | 497.97 | 2.63% |
| AIRPORT FACILITIES | 5.41 | 0.03% |
| ALTERED LANDS | 55.60 | 0.29% |
| ARTIFICIAL LAKES | 291.05 | 1.54% |
| ATHLETIC FIELDS (SCHOOLS) | 101.34 | 0.54% |
| ATLANTIC WHITE CEDAR WETLANDS | 26.10 | 0.14% |
| CEMETERY | 6.02 | 0.03% |
| COMMERCIAL/SERVICES | 791.68 | 4.18% |
| CONIFEROUS BRUSH/SHRUBLAND | 30.89 | 0.16% |
| CONIFEROUS FOREST (10-50% CROWN CLOSURE) | 124.00 | 0.66% |
| CONIFEROUS FOREST (>50% CROWN CLOSURE) | 1,923.88 | 10.16% |
| CONIFEROUS SCRUB/SHRUB WETLANDS | 17.91 | 0.09% |
| CONIFEROUS WOODED WETLANDS | 1,031.88 | 5.45% |
| CROPLAND AND PASTURELAND | 700.15 | 3.70% |
| DECIDUOUS BRUSH/SHRUBLAND | 135.70 | 0.72% |
| DECIDUOUS FOREST (10-50% CROWN CLOSURE) | 130.64 | 0.69% |
| DECIDUOUS FOREST (>50% CROWN CLOSURE) | 561.69 | 2.97% |
| DECIDUOUS SCRUB/SHRUB WETLANDS | 162.25 | 0.86% |
| DECIDUOUS WOODED WETLANDS | 3,073.28 | 16.23% |
| DISTURBED WETLANDS (MODIFIED) | 31.75 | 0.17% |
| FORMER AGRICULTURAL WETLAND (BECOMING | | |
| SHRUBBY, NOT BUILT-UP) | 80.85 | 0.43% |
| HERBACEOUS WETLANDS | 70.83 | 0.37% |
| INDUSTRIAL | 57.77 | 0.31% |
| INDUSTRIAL/COMMERCIAL COMPLEXES | 15.31 | 0.08% |
| MAJOR ROADWAY | 106.80 | 0.56% |
| MANAGED WETLAND IN BUILT-UP MAINTAINED REC | | |
| AREA | 27.56 | 0.15% |
| MANAGED WETLAND IN MAINTAINED LAWN GREENSPACE | 74.48 | 0.39% |
| MIXED DECIDUOUS/CONIFEROUS BRUSH/SHRUBLAND | 93.77 | 0.50% |

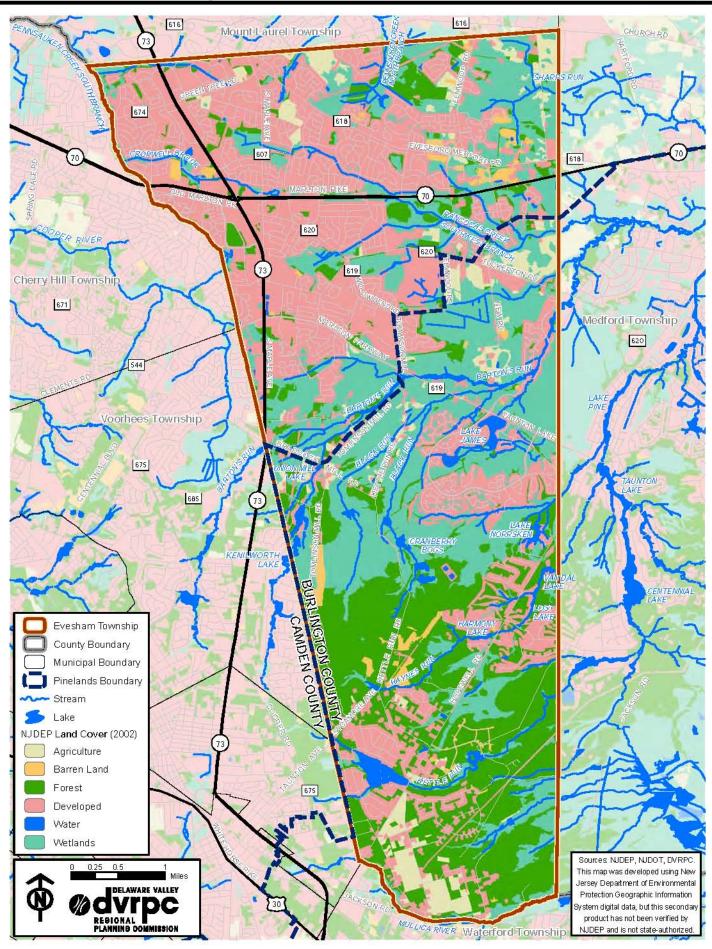
 Table 3: Evesham Township Detailed Land Use/Land Cover (2002)

| Land Use Categories | Acres | Percent of Total Land Area |
|--|----------|----------------------------------|
| MIXED FOREST (>50% CONIFEROUS WITH 10-50% | | |
| CROWN CLOSURE) | 20.76 | 0.11% |
| MIXED FOREST (>50% CONIFEROUS WITH >50% CROWN CLOSURE) | 799.99 | 4.23% |
| MIXED FOREST (>50% DECIDUOUS WITH 10-50% CROWN | | 0.1.40/ |
| CLOSURE) | 26.84 | 0.14% |
| MIXED FOREST (>50% DECIDUOUS WITH >50% CROWN CLOSURE) | 288.96 | 1.53% |
| MIXED SCRUB/SHRUB WETLANDS (CONIFEROUS DOM.) | 22.08 | 0.12% |
| MIXED SCRUB/SHRUB WETLANDS (DECIDUOUS DOM.) | 30.24 | 0.16% |
| MIXED WOODED WETLANDS (CONIFEROUS DOM.) | 327.06 | 1.73% |
| MIXED WOODED WETLANDS (DECIDUOUS DOM.) | 260.76 | 1.38% |
| OLD FIELD (< 25% BRUSH COVERED) | 190.68 | 1.01% |
| ORCHARDS/VINEYARDS/NURSERIES/HORTICULTURAL | | |
| AREAS | 50.74 | 0.27% |
| OTHER AGRICULTURE | 96.37 | 0.51% |
| OTHER URBAN OR BUILT-UP LAND | 552.89 | 2.92% |
| PLANTATION | 5.24 | 0.03% |
| RECREATIONAL LAND | 526.14 | 2.78% |
| RESIDENTIAL, HIGH DENSITY OR MULTIPLE DWELLING | 780.58 | 4.12% |
| RESIDENTIAL, RURAL, SINGLE UNIT | 715.78 | 3.78% |
| RESIDENTIAL, SINGLE UNIT, LOW DENSITY | 762.16 | 4.03% |
| RESIDENTIAL, SINGLE UNIT, MEDIUM DENSITY | 2,668.71 | 14.10% |
| STORMWATER BASIN | 79.81 | 0.42% |
| STREAMS AND CANALS | 0.01 | 0.00% |
| TRANSITIONAL AREAS | 201.70 | 1.07% |
| TRANSPORTATION/COMMUNICATION/UTILITIES | 160.69 | 0.85% |
| UNDIFFERENTIATED BARREN LANDS | 40.88 | 0.22% |
| UPLAND RIGHTS-OF-WAY DEVELOPED | 9.25 | 0.05% |
| UPLAND RIGHTS-OF-WAY UNDEVELOPED | 69.51 | 0.37% |
| WETLAND RIGHTS-OF-WAY | 16.53 | 0.09% |
| TOTAL Source: NIDEP Burgau of Geographic Information System | 18930.94 | 100.00% |

Source: NJDEP, Bureau of Geographic Information System

Evesham Township

Map 3: NJDEP Generalized Land Cover (2002)





NATURAL RESOURCES

IGHI AN

PIEDMON PLATEAU

PLAIN

COASTAL

Source: NJ Audubon's Bridges to the Natural

Figure 4: The Physiographic

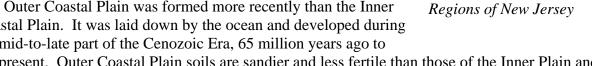
World

PHYSIOGRAPHY

Physiography is the study of a location in relation to its underlying geology. New Jersey is characterized by four physiographic provinces (see Figure 4). The rocky terrain of the Appalachian Province is at one extreme and the sands of the coast are at the other. Evesham is located in the Coastal Plain, the southernmost of these four provinces in New Jersey.

The Atlantic Coastal Plain landscape extends from Massachusetts to Texas and is divided into Inner and Outer sections. In New Jersey, the Inner Coastal Plain is made up of interbedded sand and clay. Deposits originating in the breakdown of Appalachian and Catskill sedimentary, metamorphic, and igneous rocks are interbedded with layers formed by oceanic (marine) deposition, which occurred as the ocean shoreline advanced and receded over geologic time. The Inner Plain layers date from the Cretaceous Period, 135 to 65 million years ago. Generally, soils of the Inner Coastal Plain are quite fertile.

The Outer Coastal Plain was formed more recently than the Inner Coastal Plain. It was laid down by the ocean and developed during the mid-to-late part of the Cenozoic Era, 65 million years ago to



the present. Outer Coastal Plain soils are sandier and less fertile than those of the Inner Plain and do not hold water as well.

In the general vicinity of the dividing line between the two segments of the Coastal Plain is a belt of low hills, which runs northeast and southwest through the southern half of New Jersey. These hills are the youngest of the Cretaceous formations and are largely made up of sand and marl formations. The hills taper to fairly low elevations in Burlington County but are visible in the Mount Holly and Mount Laurel areas and continue down to Mullica Hill in Gloucester County. The Inner Coastal Plain lies to the west of this band of hilly formations and the Outer Coastal Plain lies to the east. Evesham straddles the divide of the Inner and Outer coastal plains.

TOPOGRAPHY AND SURFACE LANDSCAPES

Evesham is generally flat with slopes of less than 10%. Eastern Evesham is the area with the lowest elevation in the township; the lowest point is on the border with Medford Township between Tuckerton Road and Marlton Pike and is approximately 50 feet in elevation. Elevation increases towards the west side of Evesham. The highest point in Evesham is approximately 215 feet in elevation and is located south of Kenilworth Lake along the Camden-Burlington county line.

SOILS

Soil is the foundation for all land uses. A region's soil defines what vegetation is possible, influencing agricultural uses. It also determines how land can be developed for other purposes. Soil is also a natural resource that cannot be replenished on the human time scale.

Evesham Township soils consist of 30 series types and 71 variations within those series as identified by the U.S. Department of Agriculture's Natural Resources Conservation Service (NRCS). These are listed in *Table 4* and shown on **Map 5: Soils**.

| Soil | Table 4: Evesnam Township S | | Percent of | Designa- | Hydric |
|--------|--|----------|------------|----------|--------|
| Code | Soil Description | Acres | all Acres | tion* | Soil** |
| AdmA | Adelphia fine sandy loam, 0 to 2% slopes | 129.54 | 0.68% | P-1 | Yes |
| AdmB | Adelphia fine sandy loam, 2 to 5% slopes | 56.98 | 0.30% | P-1 | |
| AdmkB | Adelphia fine sandy loam, clayey substratum, 2 to 5% slopes | 90.62 | 0.48% | P-1 | |
| AdmmA | Adelphia high glauconite variant fine sandy loam, 0 to 2% slopes | 498.37 | 2.64% | P-1 | Yes |
| AdmmB | Adelphia high glauconite variant fine sandy loam, 2 to 5% slopes | 41.71 | 0.22% | P-1 | |
| AtsA | Atsion fine sand, 0 to 2% slopes | 1,520.85 | 8.04% | U-1 | Yes |
| AttA | Atsion sand, 0 to 2% slopes | 503.43 | 2.66% | U-1 | Yes |
| AttxAr | Atsion-Berryland sands, 0 to 2% slopes, rarely flooded | 12.34 | 0.07% | NA | Yes |
| BerAr | Berryland fine sand, 0 to 2% slopes, occasionally flooded | 69.29 | 0.37% | U-1 | Yes |
| BetAs | Berryland sand, 0 to 2% slopes, rarely flooded | 17.22 | 0.09% | U-1 | Yes |
| BugA | Buddtown fine sandy loam, 0 to 2% slopes | 231.37 | 1.22% | P-1 | Yes |
| BugB | Buddtown fine sandy loam, 2 to 5% slopes | 278.06 | 1.47% | P-1 | Yes |
| BuhA | Buddtown loamy fine sand, 0 to 2% slopes | 69.28 | 0.37% | P-1 | Yes |
| BuhB | Buddtown loamy fine sand, 2 to 5% slopes | 20.89 | 0.11% | P-1 | Yes |
| BukA | Buddtown-Deptford complex, 0 to 2% slopes | 86.62 | 0.46% | P-1 | Yes |
| BumA | Buddtown-Deptford loamy fine sands, 0 to 2% slopes | 59.44 | 0.31% | P-1 | Yes |
| CoeAs | Colemantown loam, 0 to 2% slopes, occasionally flooded | 730.40 | 3.86% | NA | Yes |
| ComA | Collington fine sandy loam, 0 to 2% slopes | 3.67 | 0.02% | P-1 | |
| ComB | Collington fine sandy loam, 2 to 5% slopes | 410.10 | 2.17% | P-1 | |
| DocB | Downer loamy sand, 0 to 5% slopes | 227.79 | 1.20% | S-1 | Yes |
| EveB | Evesboro sand, 0 to 5% slopes | 1,475.72 | 7.80% | NA | Yes |
| EveC | Evesboro sand, 10 to 30% slopes | 25.13 | 0.13% | NA | |
| EveE | Evesboro sand, 5 to 10% slopes | 12.12 | 0.06% | NA | |
| EvehB | Evesboro sand, loamy substratum, 0 to 5% slopes | 5.06 | 0.03% | NA | |
| FmgAt | Fluvaquents, loamy, 0 to 3% slopes, frequently flooded | 200.88 | 1.06% | U-1 | Yes |
| FmhAt | Fluvaquents, sandy, 0 to 3% slopes, frequently flooded | 400.24 | 2.12% | NA | Yes |
| FrfB | Freehold fine sandy loam, 2 to 5% slopes | 262.40 | 1.39% | P-1 | Yes |
| FrfC | Freehold fine sandy loam, 5 to 10% slopes | 22.73 | 0.12% | S-1 | |
| FrkC3 | Freehold loamy sand, 0 to 5% slopes | 225.61 | 1.19% | NA | |
| FrmB | Freehold loamy sand, 5 to 10% slopes | 13.63 | 0.07% | P-1 | |
| FrmC | Freehold sandy loam, 5 to 10% slopes, severely eroded | 90.55 | 0.48% | S-1 | |
| GahB | Galloway fine sand, 0 to 5% slopes | 217.51 | 1.15% | S-1 | Yes |
| GakB | Galloway sand, 0 to 5% slopes | 0.55 | 0.00% | S-1 | Yes |
| HodA | Holmdel fine sandy loam, 2 to 5% slopes | 5.05 | 0.03% | P-1 | Yes |
| HodB | Holmdel loamy sand, 0 to 5% slopes | 579.85 | 3.07% | P-1 | |

Table 4: Evesham Township Soils

| Soil Code | | Soil Description | Acres | Percent of all Acres | Designa- tion* | Hydric Soil** |
|--------------|---------------|---|-----------|-------------------------|-------------------|------------------|
| HofB | Holmdel-Ur | ban land complex, 0 to 5% slopes | 210.93 | 1.12% | NA | |
| JdrA | Jade Run fir | he sandy loam, 0 to 2% slopes | 334.85 | 1.77% | S-1 | Yes |
| KeaA | Keansburg f | ine sandy loam, 0 to 2% slopes | 160.63 | 0.85% | L-1 | Yes |
| KrbA | Kresson fine | e sandy loam, 0 to 2% slopes | 615.01 | 3.25% | S-1 | Yes |
| KreA | Kresson loa | m, 0 to 2% slopes | 149.46 | 0.79% | S-1 | Yes |
| KrhA | Kresson loa | my sand, 0 to 5% slopes | 27.31 | 0.14% | S-1 | Yes |
| LakB | Lakehurst fi | ne sand, 0 to 5% slopes | 1,565.00 | 8.28% | NA | Yes |
| LakhB | Lakehurst sa | and, 0 to 5% slopes | 1,424.07 | 7.53% | NA | Yes |
| LamB | Lakehurst sa | and, loamy substratum, 0 to 5% slopes | 2.75 | 0.01% | NA | Yes |
| LanB | Lakehurst-L | akewood sands, 0 to 5% slopes | 6.64 | 0.04% | NA | |
| LasB | Lakewood f | ine sand, 0 to 5% slopes | 506.05 | 2.68% | NA | Yes |
| LasC | Lakewood f | ine sand, 5 to 10% slopes | 108.78 | 0.58% | NA | |
| LasD | Lakewood s | and, 0 to 5% slopes | 1,383.93 | 7.32% | NA | |
| LatB | Lakewood s | and, 10 to 15% slopes | 13.68 | 0.07% | NA | |
| LatC | Lakewood s | and, 5 to 10% slopes | 92.48 | 0.49% | NA | |
| MakAt | | n muck, 0 to 2% slopes, frequently flooded | 54.72 | 0.29% | U-1 | Yes |
| MapA | Marlton fine | e sandy loam, 0 to 2% slopes | 222.18 | 1.17% | P-1 | |
| MapB | | e sandy loam, 2 to 5% slopes | 703.13 | 3.72% | P-1 | |
| MapC | Marlton fine | sandy loam, 5 to 10% slopes | 11.83 | 0.06% | S-1 | |
| MunA | | sandy loam, 0 to 2% slopes | 381.23 | 2.02% | S-1 | Yes |
| PefB | | and, 0 to 5% slopes | 496.30 | 2.62% | S-1 | |
| PeftB | | and, thick surface, 0 to 5% slopes | 52.49 | 0.28% | S-1 | |
| PhbC | | ny sand, 5 to 10% slopes | 9.16 | 0.05% | NA | |
| PHG | Pits, clay | | 65.98 | 0.35% | NA | |
| PHM | Pits, sand ar | d gravel | 9.82 | 0.05% | NA | |
| SapB | | rban land complex, 0 to 5% slopes | 61.01 | 0.32% | NA | |
| ShsA | | fine sandy loam, 0 to 2% slopes | 320.37 | 1.69% | S-1 | Yes |
| ThfB | | 0 to 5% slopes | 29.65 | 0.16% | S-1 | |
| ThftB | | thick surface, 0 to 5% slopes | 26.72 | 0.14% | S-1 | |
| UdrB | | refuse substratum, 0 to 8% slopes | 17.33 | 0.09% | NA | |
| URCLAB | | clayey substratum, 0 to 8% slopes | 8.75 | 0.05% | NA | |
| URSAAB | | sandy, 0 to 8% slopes | 368.30 | 1.95% | NA | |
| WATER | Water | | 176.21 | 0.93% | NA | |
| WedB | | fine sandy loam, 2 to 5% slopes | 608.63 | 3.22% | P-1 | |
| WeeB | 1 | loamy fine sand, 2 to 5% slopes | 47.75 | 0.25% | P-1 | Yes |
| | ,, estpliala | Total | 18,910.86 | 100.00% | | 100 |
| | | *Explanation of Designation | | | | · |
| | -1 | Prime Fa | | | | |
| | -1 | Statewide In Unique Fa | | | | |
| | -1 | Soil of Local | | | | |
| | VR | Soils not classified for farmland use: wet | _ | slones made la | and etc | |
| | | ils are not considered to be Prime Farmland (P-1) becau | | - | | |

(P-1) and Hydric soils. This indicates that the soil meets the Prime Farmland (P-1) standards but is also a very wet soil. Thus, the only way that this soil can perform at its full potential is if the site is drained, reducing the effect of its hydric characteristics. Source: USDA-Natural Resources Conservation Service

Soil Quality Classification

State and national agricultural agencies classify farmland soils into several categories. Evesham contains Prime Farmland soils, Soils of Statewide Importance, Soils of Unique Importance, and Soils of Local Importance. About 52.84% of Evesham's land is rich, arable, and valuable soil. Each category of farmland is explained on the following pages. See *Table 5* below for the acreage in each category and **Map 4**: **Agricultural Quality of Soils**.

| Designation | Туре | Acres | Percent |
|-------------|---|-----------|---------|
| P-1 | Prime Farmland | 4,461.98 | 23.59% |
| S-1 | Statewide Importance | 3,004.36 | 15.89% |
| U-1 | Unique Farmland | 2,366.40 | 12.51% |
| L-1 | Soil of Local Importance | 160.63 | 0.85% |
| NA | Water; Soils not classified for farmland use: wet soils, pits, steep slopes, made land, etc. | 8,917.50 | 47.16% |
| Totals | | 18,910.86 | 100.00% |

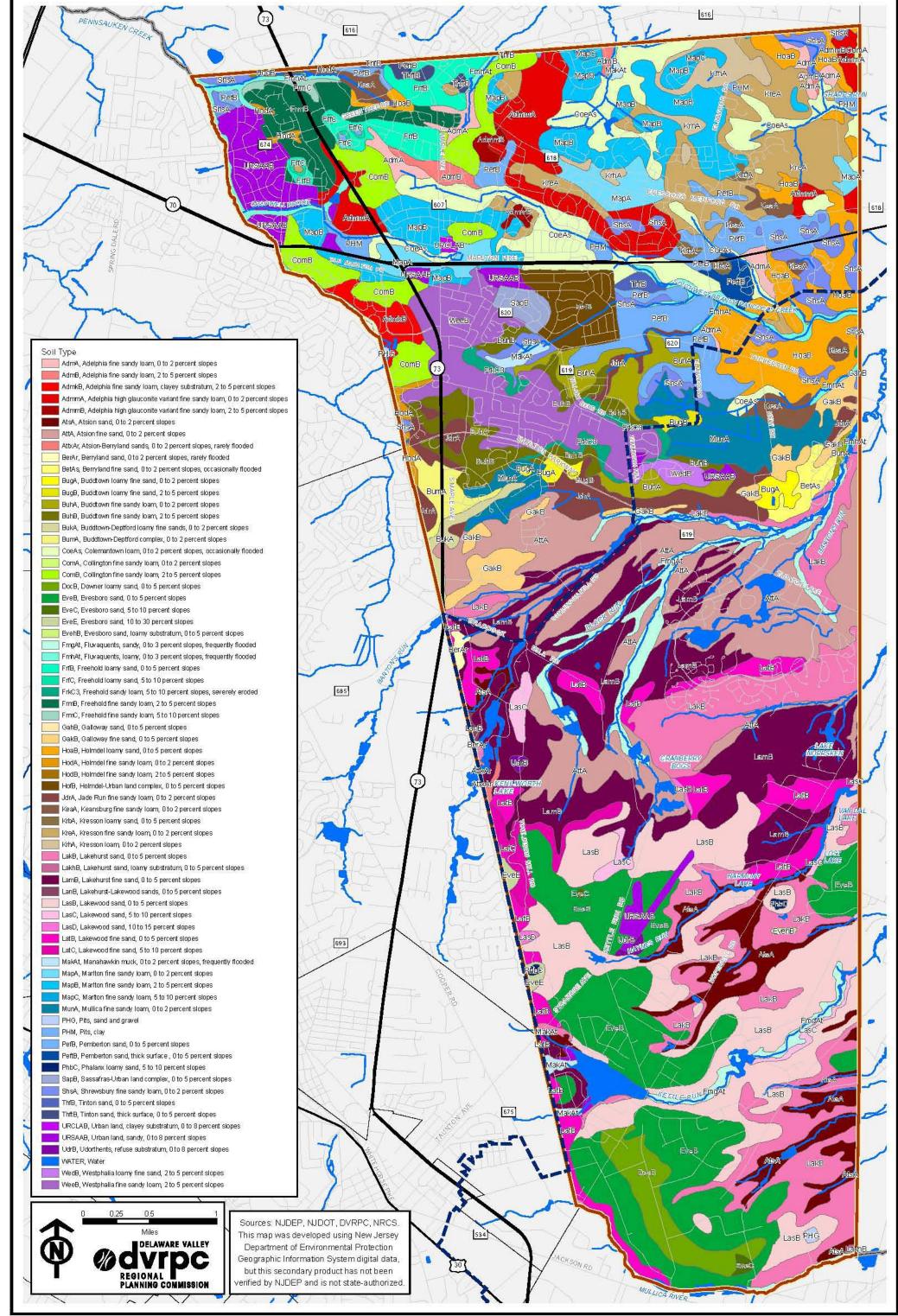
Table 5: Agricultural Values for Evesham Soils

Source: NJ Important Farmlands Inventory, NJ Natural Resources Conservation Service

Prime Farmland Soils

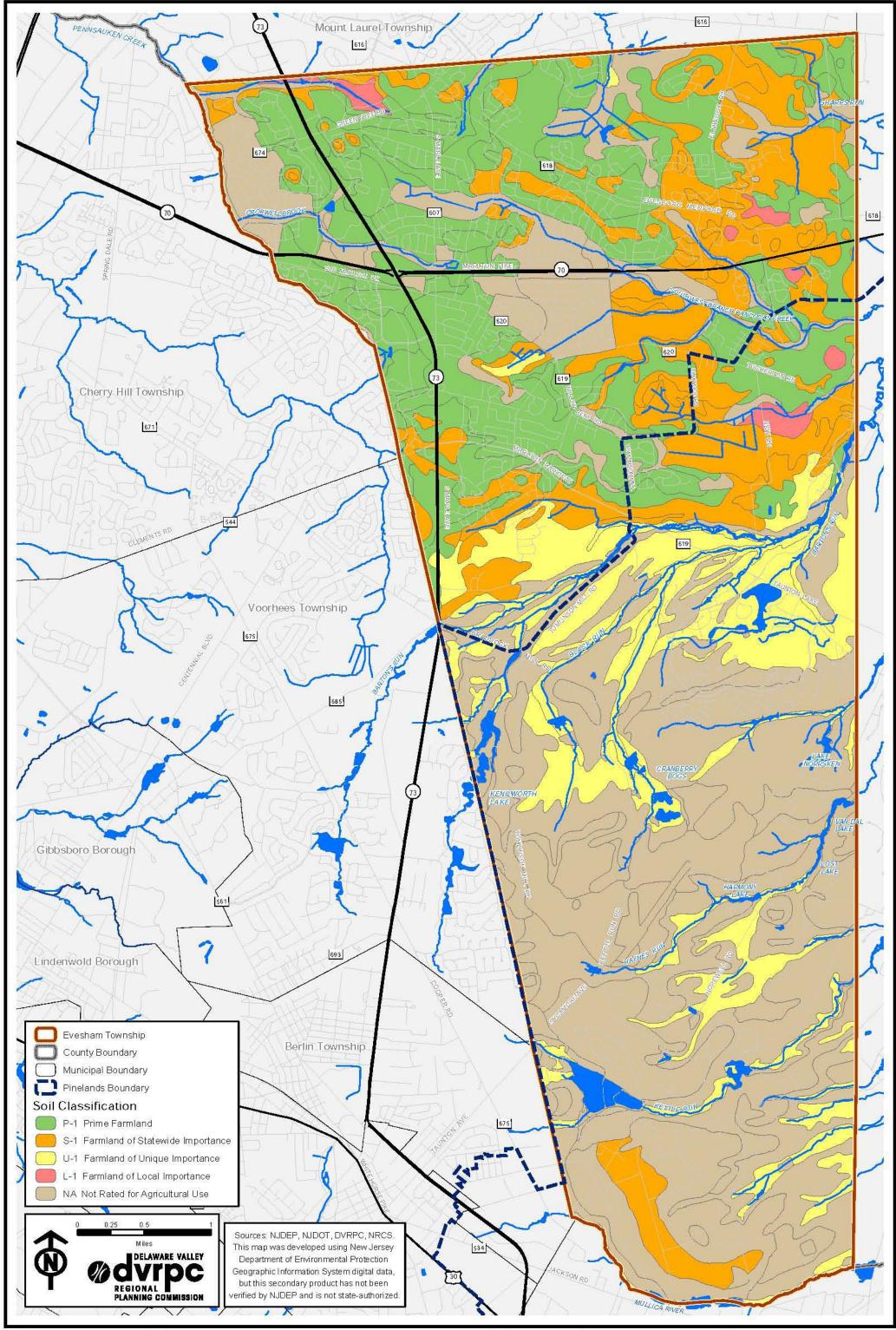
About 23.59% (4,461.98 acres) of Evesham's soils are considered Prime Farmland (P-1) soils. Prime Farmlands are lands that have the best combination of physical and chemical characteristics for producing food, feed, forage, fiber, and oilseed crops. They can sustain high yields of crops when managed with correct farming methods. Prime Farmlands are not excessively erodible or saturated with water for long periods of time, and do not flood frequently.

The NRCS outlines specific criteria for Prime Farmland classification. For example, according to Prime and Unique Farmlands federal regulation, soil horizons (layers) within a depth of 40 inches (or within the root zone if the root zone is less than 40 inches) must have a pH between 4.5 and 8.4 (mildly acidic to mildly basic). The soils must have an average temperature above 32 degrees Fahrenheit at a depth of 20 inches. The USDA outlines additional Prime Farmland requirements for mean summer soil-temperature, erodibility factor, water table depth, permeability rate, and more. When identifying qualifying prime soil mapping units within a state, state conservationists are allowed to deviate from the permeability standard or to adopt more stringent criteria for the other requirements.



Evesham Township

Map 4: Soils



Evesham Township

Map 5: Agricultural Quality of Soils

Land classified as Prime Farmland does not have to be farmed but does have to be available for such use. Thus, water or urban or built-up land does not qualify as Prime Farmland.

Soils of Statewide Importance

About 15.89% (3,004.36 acres) of Evesham's soils are classified as Soils of Statewide Importance (S-1). These soils are close in quality to Prime Farmland and can sustain high yields of crops when correctly managed under favorable conditions. Under such conditions, these yields may be as high as Prime Farmland yields.

Criteria for establishing Soils of Statewide Importance are determined by state agencies. In New Jersey, soils with a land capacity class of II or III that do not meet prime farmland criteria are rated as Soils of Statewide Importance. Soils in these capacity classes have moderate to severe limitations that reduce the choice of plants or require special conservation practices.

Unique Farmland Soils

Approximately 12.5%% (2,366.40 acres) of Evesham's soils are ranked as Unique Farmland (U-1) soils. Certain soil qualities, locations, growing seasons, and moisture supplies allow Unique Farmland to support specialized crops when properly managed. The USDA outlines specific Unique Farmland criteria that support a particular food or fiber crop, including temperature, humidity, air drainage, elevation, aspect, or proximity to market. In order for lands to be classified as Unique Farmland, the land must also be used for a specific high-value food or fiber and have an adequate moisture supply for that crop. In the Evesham area, these crops are mostly cranberries and blueberries.

Land Not Appropriate for Farming

Nearly half of the soils that are present in Evesham have not been rated for agricultural use by the Natural Resource Conservation Service (NRCS) and are labeled "NA." These soils and land masses are not appropriate for agricultural use, and may be best suited for other uses or they may not yet have been assessed for quality by NRCS. NRCS created all the Soil Quality Classifications in 1990 but in 2005 the agency created several new subtypes of soils, which are not yet rated. Soils that are not rated for agricultural use are not necessarily limited. Each soil's land capability class and subclass describe how the soil is limited with respect to different uses, and why the soil is limited.

Hydric Soils

More than 66.8%% of Evesham's land area consists of hydric soils. Hydric soils, as defined by the NRCS, are soils that formed under conditions of saturation, flooding, or ponding long enough during the growing season to develop anaerobic (oxygen-free) conditions in their subsurface. They support the development of hydrophytic (water loving) vegetation only. Hydric soils have unique soil properties, and they are an important element to wetland areas. If a soil is classified as "hydric," land use may be restricted due to the relationship of hydric soils to the definition of wetlands and to laws regarding wetland preservation. Soils that have limitations, such as high water table or flooding, can qualify as prime and statewide when the limitations are overcome by measures such as drainage or flood control. In other words, hydric soils can be productive for agriculture when drained by measures such as field tiles or field drains.

Soil Series

Several soil series appear more frequently in Evesham than others, and are briefly described as follows according to the Burlington County Soil Survey and NRCS soil database.

Lakehurst Series

The most abundant soil series in Evesham is the Lakehurst Series. Nearly 16% of Evesham is made up of Lakehurst soils, which are usually found on broad flats bordering streams and depressions throughout the Coastal plain. This sandy series is generally found between elevations of 2 and 20 feet. The soils are moderately well drained, with rapid permeability to the subsoil and slow permeability to the substratum. The distance to bedrock is generally greater than 60 inches, while the seasonal high water table is 18 to 42 inches in depth. The vegetation is generally dominantly by pitch pines, shortleaf pines, black oaks, and white oaks, with an understory of lowbush blueberries and scrub oak. Where wildfires have been severe, pitch pine and black jack oak are dominant.

Lakewood Series

The Lakewood Series covers approximately 11% of Evesham. This soil series is mostly found on upland coastal plain marine terraces in elevations between 25 and 450 feet. It is mostly associated with woodland areas, where the vegetation is dominantly pitch pine, black oak, and white oak. Where wildfires have been severe, the trees are dwarfed, growing less than 5 feet tall and consist primarily of pitch pine, scrub oak, and blackjack oak.

Atsion Series

Slightly more than 11% of Evesham's soils fall into the Atsion Series, which tend to be found at lower lying elevations with slopes between 0 and 2%. Atsion soils are poorly drained; the seasonal high water table tends to be between 6 and 12 inches. The soil is strongly to extremely acidic. The associated land cover is often wooded areas, with some use for blueberry and cranberry production. Vegetation consists mostly of pitch pine mixed with black gum and red maple, with an undergrowth of highbush blueberries, sweet pepperbush, sheep laurel, and greenbriar.

Evesboro Series

Evesboro Series, which cover 8% of Evesham, are found on Coastal Plain uplands. The soils are excessively drained with a seasonal high water table at more than 6.0 feet. The area can be wooded, used for fruit and vegetable crops (such as peaches, grapes, sweet potatoes, pumpkins and melons), or utilized for urban land. Vegetation tends to consist of black oak, white oak, red oak, yellow poplar, and chestnut oak with scattered hickories, pitch pine, Virginia Pine, loblolly pine, and scrub and blackjack oaks.

Marlton Series

The Marlton Series is found in slightly less than 5% of Evesham's total land area. The series is found on low hills, flats, and depressions, and tends to be moderately well drained, with slow permeability and moderate shrink-swell capacity. Mixed oaks, hickory, sweetgum, yellow-poplar, American beech, and red maple are frequently found in areas with Marlton soils. While these soils were used for corn, tomatoes, soybeans, hay and pasture, most areas where this soil is found in New Jersey have rapidly urbanized.

Soil Limitations for Development

Soil characteristics can severely restrict the use of sites for construction and development. *Table 6: Soil Limitations for Development* records the soils and their possible limitations for building foundations. This table is a summary of a report on building suitability available from the NRCS 2006 database for Burlington County soils. It is included here as a general guide and is not intended to eliminate the need for site analysis.

Another primary concern associated with development is a soil's ability to maintain a septic system disposal field. These fields require soils that have a low water table (over five feet below the surface) and high permeability to allow for proper drainage of wastewater. Soils with high water tables (five feet or less from the surface) create a potential for erosion, wet basements, and low permeability, often allowing wastewater to collect near the surface. Evesham Township's soils generally rate low for septic drainage field suitability in the northern part of the township. Because the suitability of a soil for a septic disposal field is very site-specific and relies on many factors, including but not limited to the soil type, there is not an accurate source of soil information on this subject. The best way to determine soil suitability for a septic system is to request a site survey by a professional.

| Soil Description | Soil Code | Acres | Building without Basement | Building with Basement |
|---------------------|--|---------|---------------------------------|------------------------------|
| AdmA | Adelphia fine sandy loam, 0 to 2% slopes | 129.54 | В | С |
| AdmB | Adelphia fine sandy loam, 2 to 5% slopes | 56.98 | В | С |
| AdmkB | Adelphia fine sandy loam, clayey substratum, 2 to 5% slopes | 90.62 | В | С |
| AdmmA | Adelphia high glauconite variant fine sandy loam, 0 to 2% slopes | 498.37 | В | С |
| AdmmB | Adelphia high glauconite variant fine sandy loam, 2 to 5% slopes | 41.71 | В | С |
| AtsA | Atsion fine sand, 0 to 2% slopes | 1520.85 | С | С |
| AttA | Atsion sand, 0 to 2% slopes | 503.43 | С | С |
| AttxAr | Atsion-Berryland sands, 0 to 2% slopes, rarely flooded | 12.34 | С | С |
| BerAr | Berryland fine sand, 0 to 2% slopes, occasionally flooded | 69.29 | С | С |
| BetAs | Berryland sand, 0 to 2% slopes, rarely flooded | 17.22 | С | С |
| BugA | Buddtown fine sandy loam, 0 to 2% slopes | 231.37 | В | С |
| BugB | Buddtown fine sandy loam, 2 to 5% slopes | 278.06 | В | С |
| BuhA | Buddtown loamy fine sand, 0 to 2% slopes | 69.28 | В | С |
| BuhB | Buddtown loamy fine sand, 2 to 5% slopes | 20.89 | В | С |
| BukA | Buddtown-Deptford complex, 0 to 2% slopes | 86.62 | В | С |
| BumA | Buddtown-Deptford loamy fine sands, 0 to 2% slopes | 59.44 | С | С |
| CoeAs | Colemantown loam, 0 to 2% slopes, occasionally flooded | 730.40 | С | С |
| ComA | Collington fine sandy loam, 0 to 2% slopes | 3.67 | В | А |
| ComB | Collington fine sandy loam, 2 to 5% slopes | 410.10 | В | А |

Table 6: Soil Limitations for Development

| Soil Description | Soil Code | Acres | Building without Basement | Building with Basement |
|---------------------|--|---------|---------------------------------|------------------------------|
| DocB | Downer loamy sand, 0 to 5% slopes | 227.79 | А | А |
| EveB | Evesboro sand, 0 to 5% slopes | 1475.72 | А | А |
| EveC | Evesboro sand, 10 to 30% slopes | 25.13 | А | А |
| EveE | Evesboro sand, 5 to 10% slopes | 12.12 | С | С |
| EvehB | Evesboro sand, loamy substratum, 0 to 5% slopes | 5.06 | А | А |
| FmgAt | Fluvaquents, loamy, 0 to 3% slopes, frequently flooded | 200.88 | | С |
| FmhAt | Fluvaquents, sandy, 0 to 3% slopes, frequently flooded | 400.24 | | С |
| FrfB | Freehold fine sandy loam, 2 to 5% slopes | 262.40 | А | A |
| FrfC | Freehold fine sandy loam, 5 to 10% slopes | 22.73 | А | A |
| FrkC3 | Freehold loamy sand, 0 to 5% slopes | 225.61 | В | В |
| FrmB | Freehold loamy sand, 5 to 10% slopes | 13.63 | А | A |
| FrmC | Freehold sandy loam, 5 to 10% slopes, severely eroded | 90.55 | В | В |
| GahB | Galloway fine sand, 0 to 5% slopes | 217.51 | В | C |
| GakB | Galloway sand, 0 to 5% slopes | 0.55 | В | С |
| HoaB | Holmdel fine sandy loam, 0 to 2% slopes | 42.69 | В | С |
| HodA | Holmdel fine sandy loam, 2 to 5% slopes | 5.05 | В | C |
| HodB | Holmdel loamy sand, 0 to 5% slopes | 579.85 | В | С |
| HofB | Holmdel-Urban land complex, 0 to 5% slopes | 210.93 | В | С |
| JdrA | Jade Run fine sandy loam, 0 to 2% slopes | 334.85 | С | С |
| KeaA | Keansburg fine sandy loam, 0 to 2% slopes | 160.63 | С | С |
| KrbA | Kresson fine sandy loam, 0 to 2% slopes | 615.01 | С | С |
| KreA | Kresson loam, 0 to 2% slopes | 149.46 | С | С |
| KrhA | Kresson loamy sand, 0 to 5% slopes | 27.31 | С | С |
| LakB | Lakehurst fine sand, 0 to 5% slopes | 1565.00 | А | С |
| LakhB | Lakehurst sand, 0 to 5% slopes | 1424.07 | В | С |
| LamB | Lakehurst sand, loamy substratum, 0 to 5% slopes | 2.75 | В | С |
| LanB | Lakehurst-Lakewood sands, 0 to 5% slopes | 6.64 | В | С |
| LasB | Lakewood fine sand, 0 to 5% slopes | 506.05 | А | А |
| LasC | Lakewood fine sand, 5 to 10% slopes | 108.78 | А | А |
| LasD | Lakewood sand, 0 to 5% slopes | 1383.93 | В | В |
| LatB | Lakewood sand, 10 to 15% slopes | 13.68 | А | А |
| LatC | Lakewood sand, 5 to 10% slopes | 92.48 | В | В |
| MakAt | Manahawkin muck, 0 to 2% slopes, frequently flooded | 54.72 | С | С |
| MapA | Marlton fine sandy loam, 0 to 2% slopes | 222.18 | В | В |
| MapB | Marlton fine sandy loam, 2 to 5% slopes | 703.13 | В | В |
| MapC | Marlton fine sandy loam, 5 to 10% slopes | 11.83 | В | В |
| MunA | Mullica fine sandy loam, 0 to 2% slopes | 381.23 | С | С |
| PefB | Pemberton sand, 0 to 5% slopes | 496.30 | А | С |
| PeftB | Pemberton sand, thick surface, 0 to 5% slopes | 52.49 | А | С |
| PhbC | Phalanx loamy sand, 5 to 10% slopes | 9.16 | В | В |
| PHG | Pits, clay | 65.98 | N/R | N/R |
| PHM | Pits, sand and gravel | 9.82 | С | С |
| SapB | Sassafras-Urban land complex, 0 to 5% slopes | 61.01 | А | А |
| ShsA | Shrewsbury fine sandy loam, 0 to 2% slopes | 320.37 | С | С |

| Soil Description | Soil Code | Acres | Building without Basement | Building with Basement |
|---------------------|---|-----------|---------------------------------|------------------------------|
| ThfB | Tinton sand, 0 to 5% slopes | 29.65 | А | А |
| ThftB | Tinton sand, thick surface, 0 to 5% slopes | 26.72 | А | А |
| UdrB | Udorthents, refuse substratum, 0 to 8% slopes | 17.33 | А | А |
| URCLAB | Urban land, clayey substratum, 0 to 8% slopes | 8.75 | В | В |
| URSAAB | Urban land, sandy, 0 to 8% slopes | 368.30 | А | А |
| WATER | Water | 176.21 | N/R | N/R |
| WedB | Westphalia fine sandy loam, 2 to 5% slopes | 608.63 | А | А |
| WeeB | Westphalia loamy fine sand, 2 to 5% slopes | 47.75 | А | А |
| | Total | 18,910.86 | | |

Key to Land Use Implications

| A = Not Limited | Little or no limitation(s) or easily corrected by use of normal equipment and design techniques. |
|-------------------------|--|
| B = Somewhat Limited | Presence of some limitation, which normally can be overcome by careful design and management at somewhat greater cost. |
| C = Very Limited | Limitations that, normally, cannot be overcome without exceptional, complex, or costly measures. |
| N/R = Not Rated | Limitations are not rated. |

Source: U.S. Department of Agriculture, Natural Resource Conservation Service

STEEP SLOPES

Slope is measured as the percent of vertical rise to horizontal distance. Most of Evesham Township has slopes of 10% or less. Slopes between 15% and 20% are generally considered to be steep slopes, and there are some isolated areas of Evesham with slopes of 20% or more. These areas are generally along the township's border with Mount Laurel, southeast of Harmony Lake, and near Van Dal Lake and Lost Lake. There are also occasional steep slopes between Kettle Run Road and Tomlinsons Mill Road. (Evesham Township's steep slopes have been added to **Map 8: Flood Hazard Areas**.)

In general, development is inadvisable in steep slope areas because of soil instability, erosion, sedimentation of streams, increased stormwater runoff, and flooding. This causes habitat destruction, water pollution, and potential damage to property. Erosion on steep slopes is especially prevalent where excessive tree removal has taken place. On steep slopes, structures and septic systems should generally be limited or prohibited.

On steep slopes bordering creeks and streams, it is not unusual to see trees that have fallen into the gullies or into the streams themselves. In some places, the rate of tree loss is accelerated beyond natural rates by erosion from flash flooding, which in turn is often caused by increases in impervious surface upstream. However, trees on steep slopes fall for other reasons as well, including age, severe storms (especially if their roots have been exposed from erosion), and heat and water loss, which dries the soil.

CLIMATE

Located along the 39th Parallel (about midway between the North Pole and Equator), New Jersey is influenced by hot, cold, dry and humid airstreams that create highly variable local weather conditions. From May through September, New Jersey is dominated by moist, tropical air, originating in the Gulf of Mexico and carried by prevailing winds from the southwest. In winter, winds generally prevail from the west and northwest bringing cold, polar air masses from subarctic Canada.

The climate in New Jersey varies within five regions: North, Central, Southwest, Pine Barrens, and Coastal. Evesham straddles the Southwest and Pine Barrens zones. The northwestern portion of Evesham is in the Southwest Climate zone, while the remainder of Evesham is in the Pine Barrens zone. The Southwest region is generally warmer than the Pine Barrens, due to differences in soil composition and proximity to the Delaware Bay, which gives the Southwest region a maritime influence. The soils of the Southwest retain moisture better than those of the Pine Barrens, contributing to the warmer temperatures. The soils of the Pine Barrens are sandy and allow precipitation to rapidly infiltrate the ground and leave the surface dry. This, along with the swift rate at which solar radiation absorbed during the day is radiated back into space, allow for a wider range between the daily maximum and minimum temperatures than in the southwest. The Southwest experiences the longest growing season in the state thanks to the moderating effects of the Delaware Bay and the relatively early spring frosts and late fall frosts, compared to the other regions.

Detailed weather data from nearby Moorestown, New Jersey is available from the National Climatic Data Center within the National Oceanic and Atmospheric Administration. The Moorestown Station has been in operation since 1948. The mean temperature in the Evesham area for July is 76.3°F; the monthly mean temperature for January is 32.3°F. The Evesham area experiences a mean daily maximum temperature of 87.8°F in July and a mean daily minimum temperature in January of 23.2°F. The extreme temperatures recorded in Evesham are a low of -13°F on February 9, 1934 and a high of 106°F on July 10, 1936. The region's annual mean temperature is 54.7°F. This is slightly higher than the statewide annual mean temperature of 52.3°F.

Precipitation and Storm Events

The normal average annual precipitation for the area from 1971 through 2000 was 48.25 inches, compared to a statewide normal annual precipitation of 47.87 inches. Evesham's location, approximately 12 miles inland, is also less susceptible to heavy rains associated with coastal storms. The Evesham area receives the most precipitation in August, which has a monthly average of 5.18 inches, and the least precipitation in February, which has an average precipitation of 2.95 inches.

Snowfall typically occurs in New Jersey when moist air from the south converges with cold air from the north. In Evesham, snowfall may occur from mid-October to mid-April, but is most likely to occur from December to March. The highest daily snow fall—22 inches—occurred on February 11, 1983.

Severe storm events, including thunderstorms, tropical storms, blizzards, ice storms, hail storms and tornadoes, occur in Burlington County. Tornadoes are infrequent; about five, generally weak, occur in New Jersey each year. Thunderstorms occur in Evesham mainly between May and August. In modern history, only

hurricanes passing offshore of New Jersey or the remnants of hurricanes have impacted the state. Nevertheless, some of these have been severe. For example, on September 16, 1999, Hurricane Floyd was downgraded to a tropical storm as it passed east of Atlantic City. Floyd caused torrential rains, high winds, and flooding across



Source: DVRPC

Evans Mill Pond

New Jersey. For more information about

the 2004 storm that devastated the township, see the **Flooding** subsection of the **Environmental Issues** section.

Growing Seasons

Evesham is within U.S. Department of Agriculture (USDA) Plant Hardiness Zone 7, where annual minimum temperatures are typically between 0°F and 5°F. Hardiness Zones are based on average annual minimum temperatures, and are helpful in indicating which plant species are able to survive the winter in each area. Nearly all of Burlington County, along with Salem County, portions of Cumberland, Gloucester, and Camden counties, and areas along the Atlantic coastline are designated as Zone 7, the warmest USDA Plant Hardiness Zone in New Jersey.

Evesham's agricultural growing season is approximately six months, or 180 days, from mid-April to mid-October. This is the period between the last spring frost and first autumn frost. However, harvesting of grain crops typically continues throughout November, and winter crops such as broccoli, cauliflower, and cabbage are grown until the first hard freeze, usually in early January. The frost-free growing season in Evesham is about 60 days longer than in northern New Jersey, where frosts generally end in May and begin in October.

AIR QUALITY

Air quality is one of the most difficult environmental resources to measure because its sources are diffuse and regional in nature. Sources of air pollution include industry, cars, trucks, buses, fires, and dust. Air pollutants can travel extremely far from their source. For example, the burning of coal in Ohio, Michigan, and Western Pennsylvania to generate electricity sends pollutants like sulfur, nitrogen, and particulate matter all the way to the East Coast. Local sources of air pollution include traffic and industrial complexes in the Delaware Valley.

In 1970, the Environmental Protection Agency (EPA) was formed to enforce the Clean Air Act (CAA). The CAA identified six *criteria* pollutants – ozone, particulate matter, sulfur dioxide,

CRITERIA POLLUTANTS

Ground level ozone is formed when volatile organic compounds (VOC) and **nitrogen oxides** react with sunlight and heat. It is produced more in the summer months, and is the primary constituent of smog. Ground level ozone is a pulmonary irritant which, even in low levels, can be dangerous to sensitive populations such as people with asthma or emphysema, and the elderly. It can also affect plant growth and is responsible for hundreds of millions of dollars in lost crop production.

Particulate matter (PM), or particle pollution, is made up of dust, ash, smoke, and other small particles formed from the burning or crushing of materials such as wood, rocks, or oil. When ingested, particulate matter can lodge deep in the lungs and can contribute to serious respiratory illnesses such as asthma or lung disease. Particulate matter also creates haze, reduces visibility, and covers buildings in dirty soot.

Carbon monoxide (**CO**₂) is a colorless, odorless gas that is formed when carbon fuel is not burned completely. It is a component of motor vehicle exhaust; therefore higher levels of CO_2 generally occur in areas with heavy traffic congestion. The highest levels of CO_2 typically occur during the colder months when air pollution becomes trapped near the ground beneath a layer of rising warm air.

Nitrogen oxides are a group of highly reactive gases which contain nitrogen and oxygen in varying amounts. Motor vehicles, electric utilities, and homes and businesses that burn fuels emit nitrogen oxides; they can also be found naturally. Nitrogen oxides are primary components in ground-level ozone (smog), acid precipitation, and other toxic chemicals. Acid precipitation can cause lung ailments in humans, property damage, harm to aquatic life, and other environmental and human health problems.

Sulfur dioxide (SO_2) is released into the atmosphere when fuel containing sulfur, such as coal and oil, is burned, and when gasoline is refined from oil. SO_2 dissolves in water vapor to form acid precipitation.

Lead is a pollutant that was historically released by cars and trucks burning leaded fuel, but metals processing plants and trash incinerators are the major source of emissions today. Lead tends to be a localized air pollutant, found in urban or high traffic areas, and is deposited in soil and water, harming fish and wildlife. nitrogen oxides, carbon monoxide, and lead – that are destructive to human health, and the built and natural environment (see **Criteria Pollutants** sidebar on the left). The EPA sets National Ambient Air Quality Standards (NAAQS) for these pollutants based on human health effects, as well as environmental and property damage.

In New Jersey, NJDEP does the air quality monitoring for the EPA (see NJAC 7:27). NJDEP's Bureau of Air Monitoring maintains a network of monitoring stations across the state. These stations continually monitor some or all of seven parameters – carbon monoxide, nitrogen oxides, ozone, sulfur dioxide, smoke shade, particulate matter, and meteorological data. The monitoring station closest to Evesham Township is located approximately 20 kilometers away in Camden, New Jersey. The Camden Lab monitoring station tracks the concentration of all seven parameters. It is a neighborhood scale station for carbon monoxide, nitrogen oxide, sulfur dioxide, smoke shade, and particulates; this means, its measurements represent not just the immediate neighborhood, but also nearby neighborhoods up to 10 kilometers away. Camden Lab is an urban scale station – ideal for monitoring pollutants over an area of 10-100 kilometers for ozone and meteorological parameters.

Under the CAA, the EPA limits the amount of other air pollutants and toxins that are emitted by point sources, such as chemical plants, industrial factories, power plants, and steel mills. The NJDEP Air Quality Permitting Program issues permits for stationary sources of air pollution, such as power plants, oil refineries, dry cleaners, food processing centers, and manufacturing plants, and regulates and monitors their emissions. There are 18 active air quality permits in Evesham Township.

Air Quality Index

EPA created the Air Quality Index (AQI) to indicate a metropolitan region's air quality by measuring levels of five of the six criteria pollutants (excluding lead). The AQI is focused on the potential human health hazards experienced by breathing unhealthy air. Scores for the AQI range from 0 to 500 and are divided into six color-coded categories, as shown in **Table 7** below.

| Air Quality Index (AQI) Values | Levels of Health Concern | Colors |
|-----------------------------------|--------------------------------|---------------------------------|
| When the AQI is in this range: | air quality conditions are: | as symbolized by this color: |
| 0 to 50 | Good | Green |
| 51 to 100 | Moderate | Yellow |
| 101 to 150 | Unhealthy for Sensitive Groups | Orange |
| 151 to 200 | Unhealthy | Red |
| 201 to 300 | Very Unhealthy | Purple |
| 301 to 500 | Hazardous | Maroon |

Table 7: Air Quality Index

Source: AIRNow

The daily score is based on whatever the highest individual pollutant score is reported. For example, if ozone scored 150 and particulate matter scored 100, the daily AQI would be 150 – Unhealthy for Sensitive Groups. The index is used to measure overall air quality by counting the number of days per year when the AQI of each metropolitan region exceeds 100. Across all metropolitan regions (with populations over 500,000), the number of days per year with an AQI of over 100 steadily decreased between 1988 and 2001. In 2005, the closest metropolitan region to Evesham Township, Philadelphia, had 28 days when the AQI exceeded 100.

New Jersey is subdivided into nine regions that each report the AQI. Burlington County is in Region 5: Central Delaware Valley. In 2005, this area reported 321 good (green) and 37 moderate (yellow) days, 7 days which were unhealthy for sensitive groups (orange), and 0 unhealthy (red) days.

SURFACE WATER RESOURCES

The majority of Evesham Township's land drains to the Delaware River. However, a small portion drains to the Mullica River, which flows to the Atlantic Ocean. The Township is located within four watersheds.

NJDEP manages natural resources on a watershed basis. The state has been divided into 20 Watershed Management Areas (WMAs). Evesham Township is located within 3 WMAs: 14 (Mullica River), 18 (Lower Delaware River), and 19 (Rancocas Creek).

Watersheds

A watershed is all the land that drains to a particular waterway such as a river, stream, lake, or wetland. A watershed's boundaries are defined by the high points in the terrain, such as hills and ridges. Large watersheds are made up of smaller ones, down to the catchment level of a local site. So, for example, the Delaware River watershed is made up of many smaller watersheds, such as the Rancocas Creek watershed. This watershed, in turn, is formed by several subwatersheds, consisting of the land that drains to a major tributary or branch of the river, such as the Rancocas Creek Southwest branch subwatershed. These subwatersheds can be further subdivided into smaller ones, each surrounding the smaller tributaries that flow to the larger channel, and so on down to the catchment level. Watersheds are natural ecological units, where soil, water, air, plants, and animals interact in a complex relationship. Evesham lies within five HUC -11¹ watershed divisions, as shown in *Table 8: Watersheds and Subwatersheds in Evesham*.

Nearly three quarters of Evesham's land – mostly in the central portion of the township – drains to the Rancocas Creek Southwest Branch, which eventually flows into the South Branch of the Rancocas Creek and on to the Delaware River. Around 15% of the township's land – mostly in the northwest section – drains into the Pennsauken Creek. Slightly over 7% of the municipality's land drains to the Mullica River, which also forms the southern boundary of the township. See also *Table 8* and **Map 6: Watersheds** and **Map 7: Wetlands, Vernal Pools, and Dams**.



Source: DVRPC

Evans Mill Pond

Source: NJDEP, Bureau of Geographic Information Systems

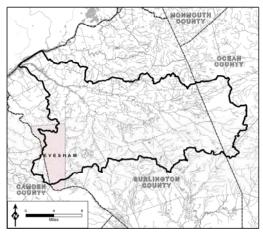
¹ "HUC" stands for Hydrological Unit Code, which is a numerical identification number given to every drainage system in the United States by the U.S.Geological Survey. HUC-11 codes are the 11-digit numbers applied to a part of a drainage area that is approximately 40 square miles in size. HUC-11 areas are further subdivided into HUC-14 subwatersheds, which are about 7 square miles in size and have a 14-digit identification number.

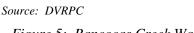
| Watershed (HUC 11 Number) | Subwatershed within Evesham | Acreage within Evesham | Percent of Evesham land | HUC 14 Number |
|---|---|------------------------------|----------------------------|---------------|
| Rancocas Creek | SB SW Branch (02040202060) | 14,153.63 | 74.76% | |
| | Kettle Run (above Centennial Lake) | 1,520.94 | 8.03% | 2040202060010 |
| | Lake Pine / Centennial Lake & tribs | 2,855.98 | 15.09% | 2040202060020 |
| | Barton Run* (above Kettle Run Road) | 899.35 | 4.75% | 2040202060040 |
| | Barton Run* (below Kettle Run Road) | 4,766.57 | 25.18% | 2040202060050 |
| | Rancocas Ck SW Branch (above Medford | | 16.78% | 2040202060080 |
| | Rancocas Ck SW Branch (below Medford | 933.36 | 4.93% | 2040202060100 |
| South Branch Ra (02040202070) | 3.54 | 0.02% | | |
| Rancocas Creek SB (below Rt 38) | | 3.54 | 0.02% | 2040202070030 |
| Pennsauken Cre | ek (02040202100) | 2,949.62 | 15.58% | |
| Pennsauken Ck NB (above NJTPK) | | 1,193.86 | 6.31% | 2040202100010 |
| | Pennsauken Ck SB (above Rt 41) | 1,755.77 | 9.27% | 2040202100040 |
| Mullica River (above Basto River) (02040301160) | | 1,409.93 | 7.44% | |
| | Alquatka Branch | 1,026.17 | 5.42% | 2040301160010 |
| | Mullica River (above Jackson Road) | 383.20 | 2.02% | 2040301160020 |
| Cooper River (02 | 2040202110) | 414.76 | 2.19% | |
| | Cooper River NB (above Springdale Road) | 414.76 | 2.19% | 2040202110010 |

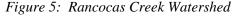
Note: The historic and more accurate name for Barton's Run is "Borton's Run," after John Borton, who erected Evesham's first gristmill at the corner of Route 73 and Braddock's Mill Road. See William R. Fair's book *Waterways of Camden County: A Historical Gazetteer* (Camden: Camden County Historical Society, 2002).

Rancocas Creek Watershed

Evesham's Southwest Branch flows into the Rancocas Creek South Branch, which ultimately joins the mainstem of the Rancocas Creek. The Rancocas, which means "many kinsmen" in the Lenni Lenape language, is the largest watershed in south central New Jersey, and was also the first watershed in New Jersey to have a management plan. The entire watershed drains 360 square miles covering 30 municipalities in Burlington, Camden, and Ocean counties. The watershed starts in the Pinelands, and it is the only Pinelands waterbody that flows to the Delaware River instead of to the Atlantic Ocean. Approximately 68% of the Rancocas Creek watershed is within the Pinelands Management Area, which is regulated by the Pinelands Commission. Evesham is located in







the southwestern part of the Rancocas Watershed. Approximately 75% of Evesham falls within the Rancocas Creek watershed (see Figure 5).

The Rancocas Creek is composed of three branches: the North Branch, South Branch, and mainstem. The North Branch, which starts just south of Fort Dix, is 31 miles long and drains 167 square miles, making the North Branch the largest subwatershed within the Rancocas Creek

basin. The North Branch's main tributaries are: Greenwood Branch, McDonalds Branch, and Mount Misery Brook. The South Branch begins near Chatsworth and drains 144 square miles. Its tributaries include the Southwest Branch Rancocas Creek, Stop the Jade Run, Haynes Creek, and Friendship Creek.

The tributaries that flow through Evesham all flow to the Southwest Branch. They include: Sharps Run, the Southwest Branch, Barton Run, and Hynes Run. The mainstem, which flows for approximately 8 miles, drains 49 square miles between the confluence of the North and South Branches at Hainesport and the Delaware River. The mouth of the Rancocas Creek is located between Riverside and Delanco on the Delaware River. The tidal influence of the stream is evident as far as 15 miles upstream from the mouth, near the dam at Mount Holly on the North Branch, Vincentown on the South Branch, and Kirby Mills on the Southwest Branch. The eastern part of the watershed is predominantly forested or agricultural, but the western side of the watershed is heavily developed. Approximately 40% of the total watershed is forested, 30% is developed, and 17% is used for agriculture, including cranberry bogs.

There are several sewage treatment plants that discharge to the Rancocas. In Evesham, for example, the Elmwood Plant discharges to the Southwest Branch of the Rancocas.

Pennsauken Creek Watershed

The Pennsauken Creek is a tributary of the Delaware River that is located in Watershed Management Area 18. It drains 33 square miles of southwestern Burlington County, as well as the northern parts of Camden County (see Figure 6). The mouth is located near Palmyra, New Jersey.

The headwaters of the North Branch of the Pennsauken are in Evesham. The creek then flows through Mount Laurel and into Strawbridge Lake in Moorestown, which was created in the 1920s by the damming of the North Branch of the Pennsauken and Hooten Creek. The South Branch of the Pennsauken is the boundary between Burlington and Camden counties. The land use in the Pennsauken Creek watershed is predominantly urban and suburban

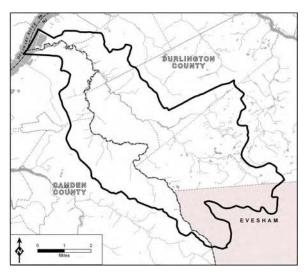




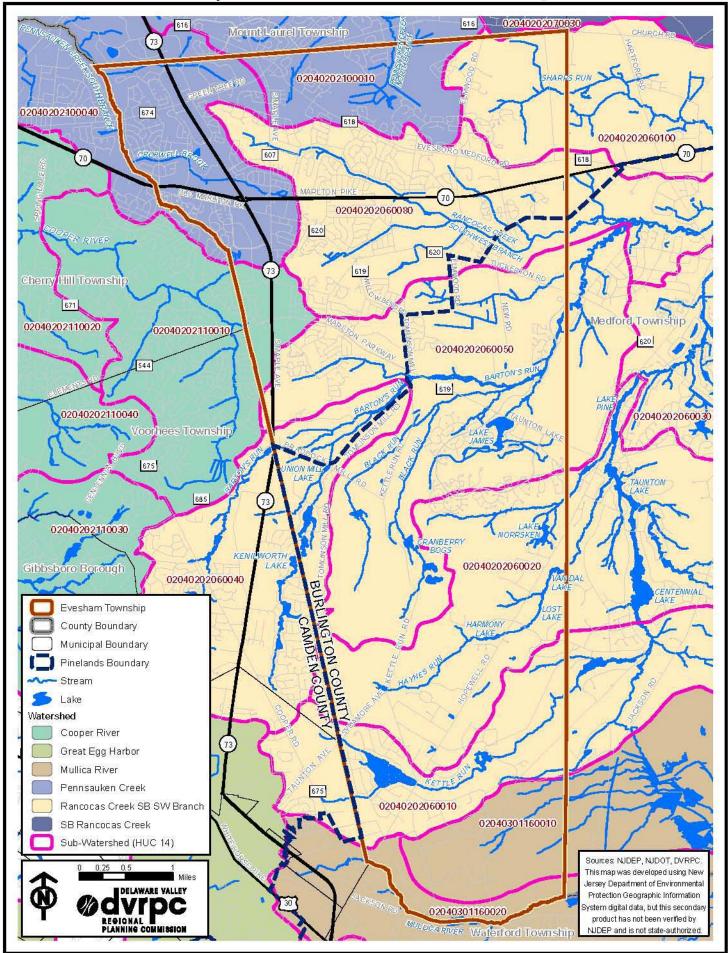
Figure 6: Pennsauken Creek Watershed

development, especially near the mouth, which is also bordered by industry. There are some areas of agricultural and forested land in the watershed as well.

Cropwell Creek and the Pennsauken Creek South Branch begin in the northwestern corner of Evesham, while the Pennsauken Creek North Branch begins in northern Evesham and flows towards

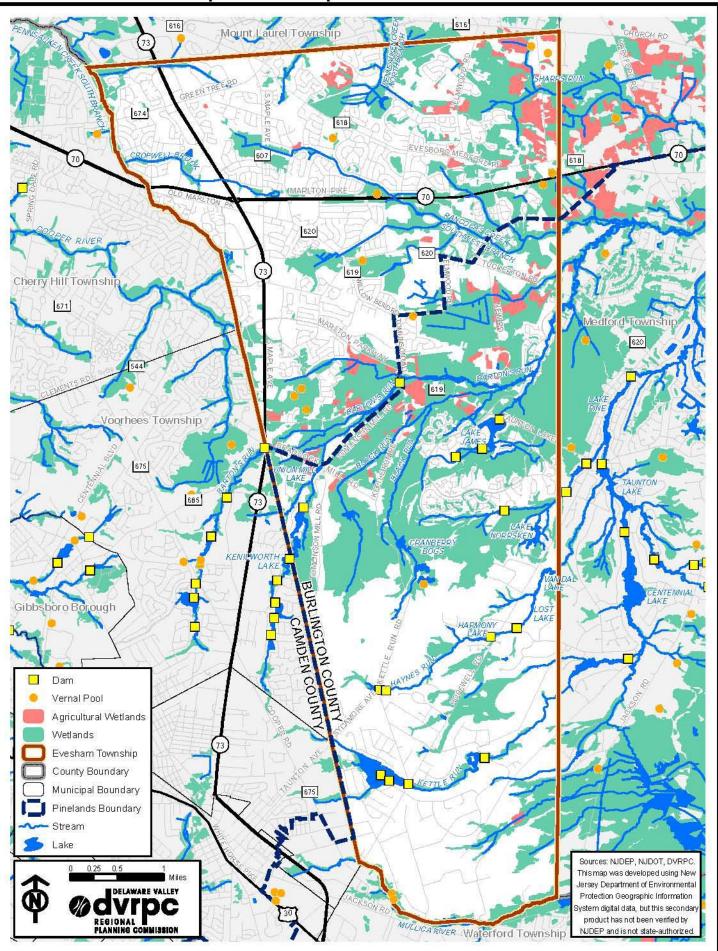
Evesham Township

Map 6: Watersheds



Evesham Township

Map 7: Wetlands, Vernal Pools, Dams

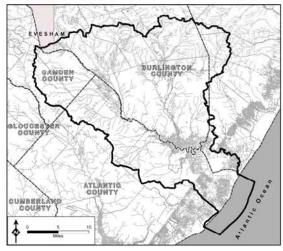


Mount Laurel. Evesham's Woodstream Wastewater Sewage Treatment Plant discharges to the South Branch of the Pennsauken Creek.

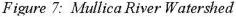
Mullica River Watershed

The Mullica River and its tributaries are one of the main drainage systems for the Pinelands. The total area of the Mullica River watershed is slightly less than 570 square miles, and includes all or part of 23 municipalities across Atlantic, Burlington, Camden and Ocean Counties (see Figure 7). The population centers in the Mullica River watershed are Winslow, Galloway and Hammonton.

The portion of the Mullica River watershed within Evesham is located entirely within the Pinelands Management Area. Much of the land in the Mullica River watershed is currently unaltered. Most the land is located within state parks and forests, and only about 20% of the watershed's total area is devoted to agriculture and development. The abundance of preserved land in the Mullica River



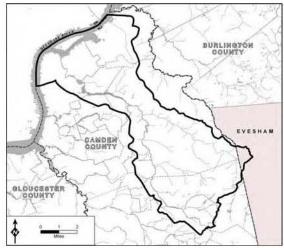




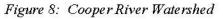
watershed means that the water is generally of high quality and there are numerous native species found in the area. The Mullica River eventually flows into the Great Bay estuary which, despite its location only ten miles north of Atlantic City, is one of the least disturbed estuaries in the Northeastern United States.

Cooper River Watershed

Only a small portion of the Cooper River watershed is located in Evesham, mostly on either side of Route 73 between Brick Road and Sunbird Drive. The Cooper River, which is named after some of the earliest settlers of Camden County, is situated in the northern part of Watershed Management Area 18. The watershed contains approximately 57 miles of streams, which drain an area of 40 square miles (see Figure 8). The headwaters of the South Branch begin in Gibbsboro, but the headwaters of the North Branch begin in Voorhees Township, just west of Evesham Township. Some of the tributaries are: Chandlers Run, Millard Creek, Nicholson Branch, the North Branch, and Tindale Run. The river is tidal up to the Cooper River Parkway Dam at Kaighn Avenue in Camden. There are no large tributaries to the Cooper River in Evesham Township but there is land area that drains directly to the North Branch.



Source: DVRPC



Seventy percent of the Cooper River watershed is classified as urban land and the river branches and main stem flow through 16 Camden County municipalities, including Cherry Hill, Voorhees, Haddonfield, Haddon Township, Collingswood, Camden City, and Pennsauken, before it empties into the Delaware River in Camden City. Many nearby residents use the river for recreational activities such as fishing and canoeing. Although the water quality in the upper regions of the watershed is often quite good, the quality deteriorates downstream, where the watershed is very developed.

Streams

Evesham Township is the source for multiple stream systems (see *Table 9: Evesham Township Streams* below). Approximately 57 stream miles cross Evesham Township altogether. Of these, the vast majority – nearly 95% – are first order or second order (headwater) streams. That is, they are the initial sections of stream channels with no contributing tributaries (first order streams), or they are stream channels formed from only one branching section of tributaries above them (second order streams). The headwaters are where a stream is "born," and actually begins to flow. See **Map 7: Wetlands, Vernal Pools, and Dams**.

| Table 9: Evesham Towns | hip Streams | | | | |
|--------------------------------|-------------|--|--|--|--|
| Stream Order Miles | | | | | |
| First Order Streams (smallest) | 36.79 | | | | |
| Second Order Streams | 17.36 | | | | |
| Third Order Streams | 3.28 | | | | |
| Total Stream Miles | 57.42 | | | | |

Source: NJDEP

Headwaters are of particular importance because their condition affects downstream water quality and because they tend to contain a greater diversity of aquatic species. Due to their small size, they are highly susceptible to impairment by human activities on the land. First and second order streams are narrow and often shallow, and are characterized by relatively small base flows. This makes them subject to greater temperature fluctuations, especially when forested buffers on their banks are removed. They are also easily over-silted by sediment-laden runoff and their water quality can be rapidly degraded. In addition, first order streams are greatly affected by changes in the local water table because they are usually fed by groundwater sources. Headwaters are important sites for the aquatic life that is at the base of the food chain, and often serve as spawning or nursery areas for fish.

Lakes and Ponds

There are 254.13 acres of small lakes and artificial ponds in Evesham. Principal lakes include Kenilworth Lake, Lake Norrsken, Harmony Lake, Lost Lake, Van Dal Lake, and the Marlton Lakes. Kenilworth Lake and the Cranberry Bogs are on tributaries of Barton's Run, which eventually flows into the Southwest Branch of the Rancocas, just past the Evesham-Medford Township line. Harmony Lake, Lost Lake, and Van Dal Lake are on Haynes Run, which flows toward Medford Township. The Marlton Lakes are along Kettle Run.



Source: John Volpa

Lakeside Trees

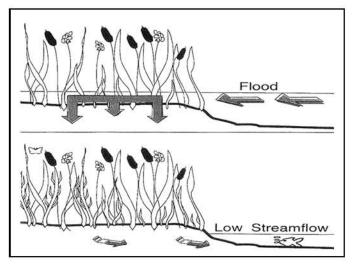
All lakes in Evesham are classified as artificial waterbodies by NJDEP. Artificial lakes and ponds are man-made impoundments of water that are formed by damming. They are often used for irrigation and flood control. Artificial ponds and lakes may also be the result of extractive mining operations or cranberry farming. Naturally occurring lakes and ponds do not exist in southern New Jersey. See **Map 7: Wetlands, Vernal Pools, and Dams**.

Wetlands

Wetlands support unique communities that serve as natural water filters and as incubators for many beneficial species. The term "wetland" is applied to areas where water meets the soil surface and supports a particular biological community. The source of water for a wetland can be an estuary, river, stream, lake, or groundwater that rises close to the land surface. Under normal circumstances, wetlands are those areas that support a prevalence of defined wetland plants on a wetland soil. The U.S. Fish & Wildlife Service designates all large vascular plants as wetland (hydric), non-wetland (non-hydric) or in-between (facultative). Wetland soils, also known as hydric soils, are areas where the land is saturated for at least seven consecutive days during the growing season (see Figure 9).

New Jersey protects freshwater (interior) wetlands under the New Jersey Freshwater Wetlands Protection Act Rules: N.J.A.C. A 7:7A. The law also protects transition areas or "buffers" around freshwater wetlands. The New Jersey freshwater wetlands maps provide guidance on where wetlands are found in New Jersey, but they are not the final word. Only an official determination from DEP, called a "letter of interpretation (LOI)," can determine if there are freshwater wetlands on a property. An LOI verifies the presence, absence, or boundaries of freshwater wetlands and transition areas on a site. Activities permitted to occur within wetlands are very limited and permits are required for most of them. All of Evesham's wetlands are freshwater. Natural wetlands of all types total 5,751.53 acres (or 30.38% of the township's total area). The vast majority of these wetlands are deciduous wooded wetlands, followed by coniferous wooded wetlands, and modified agricultural wetlands. Other types of wetlands account for less than 5% of the township's area. See Map 7: Wetlands, Vernal Pools, and Dams.

Evesham also includes 231.17 acres of wetlands, covering approximately 1.2% of the township, that have been altered by human activities and no longer support typical wetland vegetation or are not vegetated at all. These modified wetland areas do, however, show obvious signs of soil saturation and exist in areas shown to have hydric soils on U.S. Soil Conservation



Source: The Streams Error! Bookmark not defined. of Washington Township, with permission.

Figure 9. Wetlands.

Wetlands vegetation traps and holds flood water, allowing it to percolate into the ground.

Service soil surveys. Modified wetlands fall into categories defined by the *Anderson Land Use Classification* system as follows: There are 80.85 acres of former agricultural wetlands, 31.74 acres of disturbed wetlands, 16.52 acres of wetland right-of-ways, and approximately 102 acres of wetlands found in maintained greenspace, lawns, or recreation areas.

Agricultural Wetlands

Agricultural wetlands occupy 497.97 acres (2.63%) of Evesham Township. These "quasiwetlands" are found scattered as small sites throughout the township. These wetlands tend to border natural wetlands or streams. Agricultural wetlands are modified former wetland areas that are under cultivation. They still exhibit evidence of soil saturation in aerial infrared photo surveys, but do not support natural wetland vegetation. See **Map 7: Wetlands, Vernal Pools, and Dams**.

As long as agricultural wetland areas remain in agricultural use, they are exempt from New Jersey's Freshwater Wetlands Rules N.J.A.C. 7: 7.4. However, if an agricultural area is removed from agricultural production for more than five years, any wetlands located within that area lose their exempt status. Also, according to N.J.A.C. 7: 7.4-2.8(b)2, "the exemptions apply only as long as the area is used for the exempted activity." Therefore, if the area is used for anything other than farming, the exemption no longer applies.

In addition, if hydric soils are present, certain activities on drained farmland may be regulated by the state of New Jersey. While the Freshwater Wetlands Protection Rules set forth several specific farming, ranching, and silviculture exemptions, those exemptions are subject to another limitation, which is:

If an area with hydric soils has been drained for farming purposes through the use of drainage structures such as tiles or ditches, the Department shall presume that the area has wetlands hydrology for the purpose of identifying a freshwater wetland under N.J.A.C. 7:7A-2.3. To rebut this presumption of wetlands hydrology, all drainage structures shall be removed or completely disabled and the area shall be left undisturbed for at least one normal rainfall year, after which the presence or absence of wetlands hydrology shall be determined through use of technical criteria, field indicators, and other information, in accordance with the 1989 Federal manual. [7:7A-2.8(b)5]

The Natural Resources Conservation Service sponsors the Wetlands Reserve Program (www.nrcs.usda.gov/programs/wrp), a voluntary program that offers landowners incentives for restoring and protecting wetlands on their property, including agricultural wetlands. Restoring agricultural wetlands requires removing them from agricultural use and restoring them to their natural state. This program provides technical and financial assistance to landowners who can enroll eligible lands through permanent easements, 30-year easements, or restoration cost-share agreements.

Vernal Pools

Vernal pools are bodies of water that appear following snowmelt and during spring rains, but that disappear or are dry during the rest of the year. They are highly important sites for certain rare species of frogs and salamanders, called obligate breeders. Obligate breeders will only breed in vernal pools because the pool's impermanence prevents residence by predators who would consume the eggs and young. Vernal pools also provide habitat for amphibians and reptiles that do not exclusively breed in them, but may use the pools at some point in their life cycles for breeding or other purposes (facultative breeders).

Vernal pools are so intermittent that their existence as wetlands has frequently not been recognized. Consequently, many of them have disappeared from the landscape, or have been substantially damaged. This, in turn, is a principal cause of the decline of their obligate amphibian species.

Wetlands, including vernal pools or intermittent ponds, are afforded greater protection within the Pinelands portion of Evesham. Unless they have been certified, non-Pineland vernal pools less than 1 acre in size can be filled. The New Jersey Division of Fish and Wildlife has been conducting a Vernal Pool Survey project since 2001 to identify, map, and certify vernal ponds throughout the state. Once a vernal pond is certified, regulations require that a 75-foot buffer be maintained around the pond. NJDEP's Division of Land Use Regulation oversees this designation and restricts development around vernal ponds by denying construction permits. Local municipalities can provide additional protection by instituting restrictive zoning or negotiating conservation easements on the land surrounding the pond. The South Jersey Land and Water Trust provides training sessions every March to teach volunteers how to identify, survey, and certify vernal pools. Information is available at their website: www.sjlandwater.org/ongoing/vernalpools.htm.

The state has identified 14 possible vernal pools within Evesham, which are listed in **Appendix A: Vernal Pools in Evesham Township**. With the exception of two near the Mullica River, most of the vernal pools are concentrated in the northern half of the township. They are located in a rough line that runs from southwest Evesham through the township to northeast Evesham. Volunteers can survey each pool to determine what species are present and if the pool is still in existence as a natural habitat.

Once surveyed, the New Jersey Division of Fish and Wildlife will review the data and those pools that meet the criteria will be certified. A certified vernal pool is defined



Source: John Bunnell

Northern gray treefrog

as one that occurs in a confined basin without a permanently flowing outlet, has habitat documented for one obligate or two facultative herptile (reptile and amphibian) species, maintains ponded water for at least two continuous months between March and September, and is free of fish populations throughout the year.

Floodplains

Areas naturally subject to flooding are called floodplains, or flood hazard areas (see Figure 10). Floodplains encompass a floodway, which is the portion of a floodplain subject to high velocities of moving water, and the adjacent flood fringe, which helps to hold and carry excess water during overflow of the normal stream channel. The 100-year floodplain is defined as the land area that will be inundated by the overflow of water resulting from a 100-year flood (a flood that has a 1% chance of occurring in any given year).

Although the terms "flood hazard area" and "100-year floodplain" denote similar concepts, NJDEP defines them in slightly different ways. New Jersey's regulations define the flood hazard area as the area inundated by a flood resulting from the 100-year discharge increased by 25%. This type of flood is called the "flood hazard area design flood," and it is the flood regulated by NJDEP.

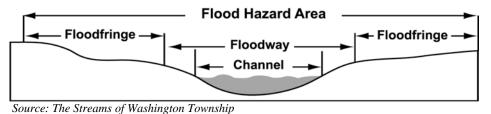
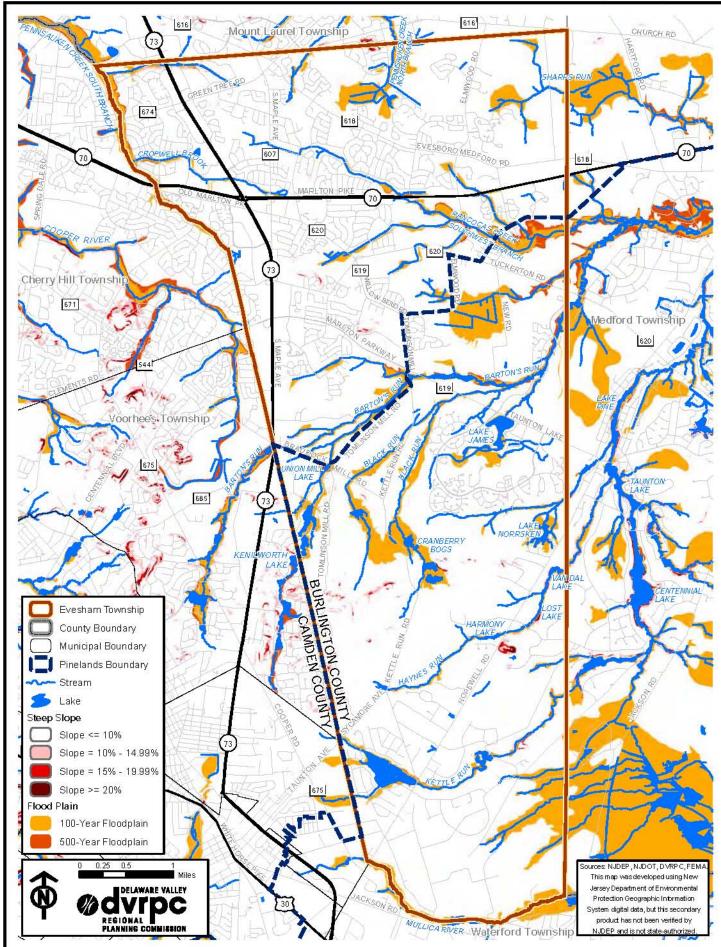


Figure 10: Parts of a Flood Hazard Area

Evesham Township

Map 8: Flood Hazard Areas and Steep Slopes



Floodplains require protection in order to prevent loss to residents, especially within the boundaries of the floodway. Equally important is the preservation of the environmentally sensitive aquatic communities that exist in floodplains. These communities are often the first link in the food chain of the aquatic ecosystem. In addition, floodplains remove and mitigate various pollutants because their vegetation removes excess chemical loads from the water and filters sediments. All efforts to keep development out of floodplains will help to preserve the flood-carrying capacity of streams and their water quality.

In New Jersey and throughout the country, building in areas subject to flooding is regulated to protect lives, property, and the environment. New Jersey regulates construction in the flood hazard area under the Flood Hazard Area Control Act, N.J.S.A. 58:16A-50 et seq., and its implementing rules at N.J.A.C. 7:13. Activities that are proposed to occur in a flood hazard area require a stream encroachment permit or a letter of non-applicability from the NJDEP. Additional information on floodplain activities is available from NJDEP and from its website under "Land Use." Additional information can also be found in Chapter 78, entitled "Flood Damage Prevention," of the Evesham Township Code.

New Jersey's flood hazard area maps are not available in digital form. Consequently, it is only possible to approximate the spatial extent of the flood hazard area in Evesham by using the Federal Emergency Management Agency's (FEMA's) 100-year floodplain maps. FEMA's maps show that 1937.13 acres (10.23%) of the township's land area fall within the 100-year floodplain (see *Table 10: Flood Hazard Acreage* below). Presumably, the flood hazard area would be slightly larger.²

Evesham's floodplain areas are located along most water bodies, with the largest floodplains surrounding the Cranberry Bogs east of Kettle Run Road, along an unnamed tributary south of Tuckerton Road, and near unnamed tributaries in the southeast corner of the township. Smaller streams may periodically flood, but the Federal Emergency Management Agency and NJDEP have not delineated these floodplains because the risk to property and human health is usually minor. See **Map 8: Flood Hazard Areas and Steep Slopes** and the narrative on **Flooding** in the Environmental Issues section of this document.

| Table 10: Flood Hazard Area Acreage | | | | |
|-------------------------------------|----------|--|--|--|
| Category | Acres | | | |
| 100-year floodplain | 1,937.13 | | | |
| 500-year floodplain | 114.58 | | | |

Source: Federal Emergency Management Agency (FEMA)

² Site plan and subdivision applications require detailed engineering studies that depict the boundaries of the flood hazard area at a large scale.

Surface Water Quality

Water quality standards are established by federal and state governments to ensure that water is suitable for its intended use. The federal Clean Water Act (P.L. 95-217) requires that wherever possible water-quality standards provide water suitable for fish, shellfish, and wildlife to thrive and reproduce and for people to swim and boat.

All waterbodies in New Jersey are classified by NJDEP as either freshwater (FW), pinelands water (PL), saline estuarine water (SE) or saline coastal water (SC). Freshwater is further broken down into freshwater that originates and is wholly within federal or state parks, forests, or fish and wildlife lands (FW1) and all other freshwater (FW2). The water quality for each of these groups must be able to support designated uses that are assigned to each waterbody classification (see *Surface Water Quality Standards N.J.A.C. 7:9B-1.12*). In addition to being classified as FW1 and FW2, fresh waterbodies are classified as trout-producing (TP), trout maintaining (TM) or nontrout waters (NT). Each of these classifications may also be subject to different water quality standards. Tributary streams that are not explicitly classified by the NJDEP take the classification of the river into which they flow.

Evesham contains both freshwater and Pinelands water streams. The streams that are part of the Cooper River and Pennsauken Creek drainage systems are classified as FW2–NT, meaning that they are freshwater streams that are not trout producing or trout maintaining. The remainder of the waterways in Evesham all begin in the Pinelands Management Area, and are therefore classified as Pinelands water (PL). See *Table 11* below.

| Streams | Classification |
|--------------------------------------|----------------|
| Cooper River | FW2-NT |
| Mullica River (above Basto) | PL |
| Pennsauken Creek | FW2-NT |
| Rancocas Creek SB (below Bobbys Run) | PL |
| Rancocas Creek SB SW Branch | PL |

Table 11: Water Quality Classifications of Streams in Evesham

Source: NJDEP, 2008 Integrated Water Report

According to NJDEP rules, FW2 (both trout maintaining and not) waters must provide for (1) the maintenance, migration and propagation of the natural and established biota; (2) primary and secondary contact recreation (i.e., swimming and fishing); (3) industrial and agricultural water supply; (4) public potable water supply after conventional filtration and disinfection; and (5) any other reasonable uses.

The determination of whether or not water quality is sufficient to meet a waterbody's designated use(s) is based on whether the waterbody is within established limits for certain surface water quality parameters. Some examples of surface water quality parameters include fecal coliform,

dissolved oxygen, pH, phosphorous, and toxic substances. NJDEP also evaluates water quality by examining the health of aquatic life in a stream.

New Jersey's Integrated Water Quality Monitoring and Assessment Report

The Federal Clean Water Act (Act) mandates that states submit biennial reports to the U.S. Environmental Protection Agency (USEPA) describing the quality of their waters. States must submit two reports: 1) the *Water Quality Inventory Report* or "305(b) Report," documenting the status of principal waters in terms of overall water quality and support of designated uses, and 2) a list of waterbodies that are not attaining water quality standards – the "303(d) List." States must also prioritize 303(d)-listed waterbodies for Total Maximum Daily Load (TMDL) analyses and identify those high priority waterbodies for which they anticipate establishing TMDLs in the next two years. See page 51 for a description of a TMDL.

Since 2002, NJDEP has integrated the 303(d) List and the 305(b) Report into a single report according to the USEPA's guidance. The most recent report – the draft 2008 *Integrated Water Quality Monitoring and Assessment Report*, released in August 2008 – places the state's waters on one of five "sublists." Sublists 1 and 2 contain waters that are attaining standards. Sublist 3 contains waters for which there is insufficient data to determine their status. Sublist 4 contains waters that do not attain water quality standards, but that meet one of the following three conditions: (1) a TMDL has been completed for the pollutant causing non-attainment; (2) other enforceable pollution control requirements are reasonably expected to result in conformance with the applicable water quality standards; or (3) non-attainment is caused by something other than a pollutant. Sublist 5 contains waters that do not attain their designated use and for which a TMDL is required. Sublist 5 is equivalent to the 303(d) List.

NJDEP reports the attainment/nonattainment of water quality standards required for achieving designated uses on a HUC-14 subwatershed basis. (See **Watersheds** section for a definition of a subwatershed.) **Map 6: Watersheds** shows the subwatersheds with their 14-digit Hydrologic Unit Code numbers (HUC-14). Rather than placing water quality monitoring stations and their associated stream segments on a sublist for an individual parameter, NJDEP identifies the designated uses applicable to each HUC-14 subwatershed (assessment unit) and assesses the status of attainment for each applicable designated use. Designated uses include:

- Aquatic life (general)
- Aquatic life $(trout)^3$
- Primary contact recreation
- Secondary contact recreation
- Drinking water supply
- Industrial water supply
- Agricultural water supply
- Shellfish harvesting⁴
- Fish consumption

³ None of the subwatersheds in Evesham Township were assessed for "Aquatic Life (trout)".

⁴ None of the subwatersheds in Evesham Township were assessed for "Shellfish."

The assessment unit is then placed on the appropriate sublist for each use. As shown in *Table 12* below, an assessment unit may be listed on one or more sublists depending on the results of the assessment (i.e., on Sublist 2 for drinking water, Sublist 3 for aquatic life, etc.). In order to determine whether or not an assessment unit supports a designated use, NJDEP has identified a suite of parameters that serve as the minimum data set associated with each designated use. An assessment unit can only be placed on Sublist 1 if the standards for all parameters associated with that use are assessed and attained for an individual HUC-14.

NJDEP based the assessment of entire HUC-14 watersheds on the results of one or more monitoring site(s) within the subwatershed. These results were extrapolated to represent all the waters within the entire HUC-14 boundary. In practice, the HUC-14 approach provides a conservative assessment since any impairment of any waterbody (stream, river, etc.) in a given HUC-14 subwatershed will result in that entire subwatershed being listed as impaired for that use. See *Table 12: 2008 Draft Integrated List of Waterbodies by Subwatershed, Evesham Township* for the status of each of Evesham's HUC-14 watersheds.

If one or more designated uses are assessed as "non-attainment" (Sublist 5), the pollutant causing the non-attainment status is identified on the "303(d) List of Impaired Waters with Priority Ranking." When the pollutant causing non-attainment is not known, the pollutant is listed as "pollutant unknown" or "toxic unknown." *Table 13: New Jersey's 303(d) Draft List of Impaired Waters with Priority Ranking* lists the non-attaining assessment units and their pollutants in Evesham Township. The ranking (low, medium, high) refers to the priority given a specific assessment unit when determining the schedule for a TMDL. High priority assessment units are those for which the State intends to establish a TMDL in the next two years.



Source: DVRPC

Country Farms Pond

| | Table 12: 2008 Draft Integrated List of Waterbodies by Subwatershed, Evesham Township | egrated List of | Waterbodies by | Subwatershed, | Evesham Town | nship | |
|---|---|---------------------------|----------------|-----------------------------|---------------------------------|-------------------------------|---------------------|
| Assessment Unit ID (Subwatershed) | Assessment Unit Name | Aquatic Life (general) | Recreation | Drinking Water Supply | Agricultural Water Supply | Industrial Water Supply | Fish Consumption |
| 02040202110010 | Cooper River NB (above Springdale Road) | Sublist 5 | Sublist 4A | Sublist 5 | Sublist 2 | Sublist 2 | Sublist 5 |
| 02040301160010 | Alquatka Branch | Sublist 3 | Sublist 3 | Sublist 3 | Sublist 3 | N/A | Sublist 3 |
| 02040301160020 | Mullica River (above Jackson Road) | Sublist 5 | Sublist 3 | Sublist 2 | Sublist 2 | N/A | Sublist 5 |
| 02040202100010 | Pennsauken Ck NB (above NJTPK) | Sublist 2 | Sublist 4A | Sublist 3 | Sublist 3 | Sublist 3 | Sublist 3 |
| 02040202100040 | Pennsauken Ck SB (above Rt 41) | Sublist 5 | Sublist 4A | Sublist 5 | Sublist 2 | Sublist 5 | Sublist 3 |
| 02040202060040 | Barton Run* (above Kettle Run Road) | Sublist 5 | Sublist 3 | Sublist 5 | Sublist 2 | Sublist 3 | Sublist 3 |
| 02040202060050 | Barton Run* (below Kettle Run Road) | Sublist 5 | Sublist 3 | Sublist 5 | Sublist 2 | N/A | Sublist 3 |
| 02040202060010 | Kettle Run (above Centennial Lake) | Sublist 5 | Sublist 3 | Sublist 2 | Sublist 3 | N/A | Sublist 3 |
| 02040202060020 | Lake Pine / Centennial Lake & tributaries | Sublist 3 | Sublist 3 | Sublist 3 | Sublist 3 | N/A | Sublist 3 |
| 02040202060080 | Rancocas Ck SW Branch (above Medford Br) | Sublist 5 | Sublist 5 | Sublist 5 | Sublist 2 | Sublist 2 | Sublist 3 |
| 02040202060100 | Rancocas Ck SW Branch (below Medford Br) | Sublist 5 | Sublist 4A | Sublist 5 | Sublist 2 | Sublist 2 | Sublist 5 |
| Source: NJDEP, Bure | Source: NJDEP, Bureau of Freshwater and Biological Monitoring | ring | | | | | |

* The historic name for Barton's Run is "Borton," as described in William R. Fair's book Waterways of Canden County: A Historical Gazetteer (Canden: Canden County Historical Society, 2002).

Key to Integrated Report Sublists

- There is sufficient data to assess all applicable designated uses for the waterbody and the assessment indicates full attainment for all designated uses. Sublist 1
- Waterbodies are placed on this Sublist when an assessment for an individual designated use is complete and results for that assessment indicate **full attainment but** other designated uses are unassessed, assessed as non-attaining or have an approved TMDL. (See p. 51 for a definition of a TMDL.) When all designated uses are assessed as fully attaining, these waterbodies will be moved to Sublist 1. Waterbodies are placed on this Sublist when the designated use assessment indicated **insufficient or no data** to assess the designated use. Sublist 2
 - Sublist 3
- A TMDL has been completed for the pollutant causing non-attainment. Sublist 4A
- Designated use assessment is complete and results for the assessment indicate non-attainment. Sublist 5

| Assessment Unit ID (subwatershed) | Assessment Unit Name | Parameter | Priority* |
|--|---|------------------------|-----------|
| | | Arsenic | М |
| | | DDD | М |
| 02040202110010-01 | Cooper River NB (above Springdale | DDE | М |
| 02040202110010-01 | Road) | DDT | М |
| | | Dissolved Oxygen | М |
| | | PCB | L |
| | | DDD | М |
| | | DDE | М |
| 02040301160020-01 | | DDT | М |
| | Mullica River (above Jackson Road) | Dissolved Oxygen | М |
| | | Mercury | М |
| | | PCB | L |
| | | pH | L |
| | | Arsenic | М |
| 02040202100040-01 | Depressulton Clr SD (shows Dt 41) | Dissolved Oxygen | М |
| | Pennsauken Ck SB (above Rt 41) | Phosphorus | Н |
| | | Total Suspended Solids | L |
| | | Arsenic | М |
| | | Dissolved Oxygen | М |
| 02040202060040-01 | Barton Run (above Kettle Run | pH | L |
|)2040202060040-01 | Road)** | Arsenic | М |
| | | Dissolved Oxygen | М |
| | 0.01 Kettle Run (shove Centennial Lake) | | L |
| 02040202060010-01 | Kettle Run (above Centennial Lake) | pH pH | L |
| | | Arsenic | М |
| | | Fecal Coliform/E. Coli | Н |
| 2040202060000 01 | Rancocas Ck SW Branch | Nitrate | М |
| 02040202060080-01 | (above Medford Br) | pH | L |
| | | Phosphorus | Н |
| | | Total Suspended Solids | L |
| | | Arsenic | M |
| | Rancocas Ck SW Branch | Dissolved Oxygen | M |
| 02040202060100-01 | | PCB | L |
| | (below Medford Br) | pH | L |
| | | Phosphorus | H |
| | | | |
| ^k H = High, M= Medium, L= Low | | | |

| TT 1 1 1 1 1 1 | | T · · · · · · · · · · · · · · · · · · · | ·/ D · ·/ D / · | 4 4 2 0 0 0 |
|------------------|----------------------|---|---------------------------|----------------|
| Table 13: New Jo | ersey's 303(d) Draft | List of Impaired Wat | ers with Priority Ranking | g, August 2008 |

** The historic name for Barton Run is "Borton's Run," as described in William R. Fair's book *Waterways of Camden County: A Historical Gazetteer* (Camden: Camden County Historical Society, 2002).

Source: NJDEP Bureau of Freshwater and Biological Monitoring

Water Quality Monitoring Networks

The determination of whether or not water quality is sufficient to meet an assessment unit's designated use(s) is based on testing results from various water quality monitoring networks. Across the state, NJDEP primarily relies on two water quality monitoring networks: the *Ambient Stream Monitoring Network (ASMN)* and the *Ambient Biomonitoring Network (AMNET)*. NJDEP runs the ASMN network in cooperation with the U.S. Geological Survey (USGS). This network contains 115 stations that monitor for nutrients (i.e. phosphorous and nitrogen), bacteria, dissolved oxygen, metals, sediments, chemical, and other parameters. AMNET, which is administered solely by NJDEP, evaluates the health of aquatic life as a biological indicator of water quality. This network includes 820 monitoring stations located throughout the state. Each station is sampled once every five years. The first round of sampling for all stations took place

between 1992 and 1996 and a second round occurred between 1997 and 2001. A third round of sampling took place between 2002 and 2006.

Ambient Biomonitoring Network

There are four AMNET stations in Evesham, which are sampled every 5 years. See *Table 14* below. NJDEP most recently sampled the Evesham sites in August 2006. Each AMNET site was tested for the diversity of the aquatic communities at that site – specifically, the benthic macroinvertebrates (bottom-dwelling insects, worms, mollusks, and crustaceans that are large enough to be seen by the naked eye). The numbers and types of species present are directly related to water quality. As the pollution level increases, more sensitive species disappear first, followed by others. As these species "drop out," the diversity of the community drops as well. Benthic macroinvertebrate sampling is simple and inexpensive, and offers a holistic indication of overall water quality. Sites can be classified as either non-impaired, moderately impaired, or severely impaired for aquatic life support.

Samples were taken in Evesham in July and August 2006. The NJDEP revised the classification system for the this round of AMNET samples. The new system divided the state into three geographical areas: High Gradient (above the Fall Line), Low Gradient (Coastal Plain excluding Pinelands), and Pinelands (the boundary of the Pinelands National Reserve plus a 5 kilometer buffer). The new classification system has several benefits. It takes into account that macroinvertebrate communities in New Jersey were shown to have statistically significant differences by geographic region. Additionally, it recognizes that Pinelands streams have low pH and conductivity, which do not resemble high quality streams in other portions of the state. For example, tea-colored streams in other areas might be an indication of poor water quality, but in the Pinelands this is simply reflective of the high iron content of the soil, as well as the tannins released by some forms of vegetation, such as cedars. Finally, the Pinelands Macroinvertebrate Index (PMI) has a finer resolution because it grades on a scale of excellent, good, fair and poor.

| Site ID | Station Name | Waterbody | Impairment Score |
|---------|-------------------------------|--------------------------------------|------------------|
| AN0162 | Elmwood Rd Next to S T P | Southwest Br Rancocas Ck | 29.71 |
| AN0167 | Hopewell Rd Out of Marlton Lk | Kettle Run | 42.09 |
| AN0165 | Braddock Mill Rd | UNT (Unnamed Tributary) to Black Run | 58.17 |
| AN0164 | Kettle Run Rd Pipe | Black Run | 76.61 |

Table 14: New Jersey AMNET Sampling Locations for Evesham Waterways

Source: NJDEP, Bureau of Freshwater and Biological Monitoring

Key for Table 14

| Pinelands Macroinvertebrate Index (PMI) Score | Biological Assessment |
|---|-----------------------|
| <34 | Poor |
| <56-34 | Fair |
| <63-56 | Good |
| ≥63 | Excellent |

Other Monitoring

Certain fish may contain toxic chemicals, such as PCBs, dioxins, or mercury, which accumulate in the tissues of aquatic wildlife. Chemical contaminants such as dioxin and PCBs are classified by the U.S. Environmental Protection Agency as probable cancer-causing substances in humans.

Elevated levels of mercury can pose health risks to the human nervous system. Infants, children, pregnant women, nursing mothers, and women of childbearing age are considered to be at higher risk from contaminants in fish than other members of the general public. Since 1982, NJDEP has been catching fish at numerous sampling stations throughout the state and testing for contaminant levels of PCB, Dioxin, and Mercury, adopting advisories to guide residents on safe consumption practices. Although the DEP has not issued any fish advisories for Evesham Township, it has issued advisories for fish in several other Burlington County water bodies, including Batsto Lake, Crystal Lake, Harrisville Lake, the Mullica River, Mirror Lake, Strawbridge Lake, and Wading River. In addition to these warnings, the DEP urges residents to follow the general and statewide fish consumption advisories as outlined by the NJDEP Division of Science, Research, and Technology (see sidebar to the right).

N.J. DEPARTMENT OF ENVIRONMENTAL PROTECTION FRESHWATER FISH ADVISORIES

Fishing provides enjoyable and relaxing recreation and many people like to eat the fish they catch. Fish are an excellent source of protein, minerals and vitamins, are low in fat and cholesterol, and play an important role in maintaining a healthy, well-balanced diet.

However, certain fish may contain toxic chemicals, such as polychlorinated biphenyls (PCBs), dioxins, and mercury, which accumulate in water and aquatic life. Chemical contaminants such as dioxin and PCBs are classified by the U.S. Environmental Protection Agency as probably cancer-causing substances in humans. Elevated levels of mercury can pose health risks to the human nervous system. Infants, children, pregnant women, nursing mothers, and women of childbearing age are considered to be at higher risk from contaminants in fish than other members of the general public. Since 1982, NJDEP catches fish at numerous sampling stations throughout the state and tests for contaminant levels, adopting advisories to guide residents on safe consumption practices.

In 2007, NJDEP issued specific freshwater fish advisories for waterbodies in Burlington County for: Black Crappie, Channel Catfish, Largemouth Bass, White Catfish, Brown Bullhead, Bluegill Sunfish, Common Carp, Yellow Perch, Chain Pickerel, and Pumpkinseed Sunfish. Statewide advisories for the following fish were also issued in 2007: Striped bass, Bluefish, American Eel and American Lobster. Recreational fishermen and women should regularly check for local fish advisories on NJDEP's Division of Science, Research and Technology web site: http://www.state.nj.us/dep/dsr/njmainfish.htm.50

Pinelands Commission Monitoring

The Pinelands Commission has been evaluating the ecological consequences of the Comprehensive Management Plan for the Pinelands National Reserve since the early 1990s. A study of the Mullica River Basin was the initial focus of the monitoring program. That study established that changes in stream vegetation, fish assemblages, and anuran (frog and toad) communities parallel increasing land-use intensity and degradation of water-quality. In 2001 Commission scientists conducted a similar study of the Rancocas Creek Basin, which was published as a report in 2003 (see **Sources** section).

The Rancocas study essentially confirmed the findings of the Mullica River study, although the stream vegetation communities (the percentage of non-Pinelands or disturbance-indicator species) could not be as certainly tied to land-use and water quality because of differences in the physiography between the two basins. However, fish and anuran assemblages did correlate well

with the gradient of water-quality conditions and with the percentage of altered land within the sub-basin.

Sites that were monitored for water quality in Evesham are shown in *Table 15* below. The parameters that were monitored were pH and specific conductance, the latter being a measure of the ability of water to conduct an electrical current. Changes in these two measures are associated with variations in other water quality parameters, such as increased nutrient and ion concentrations, and with changes in the composition of biological communities. The report states, "Pinelands stream sites with extensive upstream development tend to display higher pH and specific conductance values and higher concentrations of dissolved solids than those in basins with little altered land."

| | Per | centage Land | l Use | Med | Median Values | |
|--|---------------|---------------|---------------|-----|---------------|--|
| | Developed | Upland | Wetland | | Specific | |
| Site Name | Land | Agriculture | Agriculture | pН | Conductance | |
| Primary sites monitored June – November | 2001 | | | | | |
| Barton Run below Jennings Lake | 50.8 | 1.6 | 1.2 | 7.2 | 151 | |
| Black Run at Route 544 (1) | 6.8 | 1.5 | 2.6 | 4.1 | 60 | |
| Black Run below abandoned cranberry bog | 1.4 | 0.0 | 0.0 | 4.4 | 83 | |
| Black Run tributary at Kettle Run Road (1) | 1.7 | 1.9 | 1.6 | 4.3 | 64 | |
| | | | | | | |
| Kettle Run below Hopewell Road | 42.5 | 1.5 | 0.0 | 6.9 | 163 | |
| Supplemental sites monitored for a four-w | eek period dı | iring October | – November 20 | 001 | | |
| Barton Run below Jennings Lake | 50.8 | 1.6 | 1.2 | 6.7 | 161 | |
| Black Run at Route 544 (1) | 6.8 | 1.5 | 2.6 | 4.4 | 74 | |
| Black Run below abandoned cranberry bog | 1.4 | 0.0 | 0.0 | 4.3 | 96 | |
| Black Run tributary at Kettle Run Road (1) | 1.7 | 1.9 | 1.6 | 4.1 | 72 | |
| | | | | | | |
| Kettle Run below Hopewell Road | 42.5 | 1.5 | 0.0 | 6.5 | 122 | |
| (1) Intermittent Flow | | | | | | |

Table 15: Pinelands Water Quality Monitoring Sites in the Rancocas Creek Basin in Evesham Township

Source: Zampella et al. <u>The Rancocas Creek Basin: A report to the Pinelands Commission ...</u>

The median pH of 20 streams that drained basins with less than 10% altered lands (minimally disturbed) ranged from 3.8 to 4.8 over the entire Rancocas basin. In contrast, the pH of streams in the ten most heavily altered basins (where altered land ran from 40% to 56%) ranged from 6.1 to 7.2. Streams in Evesham fell into both categories.

For the minimally disturbed reference sites, specific conductance ranged from 28 to 83 μ Scm⁻¹. For the ten most heavily altered stream basins with 40% or more altered land cover, the median specific conductance ranged from 106 to 331 μ Scm⁻¹. Again, the measures were higher for streams in areas of Evesham with high levels of developed land cover (e.g., Barton Run below Jennings Lake and Kettle Run below Hopewell Road).

Black Run and Black Run tributary sites supported only native fish communities while non-native species were found at the more disturbed sites. Fish and anuran assemblages correlated well with the gradient of water-quality conditions and the percentage of altered land within the sub-basin.

Anuran communities were assessed using nighttime vocalization surveys. Some of the sites differed from those used for fish, and water quality monitoring and monitoring occurred in only June and July of 2001. In the Rancocas Creek Southwest Branch study basin, which included sites within Evesham Township, carpenter frogs were heard at only Black Run and at Kettle Run at Camp Kettle Run. The latter site had only one individual calling, but Black Run bog supported a large chorus of this species. Black Run is one of the few stream systems in this part of the Rancocas basin that has a median pH value of less than 4.5 and very little altered land in the study-basin.

Total Maximum Daily Loads

For each impaired waterway (waters on Sublist 5), the state is required by the USEPA to establish a Total Maximum Daily Load (TMDL). A TMDL quantifies the amount of a pollutant a waterbody can assimilate (its loading capacity) without violating water quality standards. A TMDL's purpose is to initiate a management approach or restoration plan based on identifying the sources of a pollutant and determining the percent reductions of the pollutant that must be achieved by each source. These sources can be point sources, such as sewage treatment plants or non-point sources, such as runoff from various types of residential, commercial, or agricultural lands. A TMDL goes through four stages; it is "proposed" in a report by NJDEP, "established" when NJDEP finalizes their report, "approved" by EPA Region 2, and "adopted" when NJDEP adopts it as an amendment to a water quality management plan.

In general, implementation of a TMDL relies on actions mandated by the Municipal Stormwater Management program, including the ordinances that municipalities are required to adopt under that permit (see **inset box** on page 53 for details of the Statewide Basic Requirements of this program). It also depends on voluntary improvements in land and runoff management of agricultural areas. A list of US Department of Agriculture and New Jersey Department of Agriculture programs that provide funding and technical assistance on relevant projects for farm landowners is included in **Appendix B: Federal and State Conservation Programs for Farmers**.

A TMDL determines the percentage of reduction needed in order for a stream segment to meet the water quality standard. Because of the extent of extrapolation required for this approach, NJDEP will perform more detailed testing to determine the actual cause, source and extent of impairment in the HUC-14 subwatershed before developing a TMDL or taking other regulatory action to address the impairment. The largest contributors to poor water quality are nonpoint and stormwater point sources. For example, during rain events, runoff from various land uses transports pollutants (such as fecal coliform from geese, farm animals, and domestic pets) into waterbodies. Nonpoint sources also include inputs from "illicit" sources such as failing sewage conveyance systems, sanitary sewer overflows, and failing or inappropriately located septic systems.

The State is in charge of prioritizing the 303(d)-listed waterbodies for Total Maximum Daily Load (TMDL) analyses and identifying those high priority waterbodies for which they anticipate establishing TMDLs in the next two years. The state prioritizes TMDLs for pathogens (such as fecal coliform, and phosphorus contamination) over benthic macroinvertebrates, and has prioritized TMDL development for six impairments in Evesham:

- Pennsauken Ck SB (above Rt 41)—Phosphorus
- Rancocas Creek SB (below Rt 38)—Pathogens
- Rancocas Creek SB (below Rt 38)—Phosphorus
- Rancocas Ck SW Branch (above Medford Br)—Pathogens
- Rancocas Ck SW Branch (above Medford Br)—Phosphorus
- Rancocas Ck SW Branch (below Medford Br)—Phosphorus

Need for Monitoring

Knowing the actual condition of streams and steam banks, and planning for their improvement, requires fuller surveys and more frequent monitoring than the state can provide. The state primarily monitors main channels in nontidal areas and only does biological assessments on a five-year cycle. Even that schedule is difficult for the State to achieve. Stream surveys by local organizations are needed, along with regular monitoring of water quality on all of a community's waterways. Because Evesham's Pinelands are studied and monitored by the Pinelands Commission science staff, there is more detail available on streams in the lower part of Evesham—those in the Rancocas and Mullica watersheds. However, streams in "upper" Evesham might benefit from local monitoring.

Causes of Water Quality Impairments

Stormwater Runoff

Stormwater runoff and other nonpoint source pollution (pollution coming from a wide variety of sources rather than from a single point such as a discharge pipe) have the largest effect on the water quality and channel health of streams in Evesham. These sources are also the most difficult to identify and remediate because they are diffuse, widespread, and cumulative in their effect. Known causes of non-point source pollution include septic system effluent, agricultural runoff, construction activities, and stormwater drainage. Most non-point source pollution in Evesham Township derives from stormwater drainage off paved surfaces such as streets, commercial/industrial areas, and residential sites (with and without detention basins), and from agricultural fields that lack adequate vegetative buffers.

In March 2003, the NJDEP issued a new Stormwater Management Rule, as required by the U.S. Environmental Protection Agency's Phase II Stormwater Management Program for Municipal Separate Stormwater Sewer Systems (MS4). The rule lays out guidance and requirements for management of and education about stormwater at the local level. It applies to all towns in New Jersey, all county road departments, and all public institutional facilities on large sites (such as hospitals and colleges). Beginning in 2004, every municipality was required to obtain a New Jersey Pollution Discharge Elimination System (NJPDES, pronounced "En-Jip-Dees")) general permit for the stormwater system and its discharges within municipal borders, which are considered to be owned and "operated" by the municipality.

Under the 2004 NJPDES permit, a town must meet certain specific requirements in planning, ordinance adoption, education, management of township facilities, and investigation of parts of the stormwater system. Fulfillment of these Statewide Basic Requirements is scheduled to occur over

the course of five years. All of the requirements are intended to reduce water pollution from stormwater runoff.

Table16: Stormwater Management Statewide Basic Requirements

Tier A Towns, Highway Agencies, and Institutions

- 1. Control post-construction stormwater management in new development and redevelopment through:
 - Adoption of a stormwater management plan in accordance with N.J.A.C. 7:8.
 - Adoption and implementation of a stormwater control ordinance in accordance with N.J.A.C. 7:8. This ordinance requires retention on site of 100% of preconstruction recharge, and use of low-impact design in stormwater facilities, among other features.
 - Ensuring compliance with Residential Site Improvement Standards for stormwater management. The RSIS is currently being revised to incorporate the low-impact design and other requirements of the stormwater control ordinance.
 - Ensuring long-term operation and maintenance of Best Management Practices on municipal property.
 - Requiring that new storm drain inlets meet new design standards.
- 2. Conduct local public education:
 - Distribute educational information (about stormwater requirements, nonpoint source pollution, and stewardship) annually to residents and businesses and conduct a yearly "event" (such as a booth with these messages at a community day).
 - Have all municipal storm drain inlets labeled with some type of "don't dump" message.
 - Distribute information annually regarding fertilizer/pesticide application, storage, disposal, and landscaping alternatives.
 - Distribute information annually regarding proper identification, handling, and disposal of wastes including pet waste and litter.
- 3. Control improper disposal of waste through improved yard waste collection and through adoption of ordinances (pet waste, litter, improper dumping, and wildlife feeding).
- 4. Control solids and floatables through increased street sweeping, retrofitting storm drain inlets during road repairs, and instituting programs for stormwater facility management, for roadside erosion control, and for outfall pipe scouring/erosion.
- 5. Improve maintenance yard operations, specifically for de-icing material storage, fueling operations, vehicle maintenance, and housekeeping operations.
- 6. Increase employee training about all of the above.

Source: NJDEP

Impervious Coverage

The volume of runoff that is carried to a stream also impacts stream channel condition. Increased volume usually results from increased impervious surface within a subwatershed. As an area becomes developed, more stormwater is directed to the streams from neighborhood storm drains, residential and commercial stormwater facilities, and road drainage. An increase in impervious coverage decreases groundwater recharge potential, which can lead to a decrease in stream base flow during the dry summer months. In general, scientists have found that levels of impervious cover of 10% or more within a subwatershed are directly linked to increased stormwater runoff, enlargement of stream channels, increased stream bank erosion, lower dry weather flows, higher stream temperatures, lower water quality, and declines in aquatic wildlife diversity. When impervious cover reaches 25% to 30%, streams can become severely degraded.

The effects of impervious cover can be minimized by reducing the requirements for road widths and parking, encouraging the use of impervious building materials, discouraging the destruction of stream buffers, and encouraging the use of better designs for stormwater management. Most New Jersey municipalities have specific limits on allowable impervious coverage per zoning category. Evesham Township currently has impervious coverage limits in its zoning districts, which vary by zoning district as well as by the permitted use. Some of these limits are rather high; for example, 55-65% of the lot is allowed to be covered in Commercial-1 (C-1) zones (depending on use). Other towns have adopted lower thresholds, and have provided higher allowances in exchange for lower-impact stormwater design. For example, a shopping center might be allowed a lower maximum impervious coverage, but could obtain a higher ratio in exchange for providing a green roof or pervious pavement in the parking area.

Inadequate Stream Buffers

The stream buffer is the region immediately adjacent to the banks of a stream that serves to limit the entrance of sediment, pollutants, and nutrients into the stream itself. Vegetated stream buffers are quite effective at filtering substances washing off the land. The buffer's vegetation traps sediment and can actually utilize (uptake) a percentage of the nutrients flowing from lawns and farm fields. When forested, a stream buffer promotes bank stability and serves as a major control of water temperature. The buffer region also serves as a green corridor for wildlife to move between larger forested habitat areas. Residents can use these greenways for recreation with the addition of trails, bikeways, and access points for fishing and canoe/kayak launching.



Source: Dr. Joseph Orlins

An example of heavy erosion of stream banks

The importance of a healthy, intact buffer zone (also referred to as a "riparian corridor") has been well documented scientifically over the past 20 years, especially for headwater streams. There is little agreement and much continuing research about the appropriate minimum width of a buffer. In literature on this issue (e.g. Honachefsky 2000), a recommended minimum buffer width of 100 feet is most common, with differing activities permitted in each of three zones within the buffer. Buffers of up to 300 feet are recommended for wildlife corridors and potential passive recreational use, such as walking trails .

The New Jersey Freshwater Wetlands Protection Act incorporates buffer requirements into its wetland protection regulations. The width of the "transition zone" extending beyond a wetland is

determined by the value of the wetland, based on its current use and on the documented presence/absence of threatened or endangered species. Municipalities may not establish buffers on wetlands that exceed those required by the state statute. However, the municipality can make certain that those limits are accurate through its review of the wetlands delineation process, and can also monitor use of the land within the transition area and take action against encroachments.

The U.S. Department of Agriculture and the New Jersey Department of Agriculture support various programs dedicated to stream buffer restoration, including the Conservation Reserve Program (CRP), administered by the USDA's Farm Service Agency (FSA), and the New Jersey version of this program which is known as CREP (Conservation Reserve Enhancement Program). This program is designed to help farmers reduce impairments from agricultural water runoff sources in an effort to improve water quality. The program compensates farmland owners for the loss of land being converted to a buffer or other habitat. It also funds or directly creates new buffers where they are absent. Programs such as the Environmental Quality Incentive Program (EQIP), administered by the Natural Resources Conservation Service (NRCS) of the USDA, encourage the environmentally conscious management of agricultural lands. The NRCS funds practices that address issues such as surface water quality, erosion, and fertilizer/pesticide runoff. These are all programs in which individual landowners volunteer to take part. Information about what vegetation is best for riparian buffers in different parts of New Jersey can be found on the Rutgers Cooperative Extension's website at:

http://njaes.rutgers.edu/njriparianforestbuffers/index.htm. See **Appendix B: Federal and State Conservation Programs for Farmers** for a listing of these programs.

It is particularly beneficial for farmers and property owners in Evesham to take advantage of the numerous state and federal programs that encourage agricultural best management practices (BMPs) and stream buffers because Evesham contains the headwaters of multiple streams. If the water quality in Evesham Township decreases because of excessive nutrients, siltation, or pollution, the damage will have much greater consequences because stream headwaters are particularly fragile ecosystems that can affect the ecology of the whole stream (See subsection about **Streams** in the **Surface Water Resources** section). The Pinelands Preservation Alliance suggests that townships adopt ordinances to improve water quality protection, including establishing stream and lake buffers, limiting fertilizer/pesticides, allowing cluster development, requiring water conservation landscaping by minimizing turf, requiring golf courses to practice integrated pest management, enforcing no-mow zones, encouraging form based zoning, and mandating Leadership in Energy and Environmental Design (LEED) Certification for new buildings.

Point Sources of Pollution

Point sources of pollution, which come from a single source or "point" such as an industrial discharge pipe, are regulated by NJDEP through the New Jersey Pollution Discharge Elimination System (NJPDES). New Jersey created NJPDES in response to the Federal Clean Water Act of 1972, which mandated that each state develop water quality standards and regulate the amount of pollution entering water bodies. The Act classified all water pollution into one of two categories: "point source" pollution and "nonpoint source" pollution (coming from many diffuse sources, such as through stormwater), but did not require states to regulate nonpoint sources until recently.

NJDEP, through the Division of Water Quality and the Bureau of Point Source Permitting, administers the NJPDES program (*N.J.A.C. 7:14A*). Under NJPDES, any facility discharging over 2,000 gallons per day (gpd) of domestic or industrial wastewater directly into surface water or groundwater (usually through a septic system) must apply for and obtain a permit for discharging. Water quality monitoring is also required. Rather than creating individually tailored permits for every facility, the Division of Water Quality uses scientific standards to create and issue general permits for different categories of dischargers. NJDEP enforces the terms of NJPDES permits by visiting discharging facilities and requiring facilities to conduct water quality, biological, and toxicological analyses, and thermal impact and cooling water assessments periodically.

Under the Open Public Records Act (OPRA) of 2002, a list of active NJPDES permits in Evesham is available through the New Jersey Environmental Management System. As of February 2009, ten NJPDES permits had been issued in Evesham. These are shown in *Table 17: Evesham NJPDES Permits* and depicted on **Map 14: Approved Sewer Service Area and NJPDES Permits**.

| | Facility Name | Effective Start Date | Expiration Date | Discharge Category Description | Document Status | Street Address |
|------------|-----------------------------------|----------------------------|--------------------|---|--------------------|-------------------------------|
| NJ0024031 | ELMWOOD STP | 2/1/2004 | 1/31/2009 | Sanitary Wastewater | Approved | 260 N ELMWOOD RD |
| NJ0024040 | WOODSTREAM STP | 11/1/2008 | 10/31/2013 | Sanitary Wastewater | Approved | BRANDYWINE DR |
| NJ0029203 | KINGS GRANT STP | 12/1/2003 | 5/31/2005 | Discharge to Groundwater | Expired | TOMLINSON MILL- TAUNTON RD |
| NJG0089842 | SUNOCO SERVICE STATION #4-6284 | 1/1/2009 | 12/31/2013 | General Permit GW Petro Prod Cleanup | Approved | RT 70 & OLD MARLTON PIKE |
| NJG0110108 | OWENS-CORNING FIBERGLAS CORP | 6/1/2007 | 5/31/2012 | Basic Industrial Stormwater GP-NJ0088315 (5G2) | Approved | KETTLE RUN RD |
| NJG0153451 | EVESHAM TWP | 9/1/2005 | 2/28/2009 | Tier A Municipal Stormwater General Permit | Approved | 984 TUCKERTON RD |
| NJG0157520 | ELMWOOD WTP | 6/1/2007 | 5/31/2012 | Basic Industrial Stormwater GP- NJ0088315 (5G2) | Approved | 260 N ELMWOOD RD |
| NJG0166014 | WOODSTREAM STP | 10/1/2006 | 5/31/2011 | Wastewater Beneficial Reuse (GP) | Approved | BRANDYWINE DR |
| NJG0171336 | ELLIS PROPERTY | 11/1/2008 | 5/31/2010 | General Remediation Clean UP (GP) | Approved | 150 SHARP ROAD |
| NJG0172278 | MONROE OFFICE PARK | 10/1/2008 | 9/30/2012 | Dental Facilities Onsite Wastewater Treatment System (GP) | Approved | 150 EVESBORO MEDFORD RD. |

Table 17: Evesham NJPDES Permits

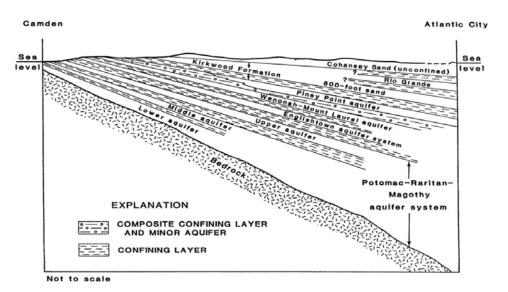
Source: NJDEP, NJ OPRA, Active Permit

Since the adoption of the federal Clean Water Act in 1972 and the implementation of the NJ Pollution Discharge Elimination System in subsequent years, water pollution from point sources has decreased drastically. However, as development has continued to spread through New Jersey, nonpoint source pollution has increased to the extent that it is the major source of water pollution today.

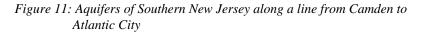
GROUNDWATER

The geology of the New Jersey Coastal Plain can be visualized as a tilted layer cake, with its "layers" or strata formed of gravels, sands, silts, and clays. The saturated gravel and sand layers, with their large pore spaces, are the aquifers from which water is drawn. The silt and clay layers, which impede the movement of water, are called confining beds.

A cross section across southern New Jersey from west to east would show that the layers are not horizontal but tilt downward toward the southeast, getting deeper as they cross the state toward the Atlantic Ocean (see Figure 11). Because of this tilting, each layer formation emerges on the land surface in a sequential manner. The deepest formations emerge on the surface near the Delaware River. Where a formation emerges is its "outcrop" area. The Potomac-Raritan-Magothy (PRM) formation, the deepest and most abundant aquifer, is a major water source for Inner Coastal Plain communities. Other aquifers on top of the PRM are the Englishtown, the Wenonah-Mount Laurel, and the Kirkwood-Cohansey. The Kirkwood-Cohansey is a formation composed of two thick layers, the Kirkwood (lower) and the Cohansey (upper) that overlie the older formations. It begins east of the inner/outer coastal plain divide.



Source: U.S. Geological Survey



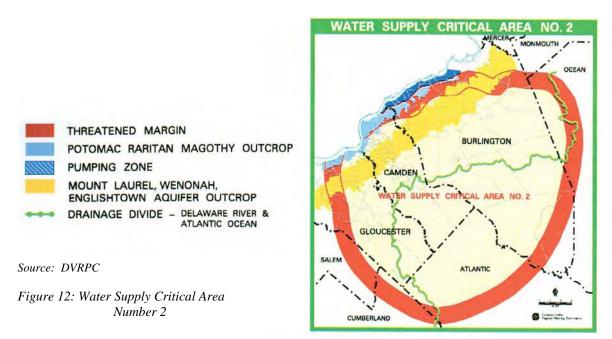
Aquifers

The majority of Evesham Township's public water is drawn from the Potomac-Raritan-Magothy Aquifer System, with additional water from the Wenonah-Mount Laurel aquifer. See **Map 9: Geologic Outcrops**. Private wells in the southern part of Evesham may tap the Kirkwood-Cohansey aquifer.

Potomac-Raritan-Magothy Aquifer System (PRM)

The PRM is a major source of drinking water to New Jersey residents from Burlington to Salem counties, as well as to communities in Delaware. This multiple aquifer system is a large series of formations that have been combined and described as a single unit because the individual formations – the Potomac group and the Raritan and Magothy formations – are lithologically indistinguishable from one another over large areas of the Coastal Plain. That is, they are composed of materials of like kind and size laid down by both an advancing and retreating sea across southern New Jersey and by deposits of material that came from the breakdown and erosion of the Appalachian and Catskill Mountains beginning in the Cretaceous Period (60 to 150 million years ago).

In southern New Jersey, three aquifers have been distinguished within the PRM system – designated as lower, middle, and upper, divided by two confining units or layers between the three water-bearing strata. The aquifers themselves are largely made up of sands and gravels, locally interbedded with silt and clay. The lower aquifer sits on the bedrock surface. Confining beds between the aquifers are composed primarily of very fine-grained silt and clay sediments that are less permeable and thus reduce the movement of water between the aquifers. They also help to slow the entry of any contaminants on the surface down into the groundwater.



Because of high usage, PRM aquifer water levels have declined. The water level drop became so serious that the New Jersey Department of Environmental Protection established Water Supply Critical Area #2 in 1986 (see Figure 12). All water supply companies within Critical Area #2 were given annual limits on water withdrawals in the PRM. Usage from the PRM was cut back by over 20% and no increases in pumping were allowed. Piping of treated Delaware River water filled the gap in much of the region. As shown in Figure 12, Evesham Township falls within Water Supply Critical Area #2.

There is increased concern that additional pumping from the aquifer in the borderline areas will necessitate the expansion of the Critical Area boundaries. Thus, water supply companies in Burlington and Salem counties have and will continue to have difficulty getting approvals from the New Jersey Department of Environmental Protection for any additional water allocations from the PRM.

The PRM does not outcrop in Evesham Township; rather it outcrops under and immediately beside the Delaware River in New Jersey and Pennsylvania. River water enters and recharges the lower and middle PRM aquifers. Because an outcrop is the area where the aquifer emerges on the land surface, preventing contamination of the land in outcrop areas is extremely important in order to maintain a safe drinking water supply (see sidebar on Private Drinking Wells below).

Wenonah-Mount Laurel Aquifer System

The Wenonah-Mount Laurel aquifer is composed of the Wenonah Formation and the Mount Laurel Sand Formation, both of late Cretaceous period. It is thickest in Burlington, Camden, Gloucester, and Salem counties, reaching 100 to 120 feet in width.

The Wenonah-Mount Laurel aquifer is affected by withdrawals from the Englishtown aquifer, which lies below it. As a result of Englishtown withdrawals, more Wenonah-Mount Laurel water leaks through the confining layer to the Englishtown aquifer. Reductions in the Potomac-Raritan-Magothy Aquifer System also negatively affect water levels in the Wenonah-Mount Laurel aquifer.

PRIVATE DRINKING WELLS

Private wells, supplying potable water, are not routinely monitored like public community water systems (public water) and public non-community wells. Beginning in 2002, the State of New Jersey, under the Private Well Testing Act, required that well water be tested for contaminants when properties are sold or leased. Prior to 2002, each county health department mandated what parameters were to be tested for real estate transactions.

See **Appendix C: Private Well Testing Act** for more information about private wells and drinking water.

Composite Confining Unit

A composite confining unit overlies the Wenonah-Mount Laurel aquifer. The Navesink Formation, Red Bank Sand, Tinton Sand, Hornerstown Sand, the Vincentown Formation, the Manasquan Formation, Shark River Marl, the Piney Point Formation and the basal clay of the Kirkwood Formation form this unit. These geologic formations, ranging in age from late Cretaceous to Miocene, are dominated by silty and clayey glauconitic quartz sands. Red Bank sand and the Vincentown and Piney Point formations are somewhat permeable and function as aquifers in some locales.

The Vincentown Formation

Outcroppings of this formation are irregular compared to the bands that are characteristic of the other formations described. Generally, the Vincentown is found approximately one hundred feet below the surface. Although it is primarily a confining bed, it is tapped in many places by domestic, industrial, and public wells. It is most productive as an aquifer at it thickest areas, which exceed 140 feet. In other areas the Vincentown formation ranges from 20 to 80 feet in thickness. Recharge is inter-formational from the Kirkwood.

Kirkwood-Cohansey Aquifer System

The Kirkwood-Cohansey aquifer system is one of the largest sources of groundwater in New Jersey. The Kirkwood Formation, along coastal areas, appears as thick clay beds, with interbedded zones of sand and gravel. The Cohansey Sand, also of Miocene age, is coarser grained than the underlying Kirkwood Formation. It contains minor amounts of pebbly sand and interbedded clay. Some local clay beds within the Cohansey Sand are relatively thick.

The surficial nature of the Kirkwood-Cohansey makes it vulnerable to contamination from various land uses. Water from this aquifer has a lower pH and contains elevated levels of iron and manganese. Radium and mercury have also been found in this water. Industrial chemicals, pesticides and agricultural chemicals used for crop production and residential landscaping, and products of septic tank effluent have all been found in water from the aquifer in various areas in southern New Jersey. Residents and township officials must take great care to prevent contamination on the land surface because toxins can easily enter the groundwater of this unconfined aquifer (lacking protective clay layers above it).

In Evesham, it is particularly important to protect groundwater because this aquifer feeds most of the more sensitive streams in the township. Additionally, many residents in the southern end of the township rely on groundwater for their drinking water. Once groundwater becomes contaminated, it is not only very difficult but also very costly to remediate. Therefore, the best alternative is to prevent contamination in the first place by limiting the potential for pesticides, fertilizers, road salt, motor oil, septic waste, and toxic chemicals to reach the groundwater. This can be done by regulating point and non-point pollution sources. See **Surface Water Quality** and **Causes of Water Quality Impairments.**

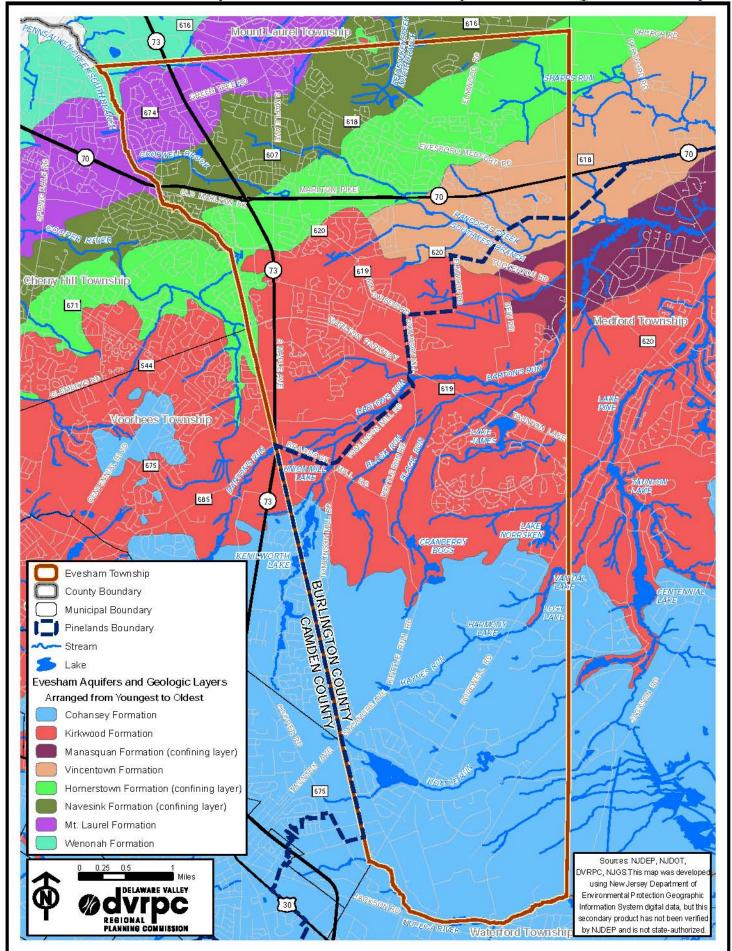
Groundwater Recharge

Recharge of groundwater is an important issue in southern New Jersey because of the dependence on aquifers for drinking water and agricultural use. Not all of the precipitation that falls to the earth replenishes the underlying aquifers. The amount of rainwater that actually enters an aquifer and reaches the saturated zone to become groundwater is a function of many factors, including the nature and structure of the aquifer itself, climatic conditions, the soil type, and the vegetation of an area.

The New Jersey Geological Survey has developed a methodology for evaluating land areas for their ability to transmit water to the subsurface, using precipitation records, soil surveys, and land use/land cover data. NJDEP has used this methodology to map and rank the groundwater recharge potential of land areas throughout the state. Recharge is measured as the amount of precipitation that will reach the water table in one year, expressed as inches per acre per year.

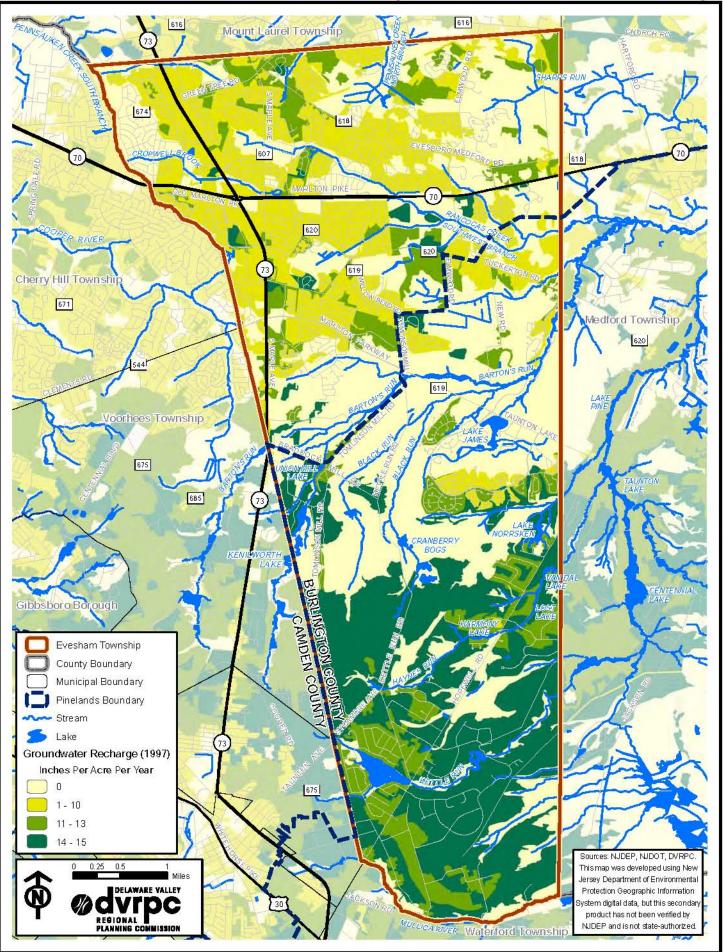
Half of the land in Evesham has groundwater recharge rates of over 5 inches per acre per year. Areas with recharge rates greater than 11 inches are found mostly in the southern half of the township, and constitute about 35% of Evesham's land. The areas in the northern portions of Evesham have low recharge rates because this is where most of the development is concentrated; recharge cannot occur in areas with impervious pavement. The northern areas of the town are also on top of a marl layer which precludes rapid infiltration. Evesham's lowest **Evesham Township**

Map 9: Geologic Outcrops



Evesham Township

Map 10: Groundwater Recharge



recharge rates are associated with the areas where there is a great deal of wetlands. See Map 10: Groundwater Recharge.

In general, large amounts of paving and impervious cover on high recharge lands will have the most detrimental impact, although these areas are also usually the places most suitable for building because they are well-drained. Conversely, these are regions where the dilution of substances from septic systems, such as nitrates, may require a larger land area because the soils are usually more porous. For example, minimum average lot sizes of two to four acres are often needed for proper nitrate dilution from septic systems in areas having ten or more inches per year of groundwater recharge. Some townships that depend entirely on well water and septic tanks require nitrate dilution analysis for every subdivision, no matter how small, to make sure that septic systems do not contaminate groundwater. Nitrate dilution analysis determines the minimum lot size needed for proper dilution of the nitrates generated by a typical septic system. The dilution is by rainfall through the soil and its effectiveness varies by soil type.

Water Supply Wells

There are eleven active public water supply wells in Evesham. Public water supply wells are listed in *Table 18: Public Water Supply Wells*. The wells pump water mainly from the Upper PRM aquifer, but also from the Lower PRM and Mount Laurel-Wenonah aquifers. All public wells in the area are shown on **Map 11: Public Water Supply Wells**.

| Well ID # | Original Owner | Aquifer | Top of Well Screen (ft) | Bottom of Well Screen (ft) |
|-----------|----------------|-------------------------------|-------------------------------|----------------------------------|
| 3106840 | Evesham MUA | Lower Potomac-Raritan-Magothy | 546.50 | 593.00 |
| 3106841 | Evesham MUA | Upper Potomac-Raritan-Magothy | 545.08 | 591.00 |
| 3149822 | Evesham MUA | Upper Potomac-Raritan-Magothy | 542.80 | 617.80 |
| 3144924 | Evesham MUA | Mount Laurel-Wenonah aquifer | 190.00 | 265.00 |
| 3148248 | Evesham MUA | Upper Potomac-Raritan-Magothy | 0.00 | 0.00 |
| 3105458 | Evesham MUA | Upper Potomac-Raritan-Magothy | 464.00 | 500.00 |
| 3107883 | Evesham MUA | Upper Potomac-Raritan-Magothy | 478.00 | 548.17 |
| 3109595 | Evesham MUA | Upper Potomac-Raritan-Magothy | 416.00 | 463.00 |
| 3107453 | Evesham MUA | Upper Potomac-Raritan-Magothy | 457.67 | 549.67 |
| 3120373 | Evesham MUA | Upper Potomac-Raritan-Magothy | 375.58 | 433.67 |
| 3114627 | Evesham MUA | Upper Potomac-Raritan-Magothy | 405.00 | 441.00 |

 Table 18: Public Water Supply Wells

Source: NJDEP

Public non-community wells are another part of a public water system. There are two types of non-community water systems, transient and non-transient, which indicate the type of populations who utilize them. A non-transient water system serves at least 25 of the same people daily at a minimum of six months per year, at places like schools, factories, and office parks. A transient non-community water system serves at least 25 people each day, but the population

changes each day. These systems are at such places as rest stops, gas stations, and restaurants. See *Table 19* below.

| Well ID # | Original Owner | Well Depth | |
|---------------|------------------------|------------|--|
| 0313300 | ARCHWAY UPPER SCHOOL | 180 | |
| 0313308 | YMCA CAMP MOORE | 77 | |
| 0313304 | LINK'S GOLF COURSE | 180 | |
| 0313310 | CAFE SOCIETY | 180 | |
| 0313307 | EVESHAM SKATING CENTER | 180 | |
| Source: NJDEP | | | |

Table 19: Public Non-Community Wells

Many residents in the Southern End of the Township have private wells, including those living in Little Mill, Marlton Lakes, Dock Road, and Mill Road. The exception is the Sanctuary development which has public water from the EMUA. All areas in the southern end of the township are on septic systems.

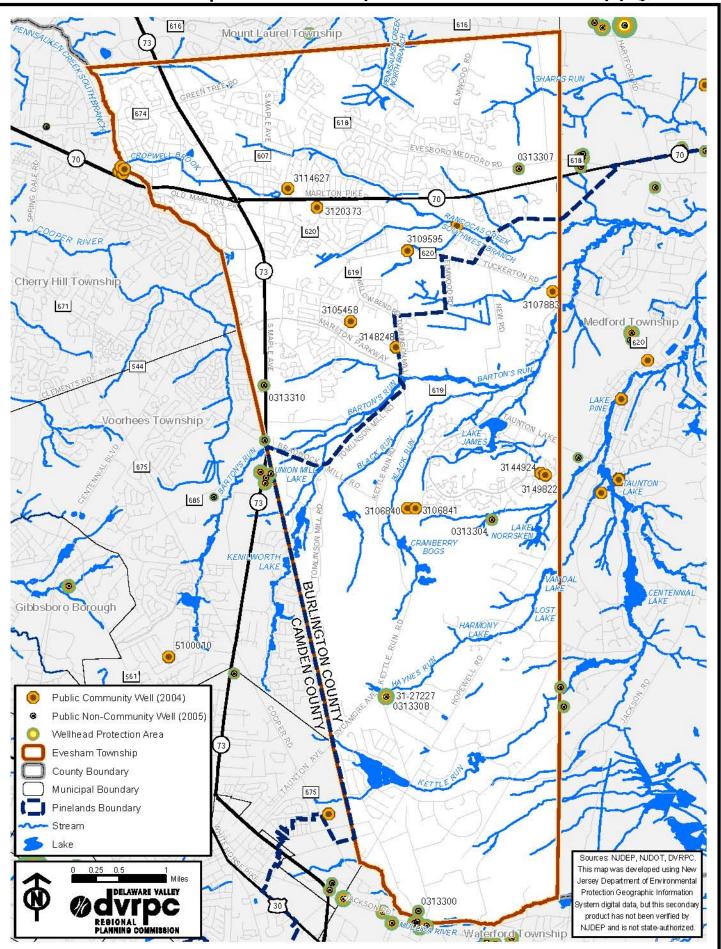


Source: DVRPC

Looking at the sky through the pines

Evesham Township

Map 11: Public Water Supply Wells





BIOLOGICAL RESOURCES

When a community protects wildlife and habitat, it also protects biodiversity, which enables many species, including humans, to thrive and live healthy lives. Biodiversity refers to the variety of genetic material within a species population, the variety of species (plants, animals, microorganisms) within a habitat, and the variety of ecosystems within a given region. Biodiversity facilitates adaptation and evolution, improving a species' chance of survival as the environment changes. A diversity of plant and animal species is also necessary to maintain healthy human environments, working landscapes, and productive ecosystems. Lower organisms, many not well known, contribute to nutrient cycling, decomposition of organic matter, soil rehabilitation, pest and disease regulation, pollination, and water filtering. Once biodiversity declines, it is extremely hard for an ecosystem to recover or replace species.

Evesham contains numerous types of natural habitats, all of which are important for maintaining biodiversity. Wetlands, which support plants that require constantly saturated soils, are the most abundant type of natural habitat in Evesham. Upland forests make up most of the remainder of major habitats present in Evesham, and brushlands and scrublands are also present. The following sections identify and describe in more detail the plant and animal communities that inhabit these ecosystems within Evesham.

NATURAL VEGETATION

An area's vegetation is dependent on many factors, the most important of which are climate and soils. The region has a cool, temperate climate with rainfall averaging 48.25 inches per year. See the **Climate** section for a detailed description of Evesham's variable climate. Evesham's variety of hydric and non-hydric soils support diverse populations of trees, crops, and wetland vegetation. See the **Soils** section for a detailed description of Evesham's soils.

Evesham's natural vegetation types, along with human-influenced types of land cover, have been tabulated and mapped by NJDEP's 2002 land cover analysis. This is the most recently available remotely sensed data that shows vegetative cover. The designation of a particular land cover as a vegetation type is based on definitions provided by the Anderson Land Use Classification System, created by the U.S. Geologic Survey. See *Table 20: Evesham Township Natural Vegetation* and **Map 12: Natural Vegetation**.

It is generally believed that the vegetation found in the Pinelands today developed within the past 12,000 to 10,000 years. The New Jersey Pine Barrens ecosystem is home to approximately 800 species of flowering plants and 25 species of ferns. Among them are various types of wildflowers, as well as some carnivorous plants, such as pitcher plants and sundews. The forests usually have three levels: groundcover (made up of mosses, lichen, grasses, ferns, and small shrubs, such as low blueberry, sweet pepperbush, bayberry, scrub oak, and highbush blueberry), the understory, and a canopy (trees such as pitch pine, post oak, red maple, American holly, Atlantic white cedar, and sour gum). Trees that are common in the upland areas of the Pinelands include chestnuts, pitch pines, short-leaf pines, and oaks (such as black, scarlet, blackjack, white, and post). Vegetation common in the bog/swamp areas includes: Atlantic white cedar, pitch pine,

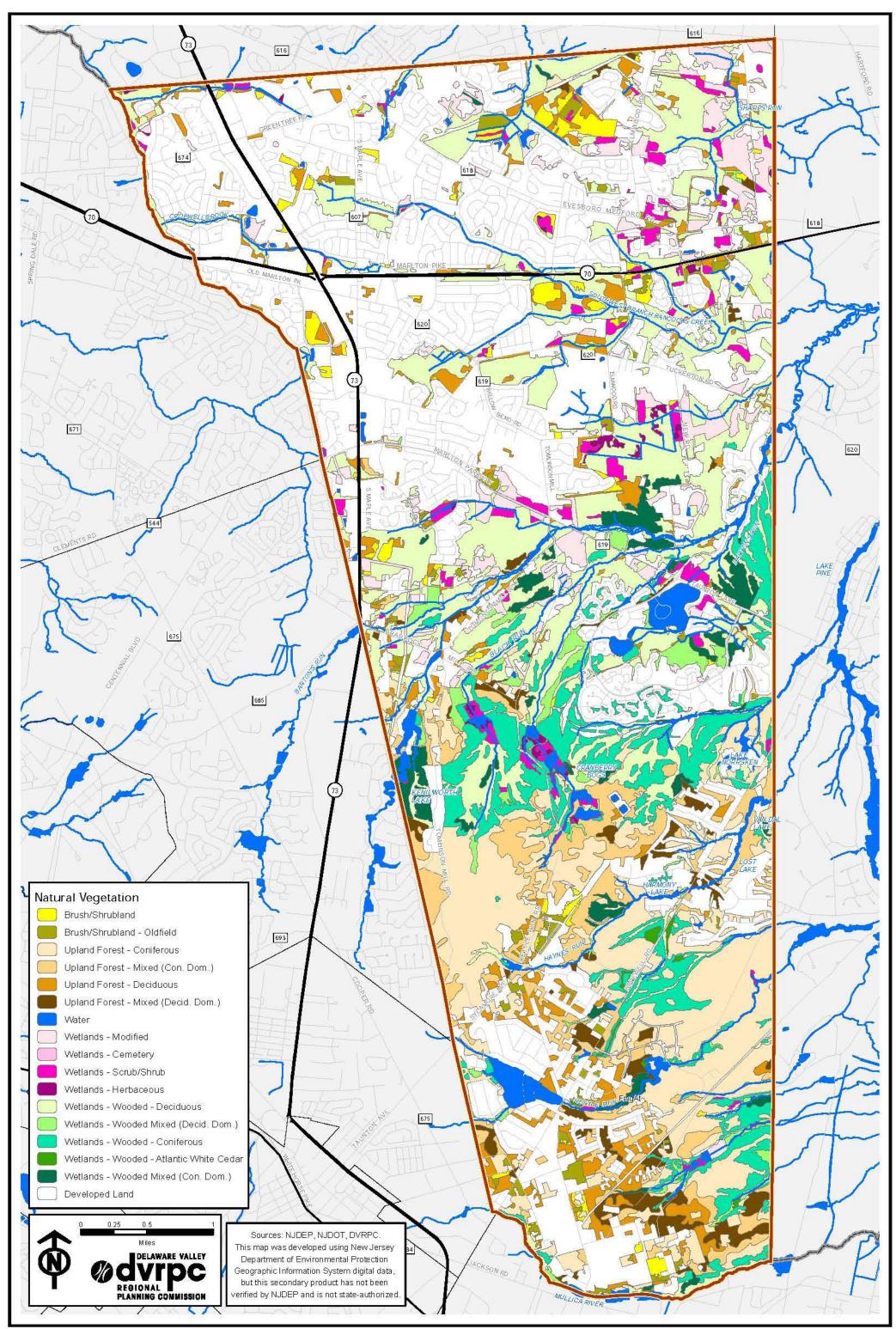
red maple, black gum, swamp magnolia, and gray birch. See **Appendix D: Streamside Plants Documented in Pineland Areas of Evesham Township.**

| TYPE OF VEGETATION | ACRES | PERCENT TOWNSHIP AREA |
|--|------------|-----------------------------|
| Wetlands | 5717.10 | 30.20% |
| DECIDUOUS WOODED WETLANDS | 3,073.28 | 30.20% |
| CONIFEROUS WOODED WETLANDS | 1,031.88 | 16.23% |
| AGRICULTURAL WETLANDS (MODIFIED) | 497.97 | 5.45% |
| MIXED WOODED WETLANDS (CONIFEROUS DOM.) | 327.06 | 2.63% |
| MIXED WOODED WETLANDS (DECIDUOUS DOM.) | 260.76 | 1.73% |
| DECIDUOUS SCRUB/SHRUB WETLANDS | 162.25 | 1.38% |
| FORMER AGRICULTURAL WETLAND (BECOMING SHRUBBY, NOT | | |
| BUILT-UP) | 80.85 | 0.86% |
| MANAGED WETLAND IN MAINTAINED LAWN GREENSPACE | 74.48 | 0.43% |
| HERBACEOUS WETLANDS | 70.83 | 0.39% |
| DISTURBED WETLANDS (MODIFIED) | 31.75 | 0.37% |
| MIXED SCRUB/SHRUB WETLANDS (DECIDUOUS DOM.) | 30.24 | 0.17% |
| MANAGED WETLAND IN BUILT-UP MAINTAINED REC AREA | 27.56 | 0.16% |
| ATLANTIC WHITE CEDAR WETLANDS | 26.10 | 0.15% |
| MIXED SCRUB/SHRUB WETLANDS (CONIFEROUS DOM.) | 22.08 | 0.14% |
| CONIFEROUS SCRUB/SHRUB WETLANDS | 17.91 | 0.12% |
| Forest | 3,876.77 | 20.48% |
| CONIFEROUS FOREST (>50% CROWN CLOSURE) | 1,923.88 | 10.16% |
| MIXED FOREST (>50% CONIFEROUS WITH >50% CROWN CLOSURE) | 799.99 | 4.23% |
| DECIDUOUS FOREST (>50% CROWN CLOSURE) | 561.69 | 2.97% |
| MIXED FOREST (>50% DECIDUOUS WITH >50% CROWN CLOSURE) | 288.96 | 1.53% |
| DECIDUOUS FOREST (10-50% CROWN CLOSURE) | 130.64 | 0.69% |
| CONIFEROUS FOREST (10-50% CROWN CLOSURE) | 124.00 | 0.66% |
| MIXED FOREST (>50% DECIDUOUS WITH 10-50% CROWN CLOSURE) | 26.84 | 0.14% |
| MIXED FOREST (>50% CONIFEROUS WITH 10-50% CROWN CLOSURE) | 20.76 | 0.11% |
| Brush/Shrubland | 1,151.18 | 6.08% |
| CROPLAND AND PASTURELAND | 700.15 | 3.70% |
| OLD FIELD (< 25% BRUSH COVERED) | 190.68 | 1.01% |
| DECIDUOUS BRUSH/SHRUBLAND | 135.70 | 0.72% |
| MIXED DECIDUOUS/CONIFEROUS BRUSH/SHRUBLAND | 93.77 | 0.50% |
| CONIFEROUS BRUSH/SHRUBLAND | 30.89 | 0.16% |
| Lakes | 291.05 | 1.54% |
| ARTIFICIAL LAKES | 291.05 | 1.54% |
| TOTAL | 11,054.01* | 58.39% |

Table 20: Evesham Township Natural Vegetation

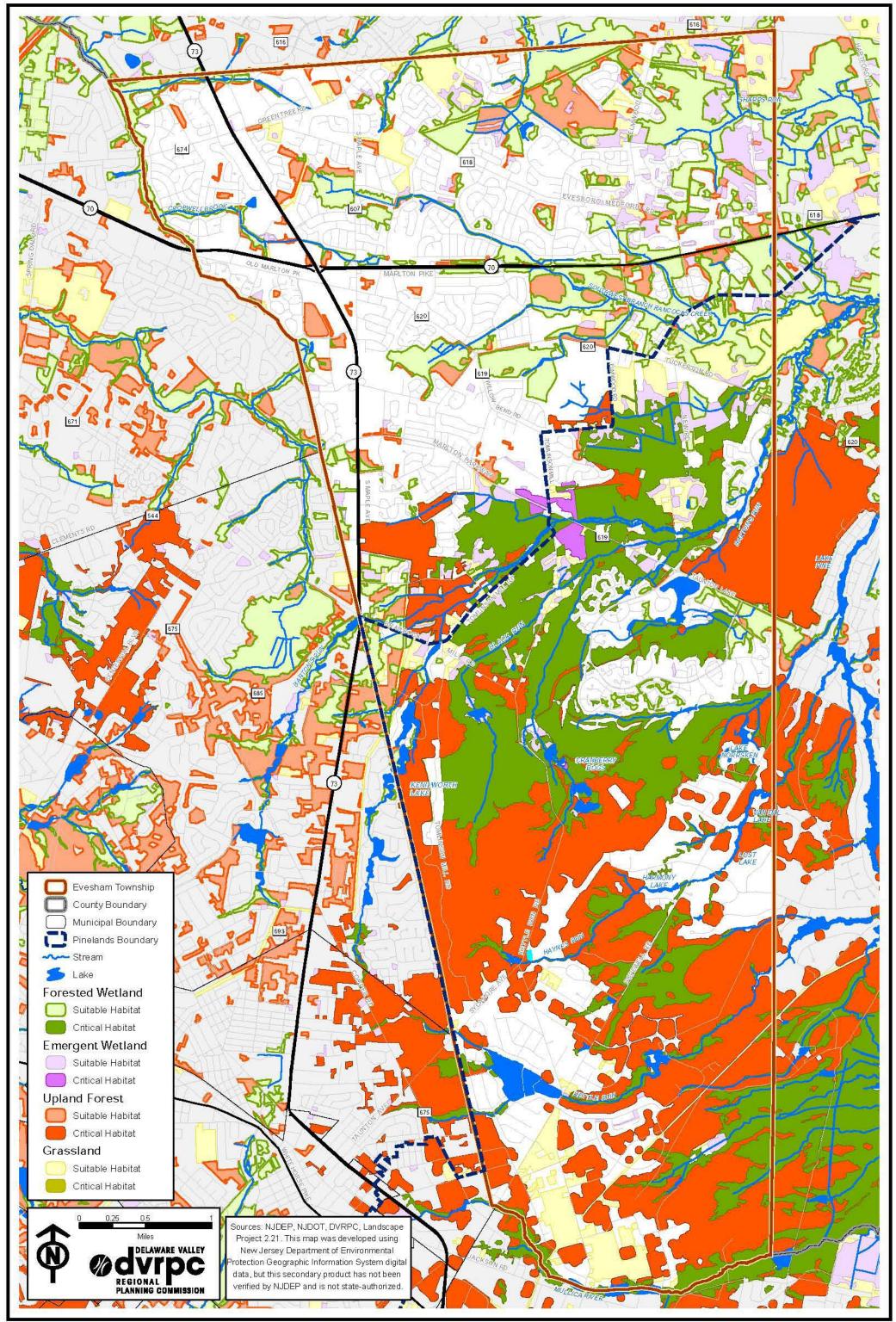
Source: NJDEP (2002 Land Cover)

Note: Total acres of vegetation is not equivalent to total township area.



Evesham Township

Map 12: Natural Vegetation



Evesham Township

Map 13: Landscape Project Priority Habitats

Wetlands

Wetlands are a critical ecological resource, supporting both terrestrial and aquatic animals and boasting biological productivities far greater than those found on dry land. Wetlands play a vital role in maintaining water quality by cleaning surface and ground waters. The ecological importance of wetlands, however, has not always been appreciated. For over three centuries people drained, dredged, filled and leveled wetlands to make room for development and agriculture. Although the pace of wetland destruction has slowed markedly in the past three decades, human activities have destroyed approximately 115 million of the original 221 million acres of wetlands in the United States since the beginning of European settlement.

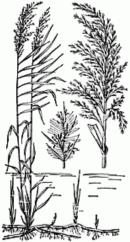
Most wetlands in Evesham are found in association with major streams and their tributaries, including Barton Run, Black Run, Kettle Run, Pennsauken Creek, and Sharps Creek. Wetlands are dominant in the central portion of Evesham, where Barton Run and its tributaries are located. Wetlands provide high-quality animal and plant habitats, purify surface and groundwater, and create picturesque landscapes that add to the quality of life for area residents. Evesham's most abundant wetlands are deciduous wooded wetlands and coniferous wooded wetlands. All are listed in *Table 18*.

Deciduous wooded wetlands (sometimes referred to as forested wetlands) occupy 3,073.28 acres of Evesham Township and support mixed hardwoods that flourish at low elevations. Some common trees in the area's deciduous wooded wetlands are red maple, black tupelo, ash, black willow, American beech, swamp white oak, willow oak, southern red oak, and sweetgum. Similar to deciduous wooded wetlands are deciduous-dominated mixed wooded wetlands, occupying 260.76 acres of Evesham. Vegetation in such wetlands is composed of greater than 50% but less than 75% deciduous species. Deciduous and mixed deciduous wooded wetlands are found along nearly all stream corridors in Evesham.

Coniferous and coniferous-dominated wetlands are the second most common type of wetland found in Evesham, occupying about 1,358.94 acres combined. These closed-canopy wetlands support species such as the loblolly pine, pond pine, Atlantic white cedar, and red maple.

Other types of wetlands found in Evesham include scrub/shrub, Atlantic white cedar, and herbaceous. Scrub/shrub wetlands consist of woody species less than 20 feet tall. These wetlands may are usually in early successional stages and will later become shrub-dominated wetlands or those dominated by canopy species. Atlantic white cedar wetlands are found primarily in southern New Jersey and consist of Atlantic white cedars and other trees such as red maple, and shrubs such as blueberry.

Herbaceous wetlands cover less than 0.37%% of Evesham Township. Herbaceous wetlands may include plants such as Jack-in-the-pulpit, jewelweed, ferns, rice cutgrass, reed canary grass, pond lily, tearthumb, arrow-leafed tearthumb, and



Source: www.agroportal.ru

Figure 13: Phragmites

The invasive species Phragmites crowds out native vegetation. broadleaf cattail. Herbaceous wetlands may be dominated by *Phragmites*, a reed that colonizes easily and pushes into wetland areas from adjoining dryer land, growing through underground shoots that make it difficult to eradicate (see Figure 13). As it spreads, it tends to trap silt and gradually raise the land level, converting the habitat to one that is dryer. This conversion, plus its manner of growth, enables *Phragmites* to push out other wetland species of plants. Phragmites does not provide good habitat for wildlife and tends to become a monoculture, so it is considered an invasive species.

Modified wetlands are areas that have been altered by human activities and do not support natural wetland vegetation, but which do show signs of soil saturation on aerial infrared surveys. Agricultural wetlands, described in some detail in the Surface Water section, occupy 497.97 acres of land that is now under cultivation. This figure may be larger because not all modified agricultural wetlands show well on aerial infrared photos. Other modified wetlands encompass former agricultural wetlands, disturbed wetlands and wetlands that occur in maintained greenspaces such as open lawns, golf courses, and storm water swales.

Upland Forests

Upland areas are those locations without water at or near the soil surface. About 22.89% of Evesham is composed of upland forests. Much of the area's original upland forests have been cleared and converted to development. The remaining upland forests are primarily located in the southern half of the township.

Upland forests are the third most abundant general land cover type in Evesham after urban land use and wetlands. Approximately 4,333.04 acres of Evesham is upland forest, the vast majority of which is coniferous forest. These forests are mostly made up of successional, or pioneer, plants – like Virginia pine, scrub pine, and pitch pine – which may eventually be overgrown by dominant deciduous trees, such as ash, birch, oak, and hickory—or may remain as the dominant population in Evesham's Pinelands environment.



Source: Science Office, New Jersey Pinelands Commission

Pinus rigida (Pitch Pine)

The upland forests of the Pinelands are dominated by pitch pines, short-leaf pines, and several species of oaks.

The understory is composed of various shrubs, such as scrub oak, black huckleberry, lowbush blueberry, and mountain laurel. The ground is also covered by lichens, mosses, bracken ferns, bearberry, and teaberry.

Grasslands and Agricultural Lands

NJDEP defines grassland habitat as brushland, shrubland or old fields that were cleared or disturbed at one time and then abandoned. Following abandonment, old fields are overgrown by perennial herbs and grasses. These pioneer plants remain the dominant species for 3 to 20 years. Later, woody plants take over. This habitat is visible especially along wood edges, roadsides, and in landscapes where mowing is infrequent and where woody plants are not yet the dominant vegetation.

According to 2002 NJDEP land cover data, only about six% of Evesham's land cover consists of brushland, shrubland or old fields. Old fields are sections of farmland that have become idle and have transitioned to land suitable for grassland and brushland species habitat. Patches of these lands are scattered throughout Evesham, and are often found adjacent to agricultural lands and upland forests.

LANDSCAPE PROJECT PRIORITY HABITATS

The Landscape Project, developed by the Endangered and Nongame Species Program of the NJDEP Division of Fish & Wildlife, documents the value of various types of habitats within New Jersey. It categorizes these habitats into one of five groups according to their importance (five being the highest). Ranks three through five are considered "critical" habitats that possess two exceptional conditions: (a) a documented occurrence of one or more species included on either a federal or state endangered or threatened species list, and (b) a sufficient amount of habitat type to sustain these species. These habitats are collectively known as "critical habitat." Rank 2 habitats have one or more occurrences of at least one "state species of special concern," and Rank 1 habitat is deemed suitable for species that are included on the state or federal threatened and endangered species lists but for which there are no documented occurrences or sightings. Rank 2 and 1 habitats are labeled "suitable habitats." It is important to preserve both levels of habitat in order to maintain the diversity of species that still exists in the area.

The Landscape Project identifies both "critical" and "suitable" habitat in Evesham. The rankings in Evesham are primarily the result of habitat being either "critical" or "suitable" for rare bird species, such as the red-shouldered hawk or the barred owl, or for endangered reptiles and amphibians, such as the Pine Barrens treefrog. See *Table 21* below and **Map 13: Landscape Project Priority Habitats**.



Pink Lady Slipper

Courtesy of John Volpa

| Category | Rank | Area (Acres) | |
|----------------------|----------------------|--------------|--|
| Upland Fo | Upland Forest | | |
| | Critical Habitat (4) | 5,511.65 | |
| | Critical Habitat (3) | 902.32 | |
| | Suitable Habitat (2) | 2,226.70 | |
| | Suitable Habitat (1) | 0.00 | |
| Forested V | Vetlands | 4,949.44 | |
| | Critical Habitat (4) | 1,744.99 | |
| | Critical Habitat (3) | 1,072.15 | |
| | Suitable Habitat (2) | 2,132.29 | |
| Suitable Habitat (1) | | 0.00 | |
| Emergent | Wetlands | 745.97 | |
| | Critical Habitat (4) | 0.00 | |
| | Critical Habitat (3) | 57.14 | |
| | Suitable Habitat (2) | 688.83 | |
| | Suitable Habitat (1) | 0.00 | |
| Grassland | s | 916.37 | |
| | Critical Habitat (4) | 0.00 | |
| | Critical Habitat (3) | 0.73 | |
| | Suitable Habitat (2) | 873.34 | |
| Suitable Habitat (1) | | 0.00 | |
| Total Hab | 15,252.45 | | |

Table 21: Landscape Project Habitat Rankings – Acreage in Evesham

Source: NJDEP

Key to Table 21

| Rank | Combined Category | Explanation |
|------|----------------------|--|
| 5 | Critical habitat | Documented occurrence of one or more species included on the federal endangered or threatened species list <u>and</u> a sufficient amount of habitat type to sustain these species |
| 4 | Critical habitat | Documented occurrence of one or more species included on the state endangered species list <u>and</u> a sufficient amount of habitat type to sustain these species |
| 3 | Critical habitat | Documented occurrence of one or more species included on the state threatened species list <u>and</u> a sufficient amount of habitat type to sustain these species |
| 2 | Suitable habitat | One or more occurrences of at least one "state species of special concern" <u>and</u> a sufficient amount of habitat type to sustain these species |
| 1 | Suitable habitat | Habitat deemed suitable for species that are included on the federal or state threatened and endangered species lists but for which there are no documented occurrences or sightings <u>and</u> a sufficient amount of habitat type to sustain these species |

Landscape Project Data on Upland Forest Habitat

The Landscape Project ranks about 6,413.97 acres in Evesham as "critical" upland forest habitat, and nearly 2,226.70 acres as "suitable" upland forest habitat. Upland forest habitat is found primarily in the southern half of the township. Upland forests are home to rare species such as

timber rattlesnakes, barred owls, northern pine snakes, Pine Barrens treefrogs, red-shouldered hawks, and red-headed woodpeckers, and to the species of special concern such as eastern box turtles, eastern king snakes, great blue herons, wood thrushes, and brown thrashers.

Landscape Project Data on Emergent Wetland Habitat

The Landscape Project divides wetland habitats into two types – emergent and forested wetlands. Emergent wetlands are marshy areas characterized by low-growing shrubs and herbaceous (non-woody) plants in standing water. About 688.83 acres in Evesham are identified as emergent wetlands habitat and are ranked at the "suitable" level. No emergent wetlands in the township are classified as "critical." Small patches of emergent wetland habitat are found throughout the township, mainly along waterways and adjacent to forested wetlands. Animal species that can be found in these wetland habitats include turtles, fish, mollusks, crustaceans, and insects. Emergent wetlands are also important habitats for migratory waterfowl and passerines (smaller perching birds, such as migrating flycatchers and thrushes). In Evesham Township in particular, this habitat is suitable for carpenter frogs, Fowler's toads, great blue herons, and Pine Barrens treefrogs.

Landscape Project Data on Forested Wetland Habitat

Evesham's forested wetlands occupy 4,949.44 acres of which 2,919.14 acres are ranked as critical. "Critical" forested wetlands in Evesham are located primarily in the central portion of the township. "Suitable" forested wetland habitat supports wildlife along the other waterways in the township. Forested wetlands support species such as migratory and nesting warblers, many of which are species of special concern. They can also be home to various rare amphibians (frogs and salamanders). In Evesham Township, forested wetlands are critical or suitable for barred owls, brown thrashers, carpenter frogs, eastern king snakes, Fowler's toads, great blue herons, Pine Barrens treefrogs, timber rattlesnakes, and wood thrushes.

Landscape Project Data on Grassland-Species Habitat

The Landscape Project designates nearly all of Evesham's remaining habitat as "suitable" or "critical" grassland-species habitat. Less than 1 acre is ranked as "critical" grassland-species habitat, though there are 873.34 acres of "Suitable" habitat. Grassland-dependent species (mostly birds) are the most threatened group of species in New Jersey, primarily because the most common form of habitat used by these species, agricultural fields, is the most threatened habitat in the state due to development pressure as well as to changed agricultural practices.

Examples of grassland-dependent species that use grassland habitat for nesting or feeding include the vesper sparrow and some species of butterflies and moths. Evesham's designated grasslands provide critical or suitable habitat for eastern box turtles and northern pine snakes.

NEW JERSEY PINELANDS STUDIES

The NJDEP Landscape Project data is based on sightings of endangered species on parcels of land that are over 25 acres in size. The Landscape Project methodology for ranking habitat patches works well where patch sizes are relatively small or discontinuous, but it is less suitable to the New Jersey Pinelands, where there are large areas of contiguous habitat. The New Jersey Pinelands Commission, which is responsible for administering the **Pinelands Comprehensive** Management Plan (CMP), undertook an ecological-integrity assessment of the Pinelands to provide a more detailed analysis of habitats. The assessment's purpose was to evaluate



Source: DVRPC

Grassy areas with pine woods, on the Aerohaven site

the ecological status of the entire 938,173-acre (379,827-hectare) Pinelands Area and to identify the areas that are most intact and undisturbed – that have the highest ecological integrity.

In order to evaluate ecological integrity, the Pinelands Commission looked at three factors: landscape integrity, wetlands integrity, and aquatic integrity. In addition to the data presented in the full report, published in 2008, the Pinelands Commission also developed a report entitled *Sub-regional Resource Protection Plan for Southern Medford/Evesham Townships*, which was released in 2006. This report is a more local plan that looks specifically at the Pinelands areas of Evesham and Medford townships. It documents ecological integrity, although it uses a different methodology, and devises a number of actions for protection of significant landscape habitats.

Landscape Integrity

Landscape integrity is a measure of the extent of intact Pinelands habitat in an area. Pinelands habitat includes upland forests, water, and wetlands, with the exception of managed wetlands and wetland agriculture. For the *Sub-regional Plan*, The Pinelands Commission study scientists determined which lands were "altered" based on 2000 DVRPC Land Use/Land Cover data. They included all developed land and upland agricultural land as "altered." Remaining land was subdivided into grid "cells" and the study then used Geographic Information Software to compute the distance of each cell of habitat to the nearest altered land. Land farthest from altered land was given a value of 10, while the land closest to the altered land was given a value of 1.

Wetlands Integrity

Wetland integrity is a measure of the percentage of intact habitat in a wetland-drainage unit that is neither developed nor upland agriculture. A wetland-drainage unit is defined as a discrete area of wetlands and the adjacent uplands that contribute surface water and groundwater to the wetlands. The Pinelands Commission study for the *Sub-regional Plan* used a process similar to the landscape integrity analysis for the Pinelands as a whole to calculate watershed integrity, except in this case, the study scientists computed the straight line distance from a "wetlands" or "water" cell to altered land. Again, the ten percent of habitat farthest from altered land was given a value of ten, while the ten percent that was closest to the altered land was given a value of one.

Watershed Integrity

Aquatic integrity has been shown to be a function of the percentage of land, within the boundaries of a subwatershed, that is neither developed nor in agriculture. In general, water quality and biological communities decline as the level of altered land increases within a subwatershed. Dissolved solids and pH both rise as altered land increases. The Pinelands study for the *Sub-regional Plan* computed the sum of the area of developed and upland agricultural land in each drainage subbasin or subwatershed and then divided this number by the total area of each sub-basin. This was then used to classify the subwatersheds into three categories: least altered (<10% altered), altered (10-30% altered), and most altered (>30% altered). In the *Sub-regional Plan*, this approach was used to characterize the 104 sub-basins within the Pinelands in Evesham and Medford

Pinelands Commission Conclusions Related to Evesham Township

Based on the Landscape, Wetlands, and Watershed Integrity analyses, plus additional rare plant and animal sighting data, three areas in the Evesham-Medford study were found to have particularly high resource value. One area is in eastern Medford Township. In Evesham, the southeastern portion of the township connecting to Medford is the second area. The Black Run drainage area and lands to the south of it is the third region. All three regions scored high in the integrity studies and all are deemed most important for preservation because of the biological communities that they support.

The *Sub-regional Resource Protection Plan* also looked at issues pertaining to land use in both Evesham and Medford, including population figures, infrastructure, zoning, township open space programs, and development pressures. The last were found to be high. The Study also laid out recommended Protection Strategies that could be used to protect these areas. These include changes in zoning, transfers between "sending" and "receiving" areas, clustering, direct acquisition, increased stewardship, and tax incentives. To date (March 2009) Medford Township has adopted the *Sub-regional Plan*. Evesham has not yet done so.

Other Pinelands Commission Studies

The Pinelands Commission has undertaken extensive scientific testing over the last 40 years. In the early 1990s, the Commission launched its long-term environmental monitoring program. The Pinelands Commission has released several reports about the watersheds within the Pinelands using the results of the long-term environmental monitoring program. Two of these reports – those on the Rancocas Creek Basin and the Mullica River Basin – are relevant to Evesham Township. They provide information about water quality, stream vegetation, fish assemblages, and anuran (frog and toad) assemblages. The data from these reports show that when there are changes in land use intensity and water quality, there are also corresponding changes in the composition of stream vegetation, fish assemblages, and anuran communities.

One of the Pineland Commission's current projects is the Kirkwood-Cohansey Project. In 2001, the New Jersey legislature directed the Pinelands Commission to prepare an assessment of how to meet future water-supply needs while protecting the Kirkwood-Cohansey aquifer. The legislation authorized \$5.5 million for the Commission to undertake the this study in cooperation with NJDEP, Rutgers University, the U.S. Fish & Wildlife Service, and the U.S. Geological Survey. The project involves analyzing hydrology, species and community indicators, ecological-process indicators, landscape models, and build-out and water-demand.

There are two major research questions being addressed by the current phase of the Kirkwood-Cohansey study. The first is to determine what the effects of groundwater diversions from the aquifer are on stream flows and wetland water levels. The second question asks what the probable ecological effects are on aquatic and wetland communities of induced stream-flow and groundwater-level changes.

ANIMAL COMMUNITIES

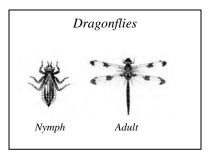
Although no comprehensive inventory of the different animal species within New Jersey, Burlington County, or Evesham exists, there are records of sightings, biological studies of range, environmental impact assessments, and evaluations of endangered and threatened status. Evesham, however, is luckier than most communities because the New Jersey Pinelands are an extensively studied ecosystem. As a result, the descriptions of locally occurring animals are often more comprehensive here than in other areas. For example, according to the Pinelands Commission, 39 species of mammals, 299 birds, 59 reptile and amphibian species and 91 fish species have been identified as occurring within the Pinelands. This means that it is possible that many of these species occur in the southern half of Evesham, which is in the Pinelands Management Area. Using federal, state, scientific, and nonprofit sources, it is possible to identify and describe known and possible animals of Evesham.

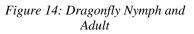
See Appendix E: Vertebrate Animals Known or Probable in Evesham Township.

Invertebrates

Invertebrates are the basis of a healthy environment and are part of every food chain – either as food for amphibians and fish, or as a part of nutrient cycling systems that create and maintain fertile soils. Invertebrates consist of organisms lacking vertebrae, including insects (beetles, butterflies, moths, dragonflies, ants, termites, bees, wasps, flies, and others), arachnids (spiders, ticks, and mites), crustaceans (crayfish, microscopic copepods), mollusks (mussels, clams, snails, and slugs), and worms.

Macroinvertebrates are invertebrates that are visible to the naked eye but smaller than 50 millimeters. Benthic (bottom dwelling) macroinvertebrate communities provide a basis for ecological monitoring and are relatively simple to collect





The nymph is a common macroinvertebrate found in southern New Jersey's waterways

from shallow stream bottoms. These communities consist largely of the juvenile stages of many insects, such as dragonflies and mayflies, as well as mollusks, crustaceans, and worms.

Monitoring for diverse assemblages of macroinvertebrates reveals the effect of pollutants over a long period of time. The NJDEP Ambient Biomonitoring Network (AMNET) surveys streams for macroinvertebrate communities, which indicate certain levels of water quality, as was discussed in the **Surface Water Quality** section of this document.

There are nine endangered invertebrate species (two beetle species, four butterfly species, and three mussel species) and eight threatened invertebrate species (three butterfly species and five mussel species) in the State of New Jersey. In Evesham, the triangle floater, a freshwater mussel, is listed as a threatened species.

Vertebrates

Vertebrates are less numerous than invertebrates, but their larger size makes them much more visible, and thus better studied and recorded. Fish species are fairly well documented, as are mammals. Many species of birds both migrate and nest in Evesham, using the wetlands and other natural habitats to rest and feed. New Jersey is located in the Atlantic Flyway, a bird migration route that parallels the Atlantic coast east of the Appalachian mountains on the North American continent. Birds favor this path because there is abundant food located along the north-south route. Because New Jersey is located approximately half way between the North Pole and the equator, it is an important stopover site for many migrating bird species.

Mammals

Mammals appear to be abundant because they tend to be larger and live in habitats also ideal for human development. There are over 80 mammal species in New Jersey, of which nine are listed by the state as endangered. Some common mammals found in Evesham include cottontail rabbits, eastern gray squirrels, skunks, raccoons, opossums, and white-tailed deer.

Management of white-tailed deer is an issue in New Jersey. Deer often come into conflict with humans in suburban and farm areas. According to the U.S. Department of Agriculture, deer cause more damage to agricultural crops than any other vertebrate wildlife species. Farmers in densely human-populated areas appear to be the most affected. Additionally, deer can devastate the understory of forests through overgrazing, destroying the growth of seedlings and young trees. Finally, as most motorists are aware, collisions between deer and automobiles frequently result in serious damage.

Controlling deer numbers has become increasingly difficult in New Jersey, primarily because suburban landscaping provides year-round food, which supports population growth. The principal method of culling the population – hunting – is often not feasible in suburban environments.

To minimize human-deer conflicts, the New Jersey Agricultural Experiment Station recommends both lethal and nonlethal deer management options for community-based deer management programs. For example, municipalities can extend the hunting season, issue depredation permits to private landowners, engage in sharp shooting, and employ traps and euthanasia to reduce deer numbers. Alternatively, communities and private landowners can choose to apply nonlethal, although more costly, deer management strategies such as installing reflectors and reducing speed limits on rural roads to decrease deer-vehicle collisions, modifying habitat by planting unappealing plants on commercial and residential properties, using taste-based and odor-based repellents, and employing traps and translocation techniques.



Courtesy of Mike Baird

Red-shouldered Hawk

Birds

There are between 350 and 500 bird species in New Jersey, which is an exceptional number given the state's small size. New Jersey is an important location for migratory birds flying south for the winter. Not only is the state an important "rest stop" for birds migrating to warmer climates in Central and South America, but the New Jersey Atlantic Coast and the Delaware Bay are major parts of the Eastern Flyway (established migratory air route) in North America.

Common birds in Burlington include geese, ducks, vultures, woodpeckers, doves, swallows, crows, grackles, jays, robins, starlings, wrens, cardinals, finches, sparrows, and some hawks. Wild turkeys are becoming

increasingly common in South Jersey, and wild turkey hunting is popular. The red-shouldered hawk, an endangered bird species; the Cooper's hawk, a threatened bird species; and other rare and endangered species have been sighted in Evesham. According to the Landscape Project, Evesham contains suitable habitat for a variety of predatory birds including hawks, falcons, and eagles.

Fishes

When European settlers arrived in present-day Burlington County, they encountered American Indians who regularly fished along the inland streams and gathered shellfish in the Delaware River. Due to the unintended consequences of urban development, industrial advancement, and mechanized agriculture, the amount and diversity of aquatic life has decreased dramatically throughout most of New Jersey.

The New Jersey Division of Fish and Wildlife, under the Bureau of Freshwater Fisheries, monitors and actively aids the propagation, protection, and management of the state's freshwater fisheries. The bureau raises several million fish for stocking in suitable waterbodies, and conducts research and management surveys. Evesham Township's freshwater streams may contain sunfish, shiner, pickerel, pumpkinseed, eastern mudminnow, common carp, largemouth bass, perch, darter, crappie, and the American eel. Other fish species are documented for Evesham in the "Annotated Checklist and Distribution of New Jersey Freshwater Fishes" by Rudolf G. Arndt. See **Sources of Information** and **Appendix E: Vertebrate Animals Known or Probable in Evesham Township**. Pineland species have been documented by the Pinelands Commission at five sites in Evesham. See **Pinelands Commission Studies** subsection in **Water Quality** section.

Endangered Vertebrates

According to the Natural Heritage Database and the Landscape Project, a number of rare wildlife species have been sighted in Evesham. Brief descriptions, provided by the New Jersey Fish and Wildlife Service, of some of the township's endangered and threatened species and their preferred habitat follow.

The bald eagle (*Haliaeetus leucocephalus*) is a type of raptor, which people often call a "bird of prey." Bald eagles are incredibly large; they can have a wingspan of between 7 and 8 feet when they are mature. Although they have mottled plumage when they are young, by the time they reach four years old they begin to develop the characteristic white head and tail, as well as the brown body feathers. Bald eagles are found in forested areas near water, as their primary diet consists of fish. In New Jersey they can be found near the Delaware River, the Delaware

FEDERAL ENDANGERED SPECIES ACT*

An "Endangered" species is in danger of extinction throughout all or a significant portion of its range.

A "Threatened" species is one that is likely to become endangered in the near future.

NEW JERSEY ENDANGERED SPECIES ACT**

An "Endangered" species is in danger of immediate extinction within the state due to one of several factors: loss or degradation of habitat, over-exploitation, predation, competition, disease, or environmental pollution.

A "Threatened" species is one that may become endangered if environment conditions continue to deteriorate. It is vulnerable due to one of several factors: small population size, restricted range, narrow habitat affinities, or significant population decline.

A species of "Special Concern" is one that warrants special attention because of the evidence of population decline, environmental deterioration, or habitat modification that would result in becoming Threatened. Special Concern status also extends to species whose population size is unknown or unstudied.

Bay, and the tributaries associated with these bodies of water. When nesting, the eagles choose a tall tree that is taller than the surrounding trees. Sometimes they also choose a lone tree in an open field. The bald eagle population declined in the United States as a result of shooting,

^{*} Definitions adapted from U.S. Fish and Wildlife Service, "Listing a Species and Threatened or Endangered: Section 4 of the Endangered Species Act." Washington, DC: February 2001.

^{**} Definitions adapted from N.J. Division of Fish, Game, and Wildlife, Endangered and Nongame Species Program, "Status Definition." Trenton, NJ: April 2002.

poisoning, and the pesticide DDT. Although the bald eagle is still listed as a state endangered species, it has made a dramatic recovery in New Jersey. When Congress passed the Endangered and Nongame Species Conservation Act in 1973, there was just one nesting pair of bald eagles in New Jersey. Today there are nearly 60 nesting pairs of eagles in the state. In Evesham, the Bald Eagle may be seen foraging in open areas, especially near water.

The red-shouldered hawk (*Bueto lineatus*) is a soaring hawk about as big as a crow. The hawk requires mature wet woods such as riparian forests for breeding and mixed woodlands near old growth forests containing standing water for nesting. Red-shouldered hawks prefer a closed canopy of tall trees with an open sub-canopy and variable amounts of understory shrubs and seedlings. In southern New Jersey, these hawks are found in vast and contiguous freshwater wetlands, especially hardwood or mixed wood/cedar swamps containing maple, black gum, Sassafras, magnolia, and Atlantic white cedar. The red-shouldered hawk avoids nesting near residences, roads, and development. Habitat loss and declines in population in the Northeast have resulted in the listing of this species as endangered in New Jersey, threatened in New York, and of special concern in Connecticut.

The Pine Barrens treefrog (*Hyla andersonii*) has many unique identifying characteristics—a nasal, honking "quonk-quonk" call, vibrant coloration, a tiny inch and a half long body, and an appetite for mosquitoes. They are also found in a specific type of habitat—sandy, acidic and mucky soils that offer dense shrubs, heavy ground cover, and shallow ponds, bogs and ditches for breeding needs. The Pine Barrens treefrog was first described in New Jersey and, in the state, occurs only in what is now known as the Pinelands. Recognized in New Jersey as an endangered species since 1979, the status of the Pine Barrens treefrog has been upgraded to "threatened" due to being locally abundant in some areas of New Jersey where this treefrog is known to occur.

The barred owl (Strix varia) is a large fluffy-looking owl with brown barring on the upper breast and brown streaking on the lower breast and belly. The throat is white and the round head lacks ear tufts, while the facial disk is gravish-white with a brown outline. The large facial disk funnels sounds towards the owl's proportionally gigantic ears, providing it with extraordinary hearing for detecting minute noises, such as the rustling of mice in the dark. Unlike all other eastern owls excluding the barn owl, the eyes of the barred owl are dark brown. The hooked bill is buff yellow. The feet and toes are feathered and the talons are dark brownish-black. Sexes are similar in plumage and, although there is much overlap, females may be larger than males. Juveniles resemble adults. Barred owls fly with slow, moth-like wing beats that are interspersed with glides. In flight, the head appears large and the wings are broad and rounded. Soft feathers and serrated



Source: www.dnr.state.wi.us Barred Owl

edges on the outer wing feathers minimize noise, enabling these and all other owls to fly silently—an advantage that enables them to surprise their prey.

The Cooper's hawk (*Accipiter cooperii*) is a member of the Accipiter family – woodland hawks that prey on smaller birds – and is especially adapted to fly through dense cover while chasing prey. In southern New Jersey, Cooper's hawks breed in remote wooded wetlands dominated by red maple or black gum. Adjacent upland pine or mixed oak/pine forests usually provide a buffer for nesting hawks. These hawks generally nest in sub-climax forests composed of trees 30 years or older, creating a closed canopy. On average, a hawk will place the nest more than a third of a mile away from the nearest human inhabitant. While other raptor species were threatened due to hunting practices, Cooper's hawk populations were not threatened until widespread suburbanization. Additionally, the pesticide DDT impaired many bird species' reproduction and contributed to declining populations from the 1950s to 1970s. Populations began to recover due to the nationwide ban of DDT in 1972, coupled with the reforestation of old fields throughout New Jersey. The hawk was listed as endangered in 1974 and downgraded to threatened in 1999 on the state list. The loss of large, contiguous forests remains a threat to this species and warrants the continued protection of Cooper's hawk nesting habitats.

Timber rattlesnake

The timber rattlesnake (*Crotalus horridus*) is the only rattlesnake in New Jersey. It has a strongly triangular head and a large, heavy body. The head is unmarked, and the tail is black. The body is often yellow or brown with dark crossbands, but occasionally the dark pigment is so wide that the snake looks almost entirely black. The snake is venomous. In the Pine Barrens, the rattlesnake is found in scattered populations in the swamps and pine-oak forests, where it dens along riverbeds. These reptiles were once found throughout the state but habitat loss, illegal collecting, road-side mortality, and unjustified killing have contributed to declines in rattlesnake numbers in New Jersey.

In 1998, a scientist from the College of New Jersey discovered a timber rattlesnake – an endangered species in New Jersey – near Kettle Run Lake on the Evesham-Medford border. After implanting the snake with a radio-transmitter, the snake was tracked back to its hibernation den, which was located on land scheduled to become The Sanctuary housing development. The land was approved for approximately 250 single-family dwelling units on 1.0 acre lots.

A protracted legal battle ensued, in which the Pinelands Preservation Alliance, the New Jersey Audubon Society, and the Natural Resources Defense Council challenged the development. It was argued that the development should not proceed because one of the rules in the Pinelands Comprehensive Management Plan states that no development can be approved unless it avoids irreversibly damaging habitats that are critical to the survival of threatened or endangered species.

Eventually, in a court-mediated settlement agreement, the Pinelands Commission allowed the developer to build the majority of the homes that had been planned. Part of the agreement was that the developer had to install five culverts and 2.7 kilometers of fences to guide the snakes away from the developed areas and to an area of preserved land when they came out of hibernation each year.

In 2001, the Pinelands Commission and the New Jersey Division of Fish and Wildlife's Endangered and Nongame Species Program initiated a timber rattlesnake monitoring program in

the area with the partially constructed residential development. The study's aim was to locate undocumented hibernacula, assess how the movement of individual snakes changed before and after the construction of the fences, and determine whether the fences and culverts effectively direct snakes away from the development and towards the forested areas. The study concluded that the fences were ineffective for that particular purpose; as they did not prevent any of the transmitter-equipped snakes from entering the constructed portions of the development.

See Appendix E: Vertebrate Animals Known or Probable in Evesham Township and Appendix F: Threatened and Endangered Species in Evesham Township, and Appendix G: New Jersey Endangered and Threatened Species.



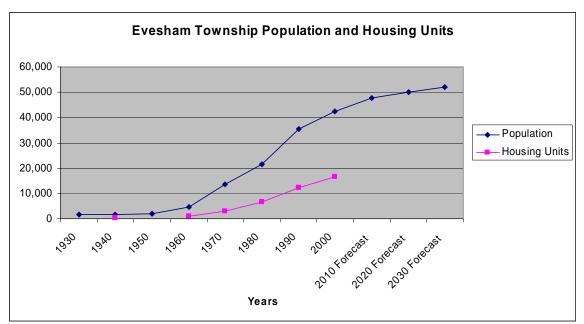
Courtesy of NJ Pinelands Commission

Timber Rattlesnake

THE BUILT ENVIRONMENT

POPULATION AND HOUSING

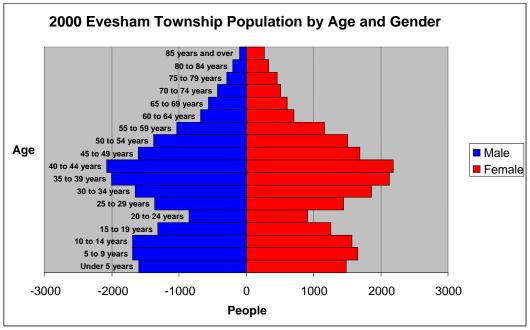
Evesham experienced explosive growth in the last four decades of the twentieth century. In 1960, it had a population of less than 5,000, and by 2000, there were 42,275 residents – an 800+% increase in 40 years. The growth rate was fastest between 1960 and 1970, but over 13,801 residents moved into the township between 1980 and 1990. Although the growth rate slowed by 2000, Evesham's population still grew by approximately 20% from 35,309 to 42,275 between 1990 and 2000. At the time of the 2000 Census, Evesham was the most populous township in Burlington County. The Delaware Valley Regional Planning Commission (DVRPC) also ranked Evesham as one of the 15 fastest growing municipalities in DVRPC's nine county metropolitan planning region in terms of absolute change between 1990 and 2000. Evesham continues to grow, with an estimated 2007 population of 45,619 and an expected 2035 population of 52,867 (see Figure 15).



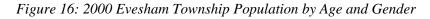
Source: U.S. Census & DVRPC Population Forecasts

Figure 15: Growth of Evesham Township Population and Housing by Year

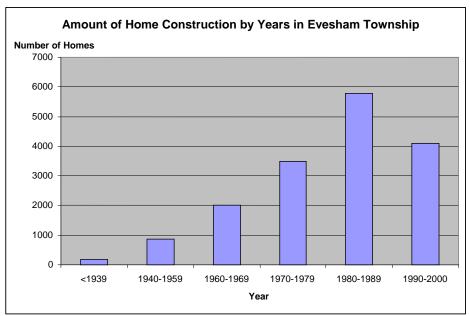
According to the 2000 Census, 11,485 residents (27.16%) of Evesham's population were under the age of 18. By comparison, only 24.8% of New Jersey's population and 25.2% of Burlington County's population were under the age of 18 in 2000. This age group represents those residents who are most physically active in the community and most likely to use public recreational facilities (see Figure 16).



Source: 2000 U.S. Census



There were 16,436 housing units in Evesham in 2000. Approximately three-quarters of Evesham's dwellings are either single-family detached or single family attached units. The remainder are multifamily units and a few mobile homes. Approximately one quarter of Evesham's units in existence in 2000 were built between 1990 and 2000, while 35% were constructed in the 1980s, 21% in the 1970s, and the rest prior to 1970 (see Figure 17).



Source: 2000 U.S. Census

Figure 17: Home Construction by Date in Evesham Township

Several subdivisions were approved for Evesham Township recently, as is shown in *Table 22* below. A total of 167 units have been approved.

| Name | Address | Block and Lot | Acres | Description |
|--------------------|---------------------------|-----------------|-------|-----------------|
| Mend | 200 Sharp Rd. | 14/2 | 49.16 | 104 apartments |
| Deluca Homes Phase | Sharp Rd. | 15/8 | | 22 single |
| II: Sharp Run | | | 11.58 | family age |
| Seniors | | | | restricted |
| Procacci | 205 Sharp Rd. | 15/3, | | 38 twin |
| Development Co., | | 15/4,15/5,15/6, | 42.17 | residential |
| Inc.: Sharp Run | | 15.12 | 42.17 | dwelling units* |
| Estates | | | | |
| James Gatto | 49 5 th Street | 137/1-137/20 | 1 20 | 3 single family |
| | | | 1.29 | lots |
| TOTAL | 104.20 | 167 units | | |

Table 22: Recent Development Approvals

Source: Evesham Township

* preliminary site plan approval only

TRANSPORTATION

Evesham Township is relatively accessible compared to other parts of rural southern New Jersey. According to the New Jersey Department of Transportation (NJDOT), Evesham has a total of 178.95 miles of roads. Of these, 8.08 miles are maintained by NJDOT, 15.32 are maintained by Burlington County, and 154.83 are maintained by the municipality. Major thoroughfares, such as State Routes 70 and 73, facilitate travel between Evesham and the Philadelphia metropolitan region, while County Routes 600, 607, 618, 619, 620, and 674, as well as smaller rural arterials and collectors, connect to local roads within the township.

While Evesham is most easily accessed by car, there are also opportunities to use mass transit in the area. New Jersey Transit bus route 406 serves Evesham Township. The northern portions of Evesham are within a short drive of several transit services, including the Burlink (www.ridetheshuttle.com), RiverLINE (http://www.riverline.com/), New Jersey Transit's Atlantic City Rail Line (http://www.njtransit.com/), Port Authority Transit Corporation (PATCO; http://www.ridepatco.org/), Southeastern Pennsylvania Transportation Authority (SEPTA; http://www.septa.org/), and Amtrak (http://www.amtrak.com/).

Cross County Connection, a non-profit transportation management association in southern New Jersey, partners with the NJDOT, NJ Transit, and the U.S. Federal Highway Administration to improve the quality of life through transportation solutions. Their website, www.driveless.com, provides information about mass transit, car and vanpooling, bicycling, walking, telecommuting, and flexible scheduling. There are schedules, fare information, and maps of the different transit systems, as well as e-mail or SMS traffic alerts and a database of contacts for carpooling. Discounts at local merchants are available through the Caring Commuter program.

The Evesham Township Council provides free transportation within the township for seniors aged 55 and over. Appointments must be scheduled one week in advance. The service is available weekdays from 8 am to 4 pm (excluding holidays). Shopping trips to township supermarkets are scheduled by neighborhoods, in order to accommodate as many people as possible. Additional information is available by calling 856-988-9866.

Burlington County provides free county bus transportation to senior citizens (60 and older) and adult disabled residents (21-59 years of age) through the Burlington County Transportation System (BCTS), which operates Monday through Friday 8 am – 5 pm. More information is available at: http://www.co.burlington.nj.us/departments/transportation/index.htm

MUNICIPAL SERVICES

Drinking Water

The Evesham Municipal Utilities Authority (EMUA) is a public body that owns and operates water and sewer facilities in Evesham. It was initially established as the Evesham Sewerage Authority in 1955, and later reorganized into the EMUA in 1959. The EMUA operates 170 miles of potable water lines. Most of the EMUA's service is provided in the northern and central portions of the township, with limited service in the southern part of the municipality. EMUA's total annual water use is 1.5 billion gallons.

EMUA customers receive a combination of groundwater and treated surface water. Eleven wells, which range in depth from 300 to 623 feet, provide water for local residents. The Potomac-Raritan-Magothy aquifer, which is the major water supply for Evesham (see **Aquifers** section), is being depleted faster than the natural recharge rate. As a result, water company allocations from well withdrawal are limited. The EMUA purchases additional water supplies from nearby water companies, such as the Mt. Laurel Township Municipal Utilities Authority (182 million gallons) and the New Jersey American Water Company (365 million gallons). New Jersey American provides water drawn from the Delaware River and treated at its plant in Delran. Between October 1st and June 30th, the EMUA recharges the PRM Aquifer from well #13, which is in the Mt. Laurel Aquifer. From July 1st to September 30th, they recover the previously recharged water from well #14, which is in the Potomac-Raritan-Magothy aquifer.

See Map 11: Public Water Supply Wells and *Tables 18 and 19*. These are described in the Water Supply Wells section of this document.

Sewer

The Evesham Municipal Utilities Authority (EMUA) operates a public sewer system within the municipality. See **Map 14: Approved Sewer Service Area and NJPDES Permits.** There are a total of approximately 175 miles of sewer lines in Evesham that connect to Evesham's three modern sewage treatment plants. The Kings Grant plant is the smallest, with a capacity of approximately 600,000 gallons per day. This facility discharges to recharge basins and a

sprinkler system, when temperatures permit (in all but the coldest months of the year). All of Kings Grant's recharge will soon be through recharge basins.

The Elmwood Wastewater Treatment Plant has a capacity of 2.1 million gallons per day (mgd), and discharges treated water to the Southwest Branch of the Rancocas Creek. Recently, the EMUA began providing recycled water to the municipal golf course for irrigation purposes, thus saving the golf course from pumping 100,000 gallons of water per day from their own private well. This example of water conservation is being evaluated for other possible township and local board uses, as well as for other private golf courses.

Finally, the Woodstream Wastewater Treatment Plant has a capacity of approximately 1.2 mgd, and discharges to the South Branch of the Pennsauken Creek. Although the majority of the Township is approved for sewer service, there are certain areas that still rely on septic systems.

In order to comply with the federal Clean Water Act, New Jersey has a statewide Water Quality Management Plan, which is administered by the Department of Environmental Protection. DEP divided the state into several planning areas. Evesham falls under the Tri-County Water Quality Management Board, which coordinates water supply and wastewater treatment plans for Burlington, Camden, and Gloucester counties. The Tri-County Water Quality Management Board also maintains the Tri-County Water Quality Management Plan, which addresses wastewater and water quality issues over a twenty year timeline. The Tri-County Board operates through the Delaware Valley Regional Planning Commission (DVRPC), which is the agency that facilitated the development of the Tri-County Water Quality Management Plan in the late 1970s.

Trash and Recycling

Curbside municipal trash service is available in Evesham on a weekly basis. Recycling – including glass bottles and jars, aluminum and steel food and beverage cans, plastic bottles, newspaper, and cardboard – is picked up by Burlington County twice a month. Bulk waste (items which are too big to fit in a trash collection container but cannot be recycled) is collected on the first trash collection day of the month. Residents must schedule pickups of brush or appliances/large metal items through the Department of Public Works. Leaf collection takes place in November and December, and Christmas tree removal occurs in January. Residents can bring hazardous household waste, such as used motor oil, computers, paint, and paint thinners, to the Public Works Facility at 501 Evesboro-Medford Road.

Education

Evesham contains several public schools, seven of which are elementary schools (Beeler, DeMasi, Evans, Jaggard, Marlton, Rice, and VanZant) and two of which are middle schools (DeMasi and Marlton). There are a total of approximately 5,400 students in the schools.

Evesham students, along with students from the neighboring town of Medford, attend the Lenape Regional High School District, which includes three schools: Lenape High School, Shawnee

High School, and Cherokee High School. In addition to public schools, there are also several private schools in the town, which are all listed in *Table 23* below.

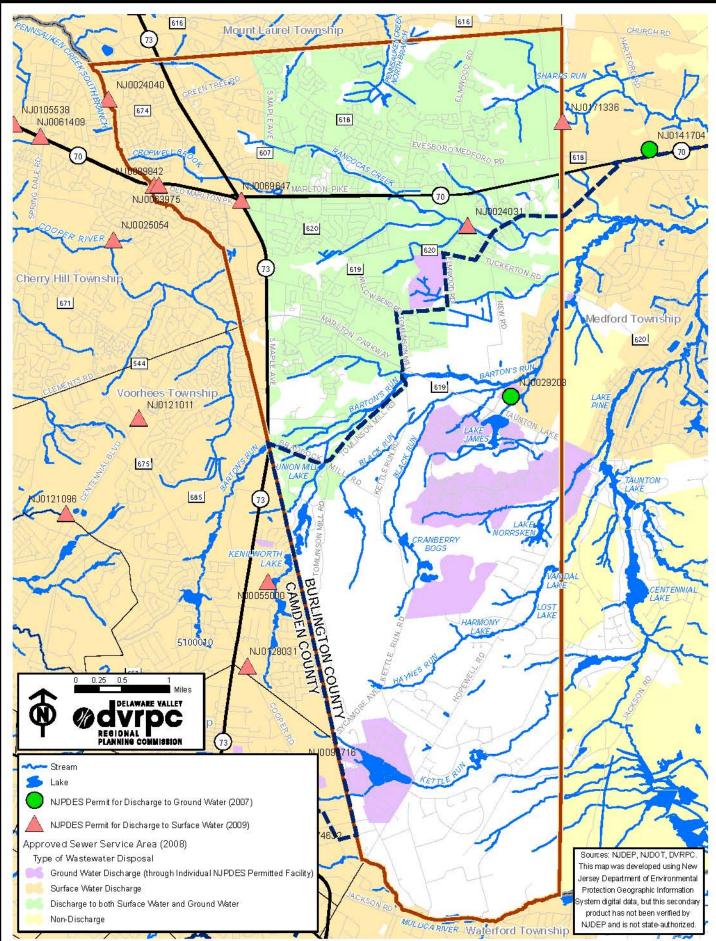
| NameTypeGrades# of Students | | | | |
|-----------------------------|------------------------|--------|------|--|
| Frances Demasi Elementary | Public | K-5 | 326 | |
| • | | | | |
| Marlton Elementary | Public | K-5 | 535 | |
| Florence V. Evans | Public | K-5 | 572 | |
| Elementary | | | | |
| H.L. Beeler Elementary | Public | K-5 | 528 | |
| J. Harold Vanzant | Public | K-5 | 535 | |
| Elementary | | | | |
| Robert B. Jaggard | Public | K-5 | 481 | |
| Elementary | | | | |
| Richard L. Rice | Public | K-5 | 513 | |
| Marlton Middle | Public | 6-8 | 1202 | |
| Frances Demasi Middle | Public | 6-8 | 723 | |
| Cherokee High School | Public | 9-12 | 2250 | |
| Chesterbrook Academy | Nonsectarian Private | PreK-K | 100 | |
| Excel Learning Center, Inc. | Nonsectarian Private | PreK-K | 100 | |
| Under the Sun Learning | Nonsectarian Private | PreK-K | 68 | |
| Center | | | | |
| Joyful Noise Christian | Nondenominational | PreK-K | 98 | |
| School | Christian | | | |
| Marlton Christian Academy | Assembly of God PreK-7 | | 177 | |
| | Private School | | | |
| St. Joan of Arc Elementary | Roman Catholic | K-8 | 491 | |
| School | Private School | | | |
| Greenberg Education Center | Nonsectarian Private | 2-12 | 26 | |

Table 23: Schools in Evesham Township

Source: http://new-jersey.schooltree.org/Burlington-County-Schools.html

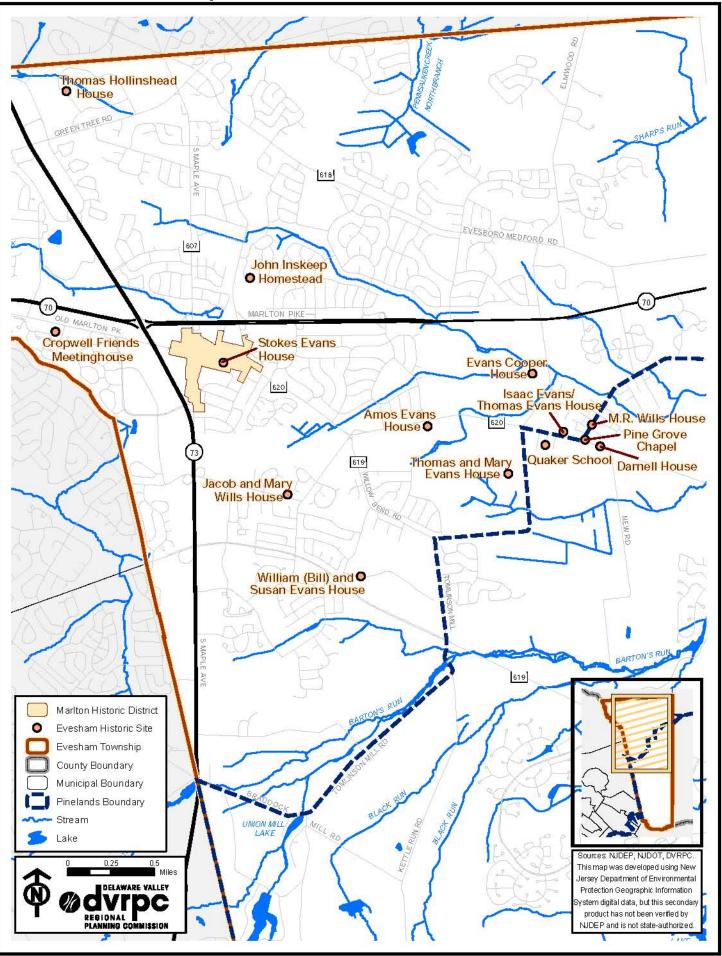
Evesham Township

Map 14: Approved Sewer Service Area and NJPDES Permits



Evesham Township

Map 15: Historic District and Historic Sites



HISTORIC RESOURCES

Protection and preservation of historic structures, lands, and views are of high importance to Evesham Township residents. In 1985, Evesham Township hired ACROTERION, a preservation consulting group, to conduct a survey of the Township's historic sites and structures. More than 100 structures were identified in the survey. Several are eighteenth-century structures, such as the Jacob Wills House, the Rising Sun Tavern, and the Thomas Evans House, the oldest surviving structure in Evesham.

Evesham has ten sites on both the National and State Registers of Historic Places. Additionally, five sites were issued a State Historic Preservation Office (SHPO) Opinion, which reviews a site's eligibility for inclusion on the State Register of historic places.⁵ The Evesham Historic Preservation Commission lists 162 sites on its historical inventory, some of which have the potential to be listed as local, state, or national landmarks, but have not been nominated by local citizens or identified by the SHPO for such a designation. The township boasts numerous 18th and 19th century structures, most of which are houses in Marlton (see Figure 15).

See Map 15: Historic District and Historic Sites, *Table 24* below, and Appendix H: Partial Inventory of Locally Significant Historic Sites in Evesham Township.

| Name | Location | National Register | State Register |
|--|-----------------------------------|---|-------------------|
| Savich Farm (Benjamin Cooper Farm) (ID#807) | E. Main St. | NR: 12/12/1978 (NR Reference #: 78001744) | SR: 12/16/1977 |
| Jacob Wills House (ID#809) | Brick Road, west of Evans Road | NR: 11/1/1990 (NR Reference #: 89002296) | SR: 11/29/1989 |
| Cropwell Friends Meetinghouse (ID#795) | 810 Cropwell Road | NR: 8/14/1992 (NR Reference #: 92000976) | SR: 6/25/1992 |
| William and Susan Evans House (ID#801) | 2 Bills Lane | NR: 8/14/1992 (NR Reference #: 92000978) | SR: 6/25/1992 |
| Thomas Hollinshead House (ID#804) | 18 West Stow Road | NR: 8/14/1992 (NR Reference #: 92000977) | SR: 6/25/1992 |
| Evans-Cooper House (ID#799) | North Elmwood Road | NR: 8/26/1993 (NR Reference #: 93000868) | SR: 7/20/1993 |
| Thomas and Mary Evans House (ID#802) | South Elmwood Road | NR: 8/26/1993 (NR Reference #: 93000867) | SR: 7/20/1993 |
| John Inskeep Homestead (ID#2987) | 70 North Locust Road | NR: 8/26/1993 (NR Reference #: 93000866) | SR: 7/20/1993 |
| Amos Evans House (ID#797) | 501 East Main Street, Marlton | NR: 9/2/1994 (NR Reference #: 94001008) | SR: 6/28/1994 |
| Stokes-Evans House (ID#808) | 52 East Main Street, Marlton | NR: 8/30/1994 (NR Reference #: 94001009) | SR: 6/28/1994 |

Table 24: Sites listed on the National or State Registers of Historic Places

⁵ Filing an Environmental Impact Statement (EIS) usually prompts the issuance of a SHPO Opinion. The use of federal funding for a project often triggers the requirement to perform an EIS, which may result in NJDEP recognizing possible threats to certain historic sites and identifying those sites as eligible for listing in the State Register of historic places.

| Table 24 | (continued) |
|----------|-------------|
|----------|-------------|

| Name | Location | National Register | State Register |
|-------------------|---------------------------------|-------------------|----------------|
| Darnell House | 960 Tuckerton Rd. | | SHPO Opinion: |
| (ID#796) | 900 Tuckerton Rd. | | 2/15/1978 |
| Isaac Evans House | 875 East Main Street | | SHPO Opinion: |
| (ID#800) | 875 East Main Street | | 2/15/1978 |
| Pine Grove Chapel | Tuckerton Road and Marlton Pike | | SHPO Opinion: |
| (ID#805) | Tuckenon Road and Mariton Fike | | 2/15/1978 |
| Quaker School | 130 Paul Rd. | | SHPO Opinion: |
| (ID#806) | 150 Paul Ku. | | 2/15/1978 |
| M.R. Wills House | 2240 Old Marlton Pike | | SHPO Opinion: |
| (ID#810) | 2240 Old Mariton Pike | | 2/15/1978 |

Source: New Jersey State Historic Preservation Office

Evesham requires that archaeological surveys be completed before significant developments are built. The Township also requires residents in the historic village of Olde Marlton to preserve historical structures. To assist in this task, the Township formed the Evesham Township Historic Preservation Commission in 1987. The Commission encourages the continued use of historic structures, and fosters appreciation of the Evesham Township Historic District. It has published two guides to help owners and tenants comply with Evesham's historic preservation regulations.

The Evesham Historic Preservation Commission also oversees the Historic District, which was nominated for inclusion on the national and state registers in 1989. The Olde Marlton Village Historic District is centered around the intersection of Maple Street and Main Street, and also includes all or parts of Blue Anchor Street, Cottage Street, Cooper Avenue, Locust Avenue, Community Avenue, Oak Lane, and Oak Avenue. To support and sustain the historical, cultural, architectural, and social heritage of Evesham



Source: McCabe, Wayne T. & K. Gordon, <u>A Penny A View</u>

Main Street, Marlton, looking east

Township, the Historic Commission regulates buildings within the Historic District, including façades, signage, and structural changes. According to Section 160-28 of the Evesham Zoning Code, property owners are required to obtain a "certificate of appropriateness" for any exterior work on a building visible from a street within the historic district.

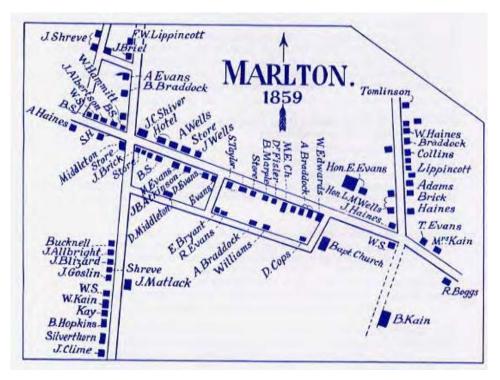
In addition to an Historic Preservation Commission, Evesham also has a Historical Society, located at 10 Madison Court in Marlton, New Jersey. The group meets on a monthly basis, and membership is open to all for a nominal fee. The meetings take place in the Inskeep/Higginbotham House, a mid-18th century farmhouse.

Aside from local ordinances regulating the appearance of historic structures, Evesham Township is also a Historic Preservation Certified Local Government (CLG), which makes federal and state

funding available for program implementation and rehabilitation. Jointly administered by the National Park Service and the State Historic Preservation Office, the CLG program provides technical assistance and funding to community-based preservation efforts. To participate, a municipality must maintain a historic preservation commission, survey local historic properties, provide opportunities for public participation in preservation activities, and develop and enforce local preservation laws.

There are federal incentives for individuals, organizations, or firms who own historic properties and are interested in historic preservation. Interested parties can take advantage of the Rehabilitation Investment Tax Credit, a federal tax incentive to encourage the preservation and reuse of older income-producing properties, including offices, apartment buildings, and retail stores.

Investing in historic preservation efforts can provide a municipality with important and impressive returns, and Evesham Township is a prime example. Private and public efforts in the Olde Marlton Historic District have created an attractive place to live, work, and play and stimulated new investment in the historic village. The historic district is a draw for antique collectors and tourists. Furthermore, historic preservation maintains Evesham Township's character, distinctly separating it from other rural and suburban communities.



Source: Evesham Historic Preservation Commission (www.historic-vesham.org/hpc/Map1859.htm)

Figure 18: Map of Marlton, 1859

EXISTING OPEN SPACE

Evesham's parks and recreations areas are maintained by the Evesham Township Department of Public Works and managed by the Department of Recreation and Senior Services, which provides services for infants through senior citizens (See **Map 16: Existing Open Space** and **Map 17: Zoning Map**). In addition to quarterly events, the Department also sponsors annual special events, such as the Easter Egg Hunt, the Independence Day Celebration, a Flea Market, Summer Concerts, Movies in the Park, the Fall Festival, the Haunted House, and WinterFest. The Evesham Township Department of Recreation and Senior Services offers the Triple-A Summer Camp, which is focused on Academics, Arts, and Athletics. The program runs for 10 weeks in the summer.

Open space in Evesham is made up of both active and passive facilities. There are parks, playgrounds, athletic fields and courts, and open space areas (See *Table 25: Available Recreational Fields*). Evesham Township Memorial Sports Complex is located adjacent to the municipal building on Tuckerton Road. The site is approximately 200 acres in size, of which about 35 acres are devoted to active use. In addition to a playground, there are four baseball fields, a soccer field, and a football field. Evesham is planning to install a synthetic turf field. The Recreation Center (known by township residents as the "Blue Barn") is also located at the Memorial Sports Complex. It is approximately 28,000 square feet in size and contains 3 basketball courts, as well as 2 classrooms.

The Gibson House Community Center is located at 535 East Main Street. It is open Mondays through Fridays from 8:00AM to 4:00PM and is host to a variety of events, including classes, lunches, and bingo for seniors. Near the Gibson House, there is a 141 acre, 18-hole public golf course called the Indian Spring Country Club in Evesham. Other private golf courses in the township include the Links Golf Club and Little Mill Country Club.

Numerous small parks have active recreational facilities as well. Many of these were established as part of development projects and are not well utilized. Evesham Township is in the process of creating an Open Space and Recreation Plan that will document these sites and identify township needs and goals.

Some of the open space in Evesham is privately owned. For example, Kings Grant maintains a host of recreational facilities, including a community building available for rent, tennis courts, basketball courts, softball field, street hockey rink, volley ball courts, eight tot lots, nature trails, biking paths, bathing beach on Lake James, boating and fishing on the lake systems, and the Swim Club. "The Links" golf course abuts Kings Grant.

In addition to the Department of Recreation & Senior Services, Evesham also has the Marlton Recreation Council, a non-profit volunteer organization that provides organized sports and promotes sportsmanship for local youth. Approximately 7,000 children and teenagers participate in the activities, including basketball, softball, baseball, wrestling, soccer, football, cheerleading, field hockey, track, volleyball, lacrosse, street hockey, roller hockey, and golf. Other groups devoted to recreation and open space in Evesham are Evesham's seven member Environmental Commission, as well as a five member Shade Tree Advisory Commission.

In order to decrease the burden that additional development places on the township's infrastructure and schools, as well as to preserve open space, recreational areas, and historic structures for future generations to enjoy, the Evesham Township Council approved Resolution 105-98, a referendum regarding the levy for recreation/open space preservation within Evesham. Evesham Township residents approved the ballot measure to implement an Open Space Tax six months later on November 3, 1998. The one cent tax per \$100 assessed value allowed the township to purchase privately-owned land in order to preserve farmland, open space, recreational areas, or properties worthy of historic preservation. Only areas zoned for residential development – not commercial development – are considered for preservation. On June 13, 2000, the Township Council passed Resolution 122-2000 to increase the Recreation/Open Space Preservation Tax by two cents, which was approved by the voters in November of that year. Under the current tax, the township brought in an estimated \$847,000 in calendar year 2007.

| | Currently Available | | | |
|---|---------------------|--------|----------|-------|
| ACTIVITY/ FACILITY | Private | School | Township | Total |
| Badminton | n/a | n/a | n/a | n/a |
| Basketball | 14 | 6 | 23 | 43 |
| Handball | 1 | 0 | 1 | 2 |
| Ice Hockey | 1 | 0 | 8 | 9 |
| Tennis | 23 | 6 | 14 | 43 |
| Volleyball | 5 | 0 | 0 | 5 |
| Baseball/Softball | 4 | 24 | 8 | 36 |
| Field Hockey | n/a | n/a | n/a | n/a |
| Football | 0 | 4 | 11 | 15 |
| Soccer* | 0 | 20 | 23 | 43 |
| Golf-driving Range | 0 | 0 | 1 | 1 |
| ¹ ⁄4 Mile Running Track | 4 | 1 | 4 | 9 |
| Multiple Recreation Court (basketball, volleyball, tennis) | n/a | n/a | n/a | n/a |
| Trails | 1 | 1 | 2 | 4 |
| Archery Range | n/a | n/a | n/a | n/a |
| Combination Skeet and Trap Field (8 Stations) | n/a | n/a | n/a | n/a |
| Golf (18-hole standard) | 2 | | 1 | 3 |
| Swimming Pools | 17 | 0 | 0 | 17 |
| Beach Areas | n/a | n/a | n/a | n/a |

Source: Evesham Township

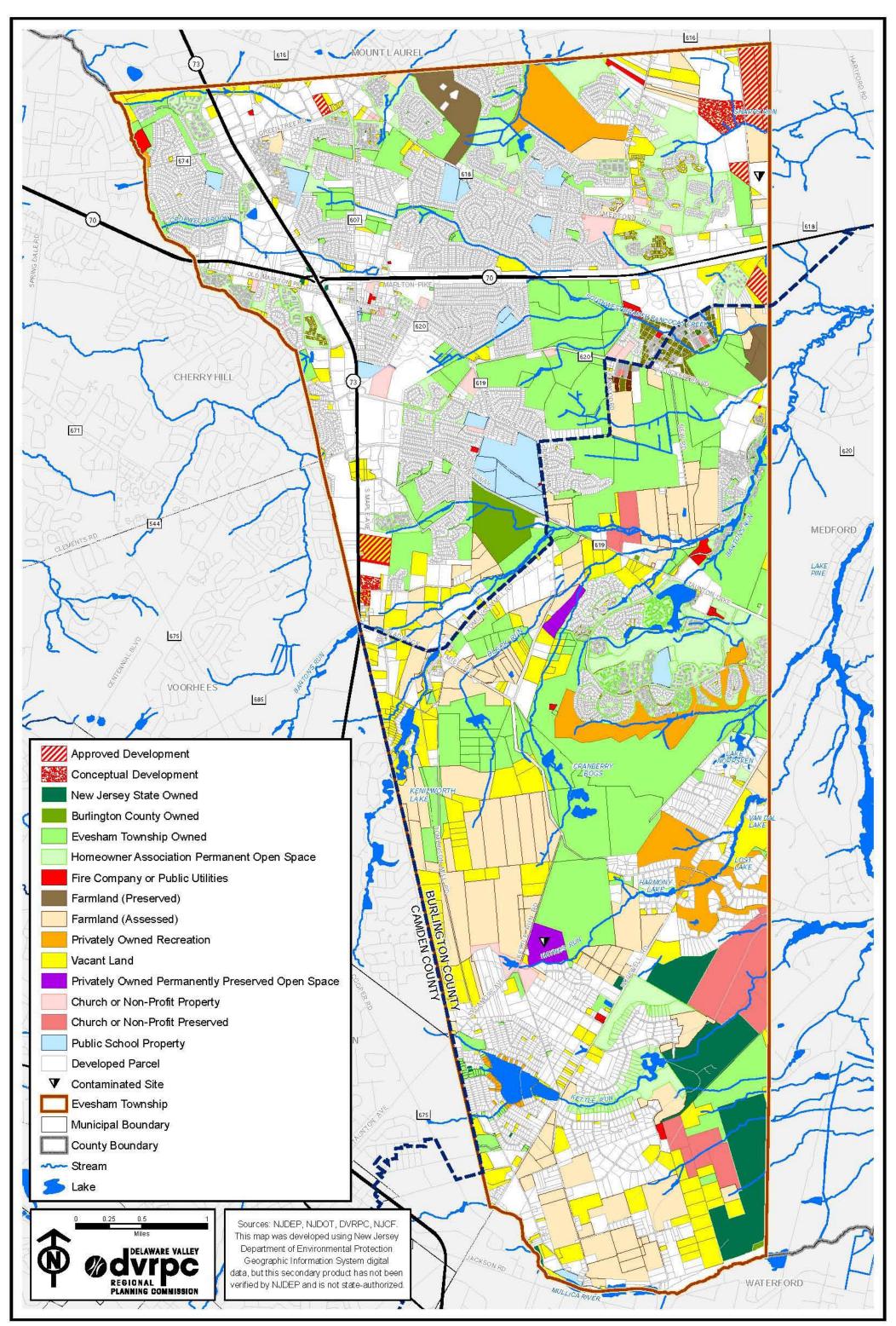
* Includes soccer/lacrosse fields



The sign at the entrance to Evesham's Memorial Sports Complex

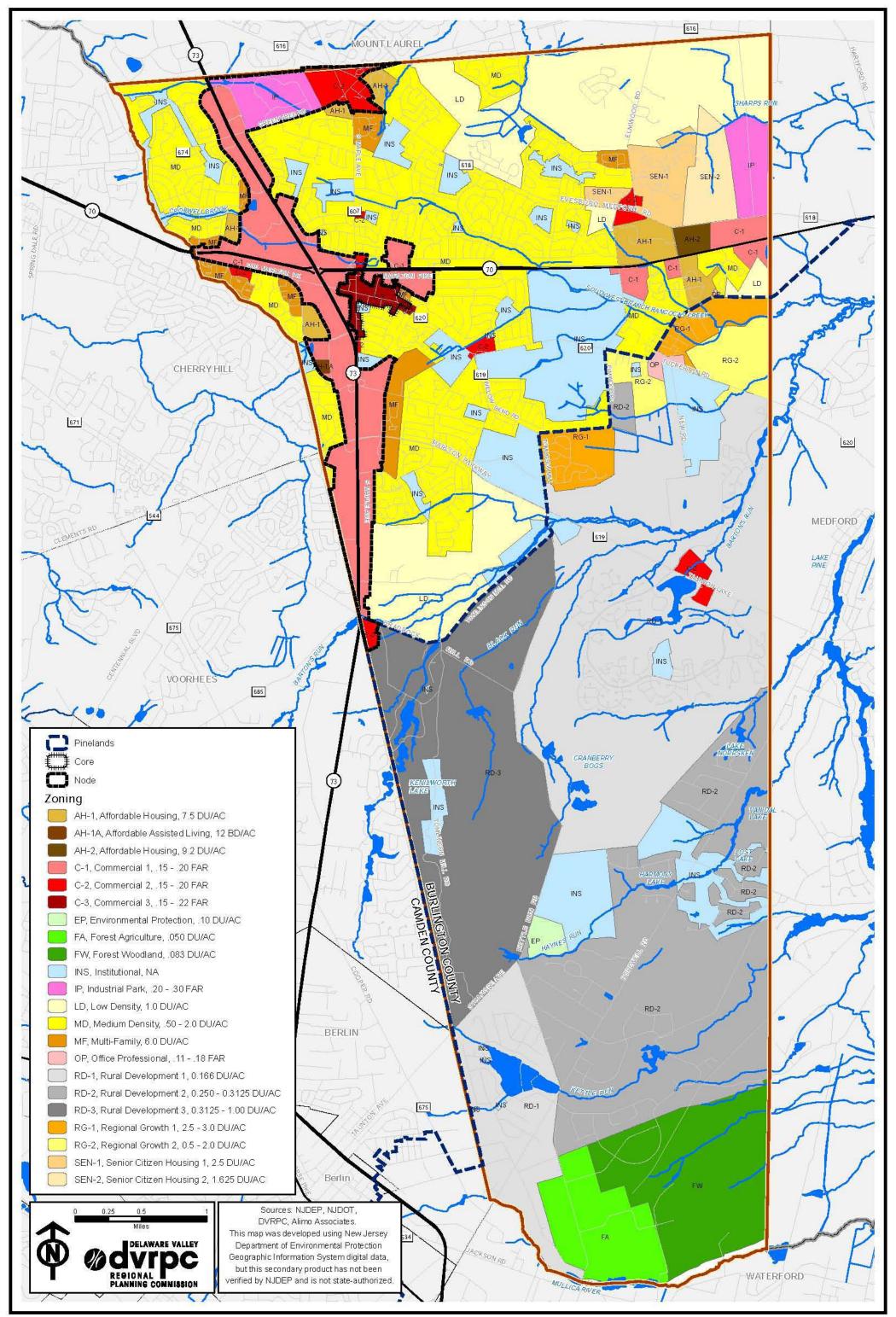


Source: DVRPC Trail to Little Mill Park



Evesham Township

Map 16: Existing Open Space



Evesham Township

Map 17: Zoning

ENVIRONMENTAL ISSUES

KNOWN CONTAMINATED SITES

NJDEP's 2008 Inventory of Known Contaminated Sites reported 666 such sites in Burlington County. Forty-nine of these sites are located in Evesham Township. See *Table 26: Known Contaminated Sites in Evesham Township* for a list and **Map 18: Known Contaminated Sites** for the location of these sites. There are additional contaminated sites in the municipalities surrounding Evesham Township. Mt. Laurel Township has 61 contaminated sites, Medford Township has 54, Berlin Township has 11, Cherry Hill Township contains 221, and Voorhees has 59.

The New Jersey *Known Contaminated Sites List* includes former factory sites, landfills, locations of current or former leaking underground storage tanks, sites where chemicals or wastes were once routinely discharged, and places where accidents have resulted in spills and pollution. Contamination may have affected soil, groundwater, surface water, or a combination of site conditions. The most dangerous sites, from a human health standpoint, can be listed on the National Priorities List (NPL), under the federal Comprehensive Environmental Response, Compensation, and Liability Act (CERCLA). CERCLA is commonly referred to as the "Superfund" because sites on the NPL are eligible for federal cleanup funds.

The Ellis Property

Burlington County has 23 current and nominated Superfund sites, one of which—the Ellis Property—is located in Evesham Township. The Ellis Property (EPA ID#: NJD980529085) was proposed for the Comprehensive Environmental Response, Compensation, and Liability Act (CERCLA) National Priorities List (NPL) on December 1, 1982. The site was once a dairy farm, but it was also used for drum storage and reconditioning operations.



Source:http://www.state.nj.us/dep/srp/publications/site_status/1998/html/98highli3.htm

Shallow soil remediation in progress at the Ellis Property

Approximately 300 drums were

discovered on the 36-acre property. Many of the drums had corroded, allowing the contents – including polychlorinated biphenyls (PCBs); heavy metals like arsenic, chromium, and lead; and Volatile Organic Compounds such as trichloroethylene (TCE) and tetrachloroethylene (PCE) – to leak into the soil and groundwater. The underlying Englishtown Aquifer was polluted as a result. Although the Englishtown Aquifer is not currently a source for municipal drinking water,

approximately 3,500 people live within a 3-mile radius of the site. In fact, there are 20 potable wells within a one mile radius of the site.

Because no primary responsible party (PRP) can be found, the federal government and state government have taken charge of the remediation actions. This included removing the drums, neutralizing the acidic soil with lime, removing contaminated soil to a licensed off-site facility, and extracting and treating groundwater. The soil excavation was completed in 1998, while groundwater remediation continues to this day.

While the Ellis Property is handled by the federal government, sites with less serious contamination are handled by state programs or through private funds. The New Jersey Site Remediation Program's role is not limited to the oversight and cleanup of sites with confirmed contamination, but also includes cases where contamination is suspected but not yet confirmed. As of May 2008, there are 49 active sites, 6 pending, and 221 closed known contaminated sites in Evesham. *Table 26: Known Contaminated Sites in Evesham Township* lists only the active known contaminated sites. The case manager listed in the table can provide further information about each site.

The Aerohaven Site



Source: DVRPC

The preserved Aerohaven property

Owens Corning, a glass fiber and building materials manufacturer with a plant in Berlin, New Jersey, disposed of Kaylo, an insulation product containing asbestos, on the Aero Haven Airport site from 1961-1972. The fill was used to extend the Aero Haven Airport runways. Owens Corning bought the property in 1986. In September 1994, Owens Corning entered into a Memorandum of Agreement (MOA) with the New Jersey Department of Environmental Protection to close and remediate the site.

On June 22, 2007, NJDEP approved a Remedial Action Report (RAR). The area was secured with a fence and capped with a Claymax 500SP geocomposit

clay cap, with a permeability of 1×10^{-9} cm/sec permeability. Several months later, on October 31, 2007, a deed notice was recorded for the property. Owens Corning never received a No Further Action letter because there are still some metals (iron, manganese) in the wells, which may be due to background conditions. The capped portion of the site (the southern portion) continues to be maintained by Owens Corning, while the northern portion is owned by Evesham Township as open space.

| | | | (see end of tabl | le for an e | (see end of table for an explanation of the abbreviations) | reviations) | | |
|---------|-----------|---|---------------------------------------|-------------|--|------------------|--|-------------------|
| Site ID | PI Number | Name | Address | Bureau | Case Manager | Phone | Case Types (Start Date) | Remedial Level |
| 10869 | 1198 | APCO MARLTON | 929 RT 70 West | BOMM | WAHAB, ATIYA | (609) 633 - 2316 | CEA (8/2/2004); Regulated UST (8/26/1991) | C2 |
| 10903 | 4982 | CITGO (ARFA - MARLTON) | 210 RT 70 | BUST | KINSEL, ERICK | (609) 292 - 8723 | Regulated UST (4/14/2004) | C2 |
| 10886 | 5946 | SHELL GAS STATION #100270 | RT 73 & MAPLE AVE | BOMM | GOODWIN, MARTHA | (609) 292 - 0543 | Regulated UST (7/6/1992) | C1 and C2 |
| 10870 | 6595 | SHELL SERVICE STATION 138419 | 80 RT 70 | BFO-S | POINTIN-HAHN, KIRSTIN | (609) 584 - 4171 | Other (9/21/1999) | C2 |
| 10884 | 6734 | EVESHAM AUTOMOTIVE SERVICE 126379 | RT 70 & 73 | BUST | FLESCH, ERWIN | (609) 633 - 1978 | Regulated UST (12/1/1992) | C1 and C2 |
| 10879 | 7205 | LUKOIL #57363 | RT 70 & N CROPWELL RD | BUST | BOWERS, LORI | (609) 633 - 1298 | Regulated UST (4/13/1993) | C2 |
| 17095 | 7877 | MARLTON EXXON | 930 936 RT 70 | BUST | MEYER, BERNARD | (609) 633 - 2430 | Regulated UST (11/18/1985) | C2 |
| 10872 | 14800 | SUNOCO 0004-6284 | 930 RT 70 | BUST | MEYER, BERNARD | (609) 633 - 2430 | Regulated UST (9/26/1989) | C2 |
| 10894 | 14801 | SUNOCO 0004-6128 | 160 RT 73 | BUST | DAVIS, EDDIE | (609) 633 - 9285 | Regulated UST (2/23/1993) | C1 and C2 |
| 50999 | 15121 | BD OF ED BUS GARAGE | OAK AVE | BOMM | WAHAB, ATIYA | (609) 633 - 2316 | Regulated UST (8/3/1990) | C1 and C2 |
| 51413 | 16941 | EXECUTIVE LUBE CENTER INC | 8 RT 70 | BUST | COWAN, MICHAEL | (609) 984 - 1731 | Regulated UST (8/24/2005) | C1 and U |
| 54486 | 23757 | ENGAR MACHINE SHOP | N ELMWOOD RD | BISR | OZA, HRUSHIKESH | (609) 292 - 3574 | ISRA (11/30/1988) | C2 |
| 49628 | 025862 | AERO HAVEN AIRPORT | TAUNTON LAKE RD & KETTLE RUN RD | OBR | WIENCKOSKI, RONALD | (609) 984 - 4617 | Commercial (9/6/1994) | C3 |
| 57136 | 33560 | MARLTON SPECIALTY SHOP | 300 RT 73 | BOMM | МАНАВ, АТІҮА | (609) 633 - 2316 | Regulated UST (4/21/1999) | C2 |
| 123873 | 162851 | PRIVATE RESIDENCE | KENNERLY CT | BFO-S | STOOP, FURMAN | (609) 584 - 4153 | Home Owner (8/6/2003); MOA (8/29/2002); Nonreg UST (8/6/2003) | C1 |
| 37212 | 190983 | GREENTREE SQUARE SHOPPING CENTER | 900 RT 73 | BFO-S | PRIEST, CHERYL | (609) 584 - 4162 | Other (3/18/1999) | C1 |
| 158603 | 208683 | PRIVATE RESIDENCE | ELIZABETH CT S | BFO-S | GRUZLOVIC, MARK | (609) 584 - 4150 | Home Owner (10/18/2003); MOA (9/30/2003); Nonreg UST (10/8/2003) | C2 |
| 166447 | 218813 | PRIVATE RESIDENCE | HANOVER RD | BFO-S | GRUZLOVIC, MARK | (609) 584 - 4150 | Home Owner (8/25/2004); MOA (1/2/2004); Nonreg UST (8/25/2004) | CI |

Table 26: Known Contaminated Sites in Evesham Township

| Site ID | PI Number | Name | Address | Bureau | Case Manager | Phone | Case Types (Start Date) | Remedial Level |
|---------|-----------|--|--------------------------|--------|-----------------------|------------------|--|-------------------|
| 168047 | 220897 | PRIVATE RESIDENCE | GREENBROOK DR | BFO-S | STOOP, FURMAN | (609) 584 - 4153 | Home Owner (2/4/2004); MOA (2/4/2004) | C2 |
| 173987 | 228230 | PRIVATE RESIDENCE | HORNSBY DR | BFO-S | BRANDT, CRYSTAL | (609) 584 - 4129 | Home Owner (10/20/200); MOA (5/5/2004); Nonreg UST (10/20/2004) | C2 |
| 175603 | 230178 | PRIVATE RESIDENCE | LINCOLN LN | BFO-S | GRUZLOVIC, MARK | (609) 584 - 4150 | Home Owner (6/23/2004); MOA (6/7/2004); Nonreg UST (6/23/2004) | C1 |
| 176727 | 231569 | PRIVATE RESIDENCE | HOPEWELL RD | BFO-S | HARRIS, JAMILAH | (609) 584 - 4121 | Home Owner (6/23/2004); MOA (6/23/2004); Nonreg UST (6/23/2004) | C1 |
| 181490 | 237586 | PRIVATE RESIDENCE | LINCOLN LN | BFO-S | VANDEZILVER, MARIA | (609) 584 - 4163 | Home Owner (10/13/004); MOA (10/8/2004); Nonreg UST (10/13/2004) | C1 |
| 18889 | 248193 | MARLTON LAKES GROUND WATER CONTAMINATION | HOLLY RD & WALNUT AVE | SA | CYR, ANDREW | (609) 584 - 4280 | IEC (3/3/2005); Publicly Funded (3/3/2005); UNK SO (3/3/2005) | C3 |
| 201348 | 264827 | PRIVATE RESIDENCE | KING AVE | BFO-S | SHABAZZ, AMEERA | (609) 584 - 4128 | Home Owner (10/14/2005); MOA (10/24/2005); Nonreg UST (10/24/2005) | C2 |
| 214044 | 279432 | PRIVATE RESIDENCE | MEADOWVIEW CIR | BFO-S | GRUZLOVIC, MARK | (609) 584 - 4150 | Home Owner (2/16/2006); MOA (2/1/2006); Nonreg UST (2/16/2006) | C2 |
| 215895 | 282065 | PRIVATE RESIDENCE | LONGHURST RD | BFO-S | SHABAZZ, AMEERA | (609) 584 - 4128 | Home Owner (2/23/2006); MOA (2/23/2006); Nonreg UST (2/23/2006) | C1 |
| 222318 | 290365 | PRIVATE RESIDENCE | GREENBROOK DR | BFO-S | RATHBUN, RYAN | (609) 584 - 4166 | Home Owner (6/7/2006); MOA (6/7/2006); Nonreg UST (6/7/2006) | C3 |
| 227726 | 297966 | PRIVATE RESIDENCE | BAKER BLVD | BFO-S | SHABAZZ, AMEERA | (609) 584 - 4128 | Home Owner (9/27/2006); MOA (9/27/2006) | C2 |
| 341278 | 422046 | PRIVATE RESIDENCE | GLADSTONE RD | BFO-S | GRUZLOVIC, MARK | (609) 584 - 4150 | Home Owner (2/27/2007); MOA (2/27/2007); Nonreg UST (2/27/2007) | C2 |
| 352418 | 434984 | PRIVATE RESIDENCE | WYNDMERE RD | BFO-S | GRUZLOVIC, MARK | (609) 584 - 4150 | Home Owner (4/24/2007); MOA (4/24/2007); Nonreg UST (4/24/2007) | C2 |
| 352584 | 435178 | PRIVATE RESIDENCE | BAKER BLVD | BFO-S | GRUZLOVIC, MARK | (609) 584 - 4150 | Home Owner, MOA, Nonreg UST (4/26/2007) | C1 |
| 353314 | 436079 | PRIVATE RESIDENCE | HEATHER DR | BFO-S | GRUZLOVIC, MARK | (609) 584 - 4150 | Home Owner (5/8/2007); MOA (5/8/2007); Nonreg UST (5/8/2007) | C2 |
| 359223 | 444195 | PRIVATE RESIDENCE | LAKESIDE DR | BFO-S | SHABAZZ, AMEERA | (609) 584 - 4128 | Home Owner (8/16/2007); MOA (8/16/2007) | C1 |

| Site ID | PI Number | Name | Address | Bureau | Case Manager | Phone | Case Types (Start Date) | Remedial Level |
|---------|-------------------------|---|------------------------|--------------|--------------------------|-----------------------------|---|-------------------|
| 362464 | 447681 | PRIVATE RESIDENCE | LAKESIDE DR | BFO-S | BRANDT, CRYSTAL | (609) 584 - 4129 | Home Owner (9/5/2007); MOA (9/5/2007) | C2 |
| 364509 | 450453 | PRIVATE RESIDENCE | GRAYBURN DR | BFO-S | SOUWEHA, RAYMOND | (609) 584 - 4176 | Home Owner (9/28/2007); MOA (9/28/2007); Nonreg UST (9/28/2007) | C1 |
| 364583 | 450538 | PRIVATE RESIDENCE | LOCUST AVE | BFO-S | SOUWEHA, RAYMOND | (609) 584 - 4176 | Home Owner (10/4/2007); MOA (10/4/2007); Nonreg UST (10/4/2007) | C1 |
| 364878 | 450939 | MIRIELLOS GREEN TREE INN | 150 MAPLE AVE | BFO-S | RATHBUN, RYAN | (609) 584 - 4166 | Fixed Fee Case (10/10/2007); Home Owner (10/10/2007) | C2 |
| 374556 | 464135 | PRIVATE RESIDENCE | EVANS RD | BFO-S | OPRA | http://www.nj.gov/dep/opra/ | Fixed Fee Case (3/26/2008); Nonreg UST (3/26/2008) | C1 |
| 374815 | 464477 | PRIVATE RESIDENCE | STONE MOUNTAIN LN | BFO-S | OPRA | http://www.nj.gov/dep/opra/ | Fixed Fee (3/26/2008); Home Owner (3/26/2008); Nonreg UST (3/26/2008) | C2 |
| 374905 | 464619 | PRIVATE RESIDENCE | COUNTRY FARMS RD | BFO-S | RATHBUN, RYAN | (609) 584 - 4166 | Fixed Fee Case (4/1/2008); Home Owner (4/1/2008) | C2 |
| 377400 | 467738 | PRIVATE RESIDENCE | N MAPLE AVE | NA | NA | NA | NA | NA |
| 18340 | G000004493 | ELLIS PROPERTY | 150 SHARP RD | BOMM | MUMFORD, MINDY | (609) 777 - 1976 | Fixed Fee Case (7/8/1982); Publicly Funded (7/8/1982) | C3 |
| 63897 | G000005188 | EVESHAM TOWNSHIP SANITARY LANDFILL | TOMLINSON MILL RD | OBR | WIENCKOSKI, RONALD | (609) 984 - 4617 | Landfill (2/8/1994); MOU (2/8/1994) | C3 |
| 62699 | G000021707 | 404 ROUTE 73 SOUTH | 404 RT 73 | BFO-S | OPRA | http://www.nj.gov/dep/opra/ | Other (9/2/1993) | C1 |
| 70743 | G000034908 | EXXON SERVICE STATION MARLTON TOWNSHIP | RT 73 & 70 | BOMM | KAKAS, DONALD | (609) 633 - 2279 | CEA (7/20/1998); Fixed Fee Case (7/20/1998); Regulated UST (12/9/1991) | C2 |
| 70811 | G000038534 | PRIVATE RESIDENCE | CARLTON AVE | BFO-S | GRUZLOVIC, MARK | (609) 584 - 4150 | Other (6/16/1999) | C2 |
| 70855 | G000041211 | MARLTON GREEN SHOPPING CENTER | 36 RT 73 | BOMM | KAKAS, DONALD | (609) 633 - 2279 | CEA (7/25/2003); Fixed Fee Case (8/1/2003); MOA (11/23/1999); Other (12/29/1999) | C2 |
| 70906 | G000043570 | NJ DOT SECTION (5) MARLTON CIRCLE RT 73 | RT 73 & MARLTON CIR | BFO-S | POINTIN-HAHN, KIRSTIN | (609) 584 - 4171 | NJDOT Rd Proj (5/10/2000) | C2 and D |
| Sot | Source: NJDEP, May 2008 | <i>1ay 2008</i> | | | | | | |

See Key to Remedial Levels on next page

105

Key to Remedial Levels

| B A single-phase remedial action in emergency area of site C1 A remedial action with simple sites; one or two contaminants localized to soil and the immedia discharge area. C2 A remedial action with more complicated contaminants localized to soil and the immediate spector C3 A multiphase remedial action with high complexity and threatening sites. Multiple contaminants localized to soils, groundwater, and possible water resources. Dangerous for direct contact with contaminated soils. D Same conditions as C3 except that D levels are also usually designated federal "Superfund Situ to Assessed. NA Not Assessed. | Remedial Level | Remedial Level Explanation of site complexity |
|--|-----------------------|---|
| | B | A single-phase remedial action in emergency area of site |
| | | A remedial action with simple sites; one or two contaminants localized to soil and the immediate spill or |
| | CI | discharge area. |
| | | A remedial action with more complicated contaminants localized to soil and the immediate spill or discharge |
| | C2 | area |
| | | A multiphase remedial action with high complexity and threatening sites. Multiple contaminants, some at |
| | | high concentrations, with unknown sources continuing to impact soils, groundwater, and possibly surface |
| | C3 | waters and potable water resources. Dangerous for direct contact with contaminated soils. |
| | D | Same conditions as C3 except that D levels are also usually designated federal "Superfund Sites." |
| | U | Not Yet Determined |
| | NA | Not Assessed. |

Key to Lead Agencies

| Acronyms | Bureau | Telephone No. |
|--------------|---|----------------|
| BFO-S | Bureau of Field Operations - Southern | (609) 584-4150 |
| BISR | Bureau of Industrial Site Remediation | 6680-777 (609) |
| BOMM | Bureau of Operation, Maintenance & Monitoring | (609) 984-2990 |
| BUST | Bureau of Underground Storage Tanks | (609) 292-8761 |
| OWR | Office of Wellfield Remediation | (609) 984-2990 |
| BSCM | Southern Case Management (formerly BUST - Bureau of Indermound Storeon Tanke) | 1928-666 (009) |
| DUCIM | Underground Divides Lains) | 1010-7/7 (rnn) |

Other Abbreviations:

CEA – Classification Exception Area

ISRA - Industrial Site Recovery Act

MOA – Memorandum of Agreement (between responsible party at a site and NJDEP)

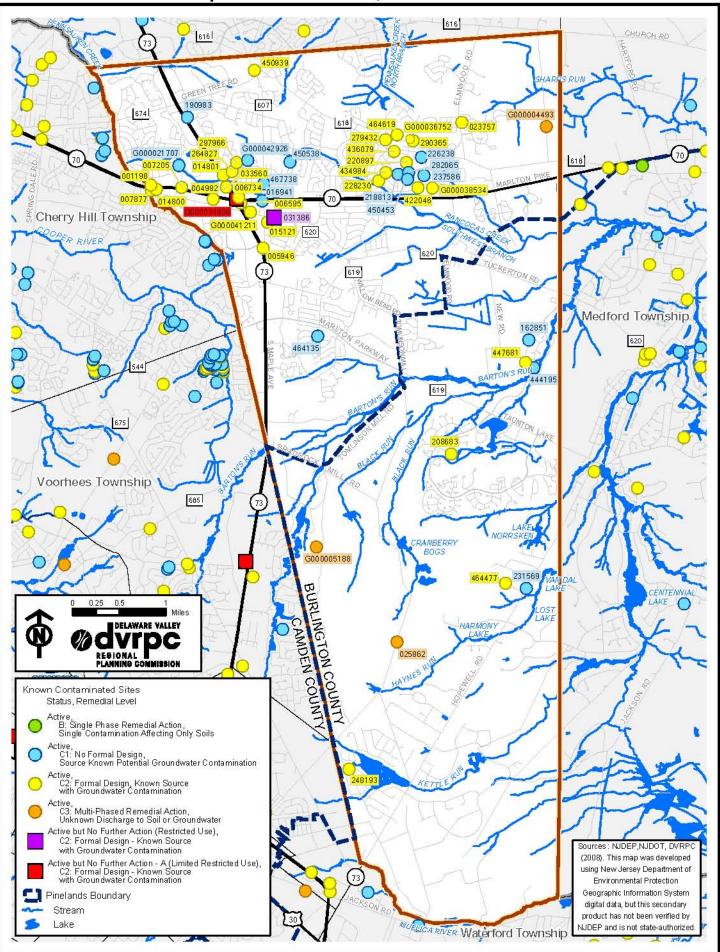
NJDOT - New Jersey Department of Transportation

Reg – regulated UST – Underground Storage Tanks. Gas station tanks are regulated. Private residence heating oil tanks are unregulated.

See also the NJDEP Site Remediation Program glossary at www.nj.gov/dep/srp/community/basics/glossary.htm.

Evesham Township

Map 18: Known Contaminated Sites



The PH-32 Nike Missile Battery

At the end of World War II, the U.S. Army realized that its conventional anti-aircraft artillery would not adequately defend U.S. cities from the faster, higher flying, and more maneuverable planes that were being introduced by other nations, such as the Soviet Union. The United States decided to develop a system of Anti Aircraft Guided Missiles. The benefit of this new system would be that the missiles could be guided to intercept aircraft, regardless of the pilot's evasive tactics, unlike conventional anti-aircraft artillery that followed a predetermined trajectory that could not be altered after firing. Within the continental United States, over 200 Nike missile sites were constructed in defensive "rings" surrounding major urban and industrial areas. Due to its proximity to both New York City and Philadelphia, New Jersey was the location of more than one dozen U.S. Army Nike missile installations, including the PH-32 Nike Missile Battery in Evesham.

The PH-32 Nike Missile Battery, which stretched across 35 acres of land on Tomlinson Mill Road between Elmwood and Taunton Lake Road (directly across from Cherokee High School), was designed to defend Philadelphia and was activated July 1, 1955. For a period of eight years, PH-32 was manned 24 hours a day by approximately 100 men. The site was divided in two sections—the Control Area (also known as the Integrated Fire Control area) and the Launch Area. PH-32 launch area contained two underground magazines that stored 30 Nike-Ajax missiles. In 1963, PH-32 was deactivated along with six other Philadelphia-designated sites. By 1974, all Nike Missile sites were deactivated. No missiles were ever fired from these Nike bases over the two decades of operation.

After PH-32 was deactivated, it was turned over to Burlington County, which used the site as a Civil Defense Control Center, Fire/Rescue/Police Academy and Police Target Range. In the early 1970s, the site was purchased by Evesham Township and all existing buildings were torn down. The control area was sold to a developer in the early 1990s, who constructed the Briarwood community.

In a September 1990 DEP Hazardous Waste Management report, John Trela stated, "Considering the relatively low levels of petroleum hydrocarbons detected in the shallow wells and the depth of the public water supply wells, the potential for any health effects as a result of operations at Nike Missile Site PH-32 is remote."

Today, the Briarwood development takes up half of the former PH-32 site, while the other half is still owned by the Township and remains undeveloped. The magazines are still there, except now they are filled with water and covered with welded metal. The rest of the area is in need of cleanup. There are stacks of old tires, charred scraps of metal, and large piles of rock and brick. According to the Marlton Economic Development Committee, there are no plans to build on this site.

RADON

Radon is an invisible and odorless radioactive gas that comes from the natural decay of uranium found in nearly all soils. It moves up through the ground to the surrounding air, and into homes and other buildings through cracks and other holes in foundations. A build-up of radon-contaminated air (internal alpha particle exposure hazard) within a home can pose a long-term health hazard to residents, specifically for lung cancer. The only method of detection is to conduct a test for alpha particles in the air within a home. Fortunately, radon testing is inexpensive. All radon test results conducted in the state are reported to DEP by certified companies, which perform the tests or manufacture the test kits. This data is used to classify municipalities into a three-tier system, which identifies the potential for homes with indoor radiation problems.

NJDEP classifies municipalities into three categories – high (Tier 1), moderate (Tier 2), or low (Tier 3) – as to the risk of having high radon levels. Evesham is listed as a Tier 2 municipality with moderate potential of having dangerous radon levels in homes.

The criteria for a Tier 2 municipality designation is that 5 to 25%, of 25 or more homes tested, have radon concentrations greater than or equal to 4.0 picocuries per liter in air. The level at which homeowners should take immediate action is 4.0 picocuries per liter in air. If radon levels are high in a home, NJDEP suggests that the homeowner take the following actions: (1) prevent radon from entering the house by repairing cracks and insulation and (2) dilute radon concentrations currently in the house by installing a radon extraction system and/or frequently ventilating indoor air. NJDEP maintains <u>www.njradon.org</u> as an information source for concerned citizens. Free information packets are available upon request. All companies conducting radon testing and mitigations are certified by NJDEP and listed on their website.

FLOODING

During the morning of July 12, 2004, a warm air front moving from the southwest stalled over Burlington County. A low-pressure system that was supported by cooler air from the northwest developed along the warm front. The result of these two forces colliding was a record-breaking 24-hour deluge that ravaged Burlington County. Areas within the county received in excess of 13 inches of rain. The sudden rains swelled the Rancocas Creek and its tributaries. Water rushed into the creek's 100-year floodplain and beyond. The creek breached numerous dams in the Pinelands region, exacerbating the severe flooding that occurred downstream. The New Jersey Interagency Waterway Infrastructure Improvement Task Force later determined that the July 12-15, 2004 storm was a 1,000-year storm. No lives were lost as a result of the flooding, but more than 750 people were forced to evacuate. New Jersey Governor James McGreevey declared a state of Emergency in both Burlington and Camden Counties.

In Evesham, residents experienced sewer overflows and water backing up into their homes. Several Evesham Municipal Utilities Authority facilities also experienced storm damage. Well No. 6 on Elmwood Road had been flooded. EMUA employees took precautionary steps including shutting down the well, collecting samples, increasing the chlorine level, and continuously flushing the water main. Fecal coliform and e-coli were discovered in the samples, and local television and radio stations as well as newspapers received a press release outlining a Boil Water Advisory, which was lifted on July 15, 2004. The EMUA has addressed its emergency preparedness in three areas—Staffing Levels, Operating Procedures, and Public Notification Procedures – as a result of the 2004 floods.

The 2004 severe flooding occurred in several Burlington County townships as a result of the torrential rains, combined with a series of dam failures along the Rancocas Creek. Eighteen dams failed and 27 were significantly damaged by the storm (see *Table 27: Dams Damaged in Evesham Township, July 2004*). The dams failed in a chain reaction starting with a dam between Papoose Lake and Lake Stockwell near Camp Ockanickon in Medford. Water rushed over and underneath the barrier, eroding the structure until it completely failed. The quick flow of water from the Papoose Lake dam overwhelmed dams downstream. Crane Lake Dam in Evesham (a Class III Low Hazard Dam) failed, and Kenilworth Lake Dam #1 sustained structural damages during the flood.

The South Branch of the Rancocas Creek far exceeded measurements for the 100-year recurrence interval flood. The U.S. Geological Survey (USGS) streamgage station at Vincentown recorded the South Branch's peak stage (the height of the river from normal conditions) at 12.34 feet, which considerably exceeded the old record of 7.98 feet set in 1978. The peak discharge of the South Branch of the Rancocas Creek was three times greater than the previous record, moving 4,200 cubic feet of water per second.

The fiscal impact of the July 2004 floods was drastic. Area residents and businesses reported millions of dollars in damages. In light of the dam failures, Governor James E. McGreevey directed the Department of Environmental Protection (DEP) to reopen the application process for low-interest loans to fund dam repairs, which voters approved in a \$95 million bond initiative in November 2003. Additionally, Governor McGreevy pledged \$5 million to help towns rebuild, and the White House gave the Federal Emergency Management Agency approval to allocate about \$20 million in relief to the affected areas. Flood insurance would have covered the damage; however, many people in the township did not have flood insurance and were forced to finance the rebuilding with their own funds. Those who did have flood insurance often did not receive their reimbursement funds until 2005.

The reconstruction of the dams has also proved to be an expensive and complicated endeavor. The dams were constructed towards the end of the nineteenth century for agricultural and milling industries in the area. In the 1920s, residential communities grew around those man-made lakes. Through the years, the dams were only mildly upgraded from their original earthen construction. Some dams had concrete spillways, but all dams had significant portions that were constructed from compacted earth. The cost to rebuild these dams will be high. In the years since the storm, the state of New Jersey has authorized \$22.4 million in low-interest loans for the reconstruction and repairs of the privately-owned dams. However, the high costs associated with reconstruction are prohibitive. Many dams that existed before the July 2004 deluge might not be rebuilt (for further information about the floods, see the articles listed in **Sources of Information**).

Although dam upgrades would mitigate the impact of future floods, Evesham needs to address storm water drainage. As the amount of impervious surface increases in the community, the severity of floods will also increase. Unfortunately, flooding is inevitable when 13 inches of rain fall on an area within a 24-hour period. The severity of these incidents can be decreased by using stormwater best management practices. Preserving land in floodplains and limiting impervious surface coverage can also reduce the damage caused by torrential rain events.

| I able 27: Dams Damag | gea in Evesnam Townsnip, July 2004 |
|-------------------------------|------------------------------------|
| Failed | Damaged |
| Crane Lake Dam (L) | Marlton Lakes Upper Dam (S) |
| Lost Lake Dam (U) | Kenilworth Lake Dam (S) * |
| Elmwood Waste Water Treatment | Union Mill Lake Dam (U) |
| Dam (U) | |
| | Van Dal Lake Dam (U) |

Source: Philadelphia Inquirer, 2004

| Abbreviation | Description |
|------------------|---|
| * | Lake behind dam was ordered lowered for safety reasons |
| Н | high-hazard dam (potential to cause loss of life if dam breached) |
| S | significant-hazard dam (potential to cause major property damage if |
| | breached) |
| L low-hazard dam | |
| U | unclassified (unknown to state before the flooding) |

Key to Dam Codes

DRINKING WATER WELLS

According to a July 2008 NJDEP report on the New Jersey Private Well Testing Act (PWTA) program, between September 2002 and April 2007, 12% of the 25,256 wells tested in nine Southern New Jersey counties exceeded one or more Maximum Contaminant Levels allowed in drinking water. Failures for gross alpha particle activity were most common (10.8 %), followed by nitrates (3.2%), VOCs (1.5%), mercury (.9%), and fecal coliform/E. coli (.8%).

Tetrachloroethylene Contamination in Evesham Township Wells

In 2005, a home in Evesham Township tested its private well under the PWTA program. The well was contaminated with tetrachloroethylene, a solvent widely used by the dry cleaning industry. The test result indicated that the well had 4 parts per billion (ppb) of tetrachloroethylene, although the Maximum Contaminant Level (MCL)—the highest level allowed in drinking water—is 1 ppb.

The Burlington County Health Department sampled 18 private wells in the vicinity of the contaminated well because the PWTA authorizes the county health authority to notify

neighboring properties within 200 feet of the contaminated well. Of the 18 wells tested, 12 were found to have tetrachloroethylene concentrations that exceeded the MCL, with one well having an extremely high concentration of 840 ppb. The County Health Department then contacted NJDEP's Site Remediation Program to assist with follow-up testing and remedial activities.

The NJDEP tested 95 private wells in the area. Of those, 21 wells exceeded the MCL for tetrachloroethylene, with the highest concentration at 70 ppb. In addition, 6 of the 93 private wells exceeded the MCL for mercury. The drinking water remedial treatment costs related to the tetrachloroethylene and mercury contamination were covered by the NJDEP's Spill Compensation Fund (also known as the "Spill Fund"). NJDEP is still investigating to determine the source of the tetrachloroethlylene and it continues to test wells in the area to determine if the plume is moving. (See "Marlton Lakes Groundwater Contamination Site" entry in *Table 26*).

Berlin Well #12

In February 2004, the New Jersey Department of Environmental Protection (NJDEP) revoked the water allocation permit for Berlin Borough's supply well No. 12, which had drawn down the water table and dried up Kettle Run stream in Evesham Township. The dry stream threatened the nearby wetlands, which contained swamp pink, a federally listed endangered plant species.

Marlton Lakes residents had become aware of the problem in 2000, when the main feeder stream to Marlton Lakes went dry. A coalition of Marlton Lakes residents, Evesham Township, the NJ Environmental Federation, and the Pinelands Preservation Alliance convinced NJDEP Commissioner Bradley Campbell to order Berlin Borough to turn the well off permanently. This marked the first time that a well was required to be turned off to protect an endangered species.



Source: Michael A. Hogan Swamp Pink (Helonias bullata)

SOURCES OF INFORMATION

SECTION 1: INTRODUCTION

The New Jersey State Development and Redevelopment Plan. New Jersey State Planning Commission. Adopted March 1, 2001.

SECTION 2: HISTORY

- Boyd, Howard. A Field Guide to the Pine Barrens of New Jersey: Its Flora, Fauna, Ecology, and Historic Sites. Medford, NJ: Plexus Publishing, Inc., 1991.
- Burlington County New Jersey GenWeb. "History of Burlington County, New Jersey and Historic Places." Available online: www.rootsweb.ancestry.com/~njburlin/history.html (Accessed July 8, 2008).
- Cammarota, Ann Marie T. Pavements in the garden: the suburbanization of southern New Jersey, adjacent to the city of Philadelphia, 1769 to the present. Madison: FDU Press, 2001.
- City of Burlington, NJ. "A Brief 325-Year Political History." [no date] Available online: www.burlingtonnj.us/History.html (Accessed July 17, 2008).
- Delaware Valley Regional Planning Commission.
 - "Mansfield Township, Burlington County, Environmental Resource Inventory." November 2007.
 - A Teacher's Guide to the Watersheds of Gloucester County. September 2004.
- Evesham Fire-Rescue. "Historic Firehouse." 2006. Available online: www.eveshamfire.org/historic_firehouse.htm (Accessed July 3, 2008).
- Evesham Township. "About Evesham: Brief History of Evesham Township and its Village of Olde Marlton." [No date] Available online: www.evesham-nj.gov/about_evesham.htm (Accessed July 3, 2008).

Evesham Township. "Master Plan." Woodbury, NJ: The Waetzman Planning Group, 2006.

- Griscom, Lloyd E. "The Historic County of Burlington: The Native Indians." Mount Holly, New Jersey: The Burlington County Cultural & Heritage Commission, 1973. Available online: www.bcls.lib.nj.us/county/history/native.html (Accessed July 3, 2008).
- Katz, Matt. "Evesham: A Tale of Two Cities." Courier Post. 19 October 2006. Available online: http://courierpostonline.com/apps/pbcs.dll/article?AID=/20061019/SPECIAL20/610190369/-1/Evesham (Accessed July 8, 2008).
- Kraft, Herbert C. *The Lenape: Archaeology, History, and Ethnography*. Newark, New Jersey Historical Society, 1986.
- Laufer, Joe. "Quaker Heritage Trail: 91-mile self-guided driving tour of Burlington County, NJ." January 2008. Available online: www.burlcohistorian.com/QuakerTrailDirections.htm (Accessed July 3, 2008).
- Preservation Design Partnership. Cultural Resources Survey Update: Evesham Township, New Jersey. August 1996
- Rutgers Cartography Services. "Historical Railroad Maps of New Jersey." Available online: http://mapmaker.rutgers.edu/HISTORICALMAPS/RAILROADS/Railroads.html (Accessed July 3, 2008).

- West Jersey Chapter, National Railway Historical Society, Inc. *The Philadelphia, Marlton, and Medford Railroad Co. 1881-1931*. Palmyra, New Jersey: National Railway Historical Society, Inc., 1973.
- Widmer, Kemble. *The New Jersey Historical Series*, Vol. 19: The Geology and Geography of New Jersey. Princeton, NJ: D. Van Nostrand Company, 1964.
- Wirth, Edna. "Historic Village of Marlton Walking Tour. Historic Evesham Motor Tour." Evesham, NJ: Evesham Township Historic Preservation Commission, 1999.

SECTION 3: EVESHAM TOWNSHIP LOCATION, SIZE, AND LAND USE

Association of New Jersey Environmental Commissions (ANJEC):

- Acting Locally: Municipal Tools for Environmental Protection. Mendham, NJ: ANJEC, 2002.
- The Environmental Manual for Municipal Officials. Mendham, NJ: ANJEC, 1998.

Delaware Valley Regional Planning Commission.

- *Horizons: The Year 2025 Land Use and Transportation Plan for the Delaware Valley.* Delaware Valley Regional Planning Commission. www.dvrpc.org/LongRangePlan/2025.htm
- Locally Funded Open Space Programs. www.dvrpc.org/planning/environmental/openspace/local.htm
- *Conservation Element, Plumsted Township Master Plan,* Delaware Valley Regional Planning Commission, October 2003.
- Boyd, Howard. A Field Guide to the Pine Barrens of New Jersey: Its Flora, Fauna, Ecology, and Historic Sites. Medford, NJ: Plexus Publishing, Inc., 1991.
- Honachefsky, William B. *Ecologically Based Municipal Land Use Planning*. Boca Raton, FL: Lewis Publishers (CRC Press), 2000.

New Jersey Pinelands Commission.

- "The New Jersey Pinelands Commission." 2007. Available online: www.state.nj.us/pinelands/ (Accessed June 16, 2008).
- "The Pinelands National Reserve." 2007. Available online: www.state.nj.us/pinelands/reserve/ (Accessed June 16, 2008).
- "Pinelands Management Areas." 2005. Available online: www.state.nj.us/pinelands/infor/fact/areafacts.pdf (Accessed July 3, 2008).

SECTION 4: NATURAL RESOURCES

- Boyd, Howard. A Field Guide to the Pine Barrens of New Jersey: Its Flora, Fauna, Ecology, and Historic Sites. Medford, NJ: Plexus Publishing, Inc., 1991.
- Camden County Soil Conservation District. Cooper River Regional Stormwater Management Plan Guidance Document. 2004.
- Delaware Riverkeeper. "Cooper River Fact Sheet." [No date]. Available online: www.delawareriverkeeper.org/factsheets/cooper.html (Accessed July 3, 2008).
- Evesham Municipal Utilities Authority. "Annual Consumer Confidence Report." Available online: www.eveshammua.com/PDFs/CCR.pdf (Accessed July 3, 2008).
- Grant F. Walton Center for Remote Sensing and Spatial Analysis at Rutgers University. "Mapping New Jersey's Vernal Ponds." 5 August 2004. Available online: www.dbcrssa.rutgers.edu/ims/vernal/ (Accessed July 16, 2008).

- Jessup, Benjamin, Susan Moegenburg, Dean Bryson, and Victor Poretti. "Development of the New Jersey Pinelands Macroinvertebrate Index (PMI)." March 2005. Trenton, NJ: New Jersey Department of Environmental Protection. Available online: www.state.nj.us/dep/wms/bfbm/download/PMI_report.pdf (Accessed July 16, 2008).
- Laidig, Kim J., Pinelands Commission, and David M. Golden, NJDEP. Assessing Timber Rattlesnake Movements Near a Residential Development and Locating New hibernacula in the New Jersey Pinelands. New Lisbon, NJ: The Pinelands Commission, 2004
- Lathrop, Richard, Scott Hagg, and Tenley Conway. *Changing Land Use in the Mullica River Watershed: Past and Future Trends*. New Brunswick, New Jersey: Cook College Rutgers University CRSSA Technical Report, 2003. Available online: http://crssa.rutgers.edu/projects/lc/download/buildout/CRSSA_MullRiver_buildout_report.pdf (Accessed July 2, 2008).
- National Climatic Data Center, National Oceanic and Atmospheric Administration, U.S. Department of Commerce.
 "Climatography of the United States. Station: Moorestown, 1971-2000." February 2004. Available online: http://cdo.ncdc.noaa.gov/climatenormals/clim20/nj/285728.pdf (Accessed July 3, 2008).
 - "U.S. Climate Normals." 2005. Available online: http://cdo.ncdc.noaa.gov/cgibin/climatenormals/climatenormals.pl (Accessed July 3, 2008).
- New Jersey Audubon Society. "Rancocas Creek." Available online: www.njaudubon.org/Tools2.Net/IBBA/SiteDetails.aspx?sk=3148 (Accessed: July 2, 2008).

New Jersey Department of Environmental Protection.

- "2005 Air Quality Index Summary." Available online: www.state.nj.us/dep/airmon/aqi05.pdf (Accessed July 3, 2008).
- "2005 Network Summary." Available online: www.state.nj.us/dep/airmon/NET05.pdf (Accessed July 3, 2008).
- "2006 Integrated Water Quality Monitoring and Assessment Report." Available online: www.state.nj.us/dep/wms/bwqsa/docs/2006IntegratedReport.pdf (Accessed July 3, 2008).
- "2008 Draft Integrated Water Quality Monitoring and Assessment Report." Available online: www.state.nj.us/dep/wms/bwqsa/draft_2008_integrated_report.pdf (Accessed September 8, 2008).
- "Amendment to the Lower Delaware Water Quality Management Plan, Mercer County Water Quality Management Plan, Monmouth County Water Quality Management Plan, Ocean County Water Quality Management Plan, and Tri-County Water Quality Management Plan: Total Maximum Daily Loads for Fecal Coliform to Address 27 Streams in the Lower Delaware Water Region." Trenton, NJ: NJDEP, 2003. Available online: www.epa.gov/waters/tmdldocs/NJ-2003-Fecal%20Coliform-27%20Streams%20Lower%20Delaware%20Region.pdf (Accessed July 3, 2008).
- "Amendment to the Lower Delaware Water Quality Management Plan, Tri-County Water Quality Management Plan: Total Maximum Daily Loads for Fecal Coliform to Address 3 Streams in the Lower Delaware Water Region." Trenton, NJ: NJDEP, 2005. Available online: www.epa.gov/waters/tmdldocs/NJ-2005-FC-Lower_Delaware-TMDLDoc.pdf (Accessed July 2, 2008).
- "Amendment to the Tri-County Water Quality Management Plan." Trenton, NJ: NJDEP, 2004. Available online:www.epa.gov/waters/tmdldocs/NJ-2004-Phosphorus-Cooper%20River%20Watershed.pdf (Accessed July 2, 2008).
- Bureau of Freshwater and Biological Monitoring. "AMNET—Benthic Macroinvertebrate Study." 2008. Available online: www.state.nj.us/dep/wms/bfbm/amnet.html (Accessed July 3, 2008).
- "Rancocas State Park." 2007. Available online:
 - www.state.nj.us/dep/parksandforests/parks/rancocas.html (Accessed July 2, 2008).
- "Report on the Establishment of Total Maximum Daily Load (TMDL) For Phosphorus in Strawbridge Lake, Moorestown Township, Burlington County, NJ Amendment to the Tri-County Water Quality Management Plan." Trenton, NJ: NJDEP, 2000. Available online: www.nj.gov/dep/watershedmgt/DOCS/TMDL/FINAL-ST.pdf (Accessed July 2, 2008).

- "Watershed Management Area 14: Mullica." Available online: www.state.nj.us/dep/watershedmgt/wma14 info.htm (Accessed July 3, 2008).
- "Watershed Management Area 14: Mullica." Available online:
 - www.state.nj.us/dep/watershedmgt/DOCS/WMAFactsheets/WMA14.pdf (Accessed July 3, 2008). "Watershed Management Area 18: Lower Delaware." Available online:
 - www.state.nj.us/dep/watershedmgt/wma18_info.htm (Accessed July 3, 2008).
- "Watershed Management Area 19: Rancocas." Available online: www.state.nj.us/dep/watershedmgt/wma19_info.htm (Accessed July 3, 2008).
- "Governor's Environmental Excellence 2007 Award Winners." Available online: www.nj.gov/dep/eeawards/pastwin2007.html (Accessed July 8, 2008).
- Poretti, Victor and Dean Bryson. Bureau of Freshwater and Biological Monitoring. "Macroinvertebrate Index Development." Available online: www.state.nj.us/dep/wms/bfbm/vm/docs/Poretti-Vol_Conf_Pres.pdf (Accessed July 16, 2008).
- New Jersey Pinelands Commission. "Press Release: Pinelands Commission Study of Mullica River Watershed Provides Comprehensive Data on Health of Resources." New Lisbon, NJ: New Jersey Pinelands Commission, 2002. Available online: www.state.nj.us/pinelands/infor/news/PR%202002/mullica_rel.pdf (Accessed July 2, 2008).

Pinelands Preservation Alliance.

- "The Rancocas Watershed in the Pinelands." 2008. Southampton, NJ.
- "Improving Water Quality in the Rancocas Watershed Discussion Group on May 29, 2008." 2008. Southhampton, NJ.
- "Victory! Berlin Ordered to Shut Down Well." March 2004. Issue 2. Available online: www.pinelandsalliance.org/Pages/Pinelands%20Watch/PW%20Alerts/PW22.pdf (Accessed November 3, 2008).

Rancocas Conservancy. "About the Rancocas Creek Watershed." Available online: www.rancocasconservancy.org/watershed.html (Accessed July 2, 2008).

Rancocas Watershed PAC. "Welcome to the Rancocas Watershed." Available online: www.co.burlington.nj.us/rancocas/media/pdf/Watershed%2019.pdf (Accessed July 3, 2008).

Soil Survey Staff, Natural Resources Conservation Service, U.S. Department of Agriculture.

- "Hydric Soils." Available online: http://soils.usda.gov/use/hydric/ (Accessed July 3, 2008).
- "Soil Data Mart." Available online: http://soildatamart.nrcs.usda.gov/State.aspx (Accessed July 3, 2008).
- "Soil Series Name Search." Available online:

http://soils.usda.gov/technical/classification/osd/index.html (Accessed July 3, 2008).

U.S. Environmental Protection Agency.

- "New Jersey Coastal Plain Aquifer." 1988. Available online:
 - www.epa.gov/region2/water/aquifer/coast/coastpln.htm. (Accessed: July 3, 2008).
- What is Nonpoint Source Pollution? 2008. Available online: www.epa.gov/owow/nps/qa.html (Accessed July 11, 2008).

South Jersey Land and Water Trust. "Keep South Jersey Green!" April 2008. Available online: www.sjlandwater.org/ (Accessed June 2008).

New Jersey Department of Environmental Protection (NJDEP):

- Ambient Lake Monitoring Project. Bureau of Freshwater and Biological Monitoring. New Jersey Department of Environmental Protection. Division of Water Monitoring and Standards. www.state.nj.us/dep/wmm/bfbm/lakes.html.
- www.state.nj.us/dep/gis For Geographic Information System maps and table data.
- www.state.nj.us/dep/landuse For information on wetlands and flood hazard area regulations and permits.

- www.dbcrssa.rutgers.edu/ims/vernal – For mapping and data on Vernal Pools.

- www.state.nj.us/dep/dwq/database.htm --For information about NJPDES Active Permits
- www.state.nj.us/dep/dwq To reach the Division of Water Quality.
- The Clean Water Book: Lifestyle Choices for Water Resource Protection, Trenton, NJ, 1997.
- A Homeowner's Manual for Septic Systems, Division of Water Quality, Bureau of Nonpoint Pollution Control. Trenton, NJ, 1999.
- 2005 Air Quality Report. Trenton: NJDEP, 2005. www.state.nj.us/dep/airmon/05rpt.htm
- Aquifer Recharge Mapping www.state.nj.us/dep/njgs/enviroed/aqfrchrg.htm
- "New Jersey Private Well Testing Act Program." July 2008. Available online:
 - www.nj.gov/dep/pwta/pwta_report_final.pdf (Accessed November 3, 2008).
- New Jersey Natural Resources Conservation Service. "New Jersey Soils of Statewide Importance," September 24, 1990, available online at www.nj.nrcs.usda.gov/technical/soils/njfarmindex.html.

Nogaki, Jane (NJ Environmental Federation) to Robert Gallagher (Office of Wellfield Remediation, NJDEP). Personal e-mail communication. "RE: Evesham Township." November 6, 2008.

Rangelands West. Overview of the Clean Water Act. 27 August 2004 http://ag.arizona.edu/agnic/policy/cwahome.html.

Tedrow, J.C.F. "Greensand and Greensand Soils of New Jersey: A Review." Rutgers Cooperative Extension, 2002.

- U.S. Department of Agriculture.
 - Environmental Quality Incentives Program. Natural Resources Conservation Service,
 - www.nrcs.usda.gov/programs/eqip/

- Soil Survey of Burlington, New Jersey. Soil Conservation Service, in cooperation with N.J. Agricultural Experiment Station, Cook College, Rutgers, the State University, June 1962.

United States Environmental Protection Agency (EPA)

-EPA's Draft Report on the Environment 2003: Technical Document. EPA 600-R-03-050. Washington: EPA, 2003. www.epa.gov/indicators

-The Plain English Guide to the Clean Air Act. EPA-456/K-07-001. Washington: EPA, 2007.

-Air Quality Index Summary Report. www.epa.gov/air/data/reports.html

United States Geological Society (USGS).

-Water Resources. Site Information for the Nation. http://waterdata.usgs.gov/nwis/si -Water-Resources Investigations Report 90-4142. West Trenton, NJ, 1991.

Watt, Martha K. A Hydrologic Primer for New Jersey Watershed Management. West Trenton, NJ: U.S.Geological Survey, Water-Resources Investigation Report 00-4140. Available at http://nj.usgs.gov/publications/WRIR/00-4140.pdf

- Winter, Thomas, et al. *Ground Water and Surface Water: A Single Resource*. Denver, CO: U.S.Geological Survey, 1998.
- Zampella, Robert A., John F. Bunnell, Kim. J. Laidig, and Nicholas A. Procopio. *The Rancocas Creek Basin. A Report to the Pinelands Commission on the Status of Selected Aquatic and Wetland Resources.* New Lisbon, NJ: The Pinelands Commission, 2003.
- Zampella, Robert A., Nicholas A. Procopio III, Mariana U. Du Brul, and John F. Bunnell. An Ecological-Integrity Assessment of the New Jersey Pinelands. A Comprehensive Assessment of the Landscape and Aquatic and Wetland Systems of the Region. New Lisbon, NJ: The Pinelands Commission, April 2008.
- Zapecza, Otto S. Hydrogeologic Framework of the New Jersey Coastal Plain. U.S.Geological Survey Professional Paper 1404-B. Washington D.C: United States Government Printing Office, 1989.

SECTION 5: BIOLOGICAL RESOURCES

Arndt, Rudolf G. "Annotated checklist and Distribution of new Jersey Freshwater Fishes, with comments on Abundance." The Bulletin [of the] New Jersey Academy of Science, V. 49, No. 1, Spring, 2004.

New Jersey Division of Fish and Wildlife.

- "Barred Owl. Available online: www.state.nj.us/dep/fgw/ensp/pdf/end-thrtened/barredowl.pdf (Accessed July 3, 2008).
- "New Jersey's Landscape Project." 2008. Available online: www.state.nj.us/dep/fgw/ensp/landscape/index.htm (Accessed July 3, 2008).
- "Pine Barrens Treefrog." 2002. Available online: http://www.state.nj.us/dep/fgw/ensp/pdf/species/ pine_bbarrens_treefrog.pdf (Accessed July 3, 2008).
- "Redheaded Woodpecker." 2002. Available online: www.state.nj.us/dep/fgw/ensp/pdf/endthrtened/redhdwdpckr.pdf (Accessed July 3, 2008).
- "Red-shouldered Hawk." Available online: www.state.nj.us/dep/fgw/ensp/pdf/endthrtened/redshldhwk.pdf (Accessed July 3, 2008).
- "Timber Rattlesnake." Available online: www.state.nj.us/dep/fgw/ensp/pdf/endthrtened/tmbrrattler.pdf (Accessed July 3, 2008).
- Governor's Report on Deer Management in New Jersey. NJDEP, October 2004.

New Jersey Pinelands Commission.

- "Pinelands Image Library: Wildlife." Available online:
 - www.state.nj.us/pinelands/photo/wildlife/index.html (Accessed July 8, 2008).
- "Assessing Timber Rattlesnake Movements Near A Residential Development and Locating New Hibernacula in the New Jersey Pinelands." 2004. Pinelands Commission and NJDEP.

Pinelands Preservation Alliance.

- Gardening with Nature: A Guide to Native Plant Landscaping in the New Jersey Pinelands. Burlington County College op, 2008.
- "Sanctuary Update." Carleton Montgomery. *Inside the Pinelands*. October/November 2005. Volume 13, Number 1.
- "Pinelands Commission and Towns Move To Protect Pine Barrens in Evesham and Medford." Carleton Montgomery. February/March 2006. Volume 13, Number 3.
- Britton, Nathaniel, and Addison Brown. *An Illustrated Flora of the Northern United States and Canada*. New York: Dover, 1970.
- Brown, Lauren. Grasses: An Identification Guide. New York: Houghton Mifflin, 1979.
- Burton, Dr. Maurice, and Robert Burton, eds. *The International Wildlife Encyclopedia*: Vol. 5. New York: Marshall Cavendish, 1969.
- Caduto, Michael. *Pond and Brook: A Guide to Nature in Freshwater Environments*. Hanover: University Press of New England, 1990.
- Collins, Beryl Robichaud, and Karl H. Anderson. *Plant Communities of New Jersey: A Study in Landscape Diversity*. New Brunswick, NJ: Rutgers University Press, 1994.
- Commonwealth of Australia. Department of the Environment, Sport and Territories. Biodiversity Series Paper No. 1: Biodiversity and its Value. 1993.
- Dahl, T.E. Status and Trends of Wetlands in the Conterminous United States 1986 to 1997. Washington D.C.: U.S. Department of the Interior, U.S. Fish and Wildlife Service, 1991.

- Franklin Township Environmental Commission. Environmental Resource Inventory for Franklin Township, Gloucester New Jersey. Philadelphia, PA: DVRPC, February 2002.
- Food and Agricultural Organization of the United States. Biological Diversity in Food and Agriculture. 22 July 2004 www.fao.org/biodiversity/index.asp
- Martin, Alexander, Herbert Zim, and Arnold Nelson. American Wildlife and Plants. New York: Dover, 1951.
- Martine, Christopher T. *Trees of New Jersey and the Mid-Atlantic States*. Jackson, NJ: NJ Department of Environmental Protection, Division of Parks and Forestry, New Jersey Forest Service, 2003.
- Maryland Department of Natural Resources, Wildlife and Heritage Services. Swamp Pink. By Johanna Thomas. 16 July 2004 www.dnr.state.md.us/wildlife/swamppink.html
- New Jersey Department of Environmental Protection, Division of Fish, Game, and Wildlife. Governors Report on Deer Management in New Jersey. NJDEP, October 2004.
- New Jersey Department of Environmental Protection. New Jersey Stormwater Best Management Practices Manual. 23 April 2007. www.state.nj.us/dep/stormwater/bmp_manual2.htm
- New Jersey Pinelands Commission.
 - "Ecological-integrity Assessment: Report and Geospatial Data Downloads." 2008. Available online: www.state.nj.us/pinelands/science/eia/ (Accessed February 17, 2009).
 - "Kirkwood-Cohansey Project." 2008. Available online: www.state.nj.us/pinelands/science/kirkwood/ (Accessed February 17, 2009).
 - Zampella, R. A., J. F. Bunnell, K. J. Laidig, and N. A. Procopio. 2003. The Rancocas Creek Basin: A report to the Pinelands Commission on the status of selected aquatic and wetland resources. Available online: www.state.nj.us/pinelands/infor/reports/Rancocas%20Final%20Report.pdf Pinelands Commission, New Lisbon, NJ.
 - Bunnell, J. F., R. A. Zampella, R. G. Lathrop, and J. A. Bognar. 2001. Landscape changes in the Mullica River Basin. Available online: www.state.nj.us/pinelands/infor/reports/Mullica%20landscape%20paper%20B&W%20final.pdf Pinelands Commission, New Lisbon, NJ.
- Niles, L. J., M. Valent, J. Tash, and J. Myers. New Jersey's The Landscape Project: Wildlife Habitat Mapping for Community Land–Use Planning and Endangered species Conservation. Project report. Endangered and Nongame Species Program, New Jersey Division of Fish & Wildlife, NJ Department of Environmental Protection, 2001.

Nutty Birdwatcher. Eastern Forests: Pine Barrens and Pinelands. 30 Aug. 2004 www.birdnature.com/pines.html

- State of Connecticut. Department of Environmental Protection. Learn About CT's Wildlife. 15 Aug. 2004 www.dep.state.ct.us/burnatr/wildlife/learn.htm
- Stokes, Donald, and Lillian Stokes. *Stokes Nature Guides: A Guide to Bird Behavior Vol. III.* New York: Little, Brown and Company, 1989.
- Stokes, Donald and Lillian Stokes. *Stokes Nature Guides: Animal Tracking and Behavior*. New York: Little, Brown and Company, 1986.
- Tyning, Thomas F. Stokes Nature Guides: A Guide to Amphibians and Reptiles. Boston, MA: Little, Brown, and Company, 1990.
- Union of Concerned Scientists. Backgrounder: The Science of Biodiversity. 26 July 2004 www.ucsusa.org/global_environment/archive/page.cfm?pageID=392

U.S. Department of Agriculture.

- Important Trees of the Eastern Forest. Atlanta, GA: USDA, 1968.

Walsh, Joan, Vince Elia, Rich Kane, and Thomas Halliwell. *Birds of New Jersey*. Bernardsville, NJ. New Jersey Audubon Society, 1999.

Wernert, Susan, et. al., eds. Reader's Digest: North American Wildlife. Pleasantville, NY: Reader's Digest, 1982.

The Xerces Society. Why are Invertebrates Important? 30 Aug. 2004 http://xerces.org/why_conserve_inverts.htm

Zim, Herbert and Alexander Martin. *Trees: A Guide to Familiar American Trees*. New York: Simon and Schuster, 1956.

SECTION 6: THE BUILT ENVIRONMENT

Billy Casper Golf. "Indian Spring Country Club." Available online: www.indianspringgolf.com/ (Accessed July 3, 2008).

Delaware Valley Regional Planning Commission.

- "Analytical Data Report No. 14: Regional, County, and municipal Population and Employment Forecasts, 2005 - 2035." August 2007. Available online: www.dvrpc.org/reports/ADR14.pdf (Accessed July 3, 2008).
- Locally Funded Open Space Programs. 2007. Available online: www.dvrpc.org/planning/environmental/openspace/local.htm (Accessed July 3, 2008).

Evesham Municipal Utilities Authority.

- "Evesham Municipal Utilities Authority." Available online: /www.eveshammua.com/home.php (Accessed July 3, 2008).
- "History." Available online: www.eveshammua.com/history.php (Accessed July 3, 2008).
- "Annual Consumer Confidence Report." Available online: www.eveshammua.com/PDFs/CCR.pdf (Accessed July 3, 2008).

Evesham Township

- "About Evesham: Brief History of Evesham Township and its Village of Olde Marlton." [No date] Available online: www.evesham-nj.gov/about_evesham.htm (Accessed July 3, 2008).
- "Historic Preservation Commission." [No date] Available online: www.historicevesham.org/hpc/commission.htm (Accessed July 3, 2008).
- "Resolution 105-98."
- "Resolution 122-2000."

Evesham Township Community Development

- "Environmental Commission." Available online: www.twp.evesham.nj.us/community_dev_env.htm (Accessed July 3, 2008).
 - "The Shade Tree Commission." Available online:
 - http://www.twp.evesham.nj.us/community_dev_st.htm (Accessed July 3, 2008).

Evesham Township Department of Public Works. "Department of Public Works." Available online: www.twp.evesham.nj.us/dpw.htm (Accessed July 3, 2008).

Evesham Township Department of Recreation and Senior Services. "Department of Recreation and Senior Services." Available online: www.twp.evesham.nj.us/recreation_parks.htm (Accessed July 3, 2008).

- Evesham Township, Medford Township, the New Jersey Department of Environmental Protection, and the New Jersey Pinelands Commission. A Sub-Regional Resource Protection Plan for Southern Medford-Evesham Townships. April 2006.
- "Marlton, New Jersey Schools: 08053." Available online: http://new-jersey.schooltree.org/Burlington-County-Schools.html (Accessed July 3, 2008).
- Marlton Recreation Council. "About Us." 2006. Available online: www.marltonreccouncil.org/ (Accessed July 3, 2008).
- McCabe, Wayne T. & Kate Gordon. A Penny A View... an album of postcard views: ...Marlton, NJ. Historic Preservation Alternatives, Newton, NJ. 2001.
- New Jersey Department of Environmental Protection.
 - "Stormwater and Nonpoint Source Pollution." 2008. Available online: www.njstormwater.org (Accessed July 3, 2008).
- New Jersey Department of Transportation. Straight Line Diagrams 2007. State of New Jersey Department of Transportation. Available online: www.state.nj.us/transportation/refdata/sldiag/mileage_Burlington.pdf (Accessed July 2, 2008).
- New Jersey Division of Parks and Forestry. "Wharton State Forest." 2007. Available online:www.state.nj.us/dep/parksandforests/parks/wharton.html (Accessed July 3, 2008).
- New Jersey State Historic Preservation Office. "New Jersey and National Registers of Historic Places: Burlington County." 2007. Available online: www.nj.gov/dep/hpo/lidentify/lists/burlington.pdf (Accessed July 3, 2008).
- National Register of Historic Places, National Park Service. "National Register Research." Available online: www.nps.gov/nr/research/index.htm (Accessed July 3, 2008).
- U.S. Census Bureau. Your Gateway to Census 2000. www.census.gov/main/www/cen2000.html

SECTION 7: ENVIRONMENTAL ISSUES

Bender, Donald E.

- "The Nike Missile System: A Concise Historical Overview." Available online: http://alpha.fdu.edu/~bender/N-view.html (Accessed November 3, 2008).
- "Nike Missile Sites in New Jersey." Available online: http://alpha.fdu.edu/~bender/NYmsg.html (Accessed November 3, 2008).
- Boger, Peter. "STATE RESPONDS TO DAM FAILURES IN BURLINGTON COUNTY: DEP Will Reopen Loan Application Period for Dam Repair Funding." Trenton, NJ: New Jersey Department of Environmental Protection, July 13, 2004. Available online: www.state.nj.us/dep/newsrel/2004/04_0083.htm (Accessed July 16, 2008).
- Boger, Peter. "New Jersey Wins Round in Effort to Improve Dam Safety: Superior Court Ruling Demands Draining of Lake Behind Dam in Need of Repair." Trenton, NJ: New Jersey Department of Environmental Protection, August 6, 2004. Available online: www.state.nj.us/dep//newsrel/2004/04_0091.htm (Accessed July 16, 2008).

Delaware Valley Regional Planning Commission.

- *Lumberton Township, Burlington County, Environmental Resource Inventory.* Phila. PA. January 2007.

- Evesham Municipal Utilities Authority. "Water Works." Fall 2004. Available online: www.eveshammua.com/PDFs/EMUA1104.pdf (Accessed July 16, 2008).
- Holl, John. "After the Flood, A Deluge of Woes." July 25, 2004. New York Times. Available online: http://query.nytimes.com/gst/fullpage.html?res=9805E7D71F3AF936A15754C0A9629C8B63 (Accessed July 16, 2008).
- Interagency Waterway Infrastructure Improvement Task Force. "Findings of the Interagency Waterway Infrastructure Improvement Task Force." FEMA-1530 DR NJ. October 2004. Available online: www.nj.gov/dep/damsafety/task_force_find.pdf (Accessed July 16, 2008).
- Nogaki, Jane. "Re: Questions about site in Evesham." Email to Christina Arlt. 24 November 2008.

New Jersey Department of Environmental Protection.

- "Radiation Protection Program: Burlington County." 2004. Available online: www.nj.gov/dep/rpp/radon/ctytiera.htm#03 (Accessed: July 3, 2008).
 - Site Remediation Program. "Known Contaminated Sites—May 2008." 9 May 2008. www.nj.gov/dep/srp/kcsnj/
- Moroz, Jennifer. "Assessing failed dams; If standards were met, at least eight would have held." Philadelphia Inquirer. South Jersey Edition; Pg. B01. July 29, 2004.
- U.S. Environmental Protection Agency. "Ellis Property. New Jersey. EPA ID#: NJD980529085." 1983. Available online: www.epa.gov/region02/superfund/npl/0200620c.pdf (Accessed July 3, 2008).

New Jersey Department of Environmental Protection.

- Bureau of Underground Storage Tanks (BUST). 30 August 2004 www.nj.gov/dep/srp/bust/bust.htm

To learn more about a contaminated site, contact one of the lead agencies overseeing the case or visit the web site: www.state.nj.us/dep/srp/. Site Remediation and Waste Management, formerly known as the Site Remediation Program, is a program unit within NJDEP that provides financial aid and technical guidance in cleaning up the state's more serious contaminated sites that pose a danger to human health and the environment. SRWM maintains an inventory of 38,000 sites, of which 25,000 require no further remediation action.

Weinckoski, Ronald. "Aerohaven LF." Email to Christina Arlt. 26 November 2008.

CITATIONS

- P.L. 93-205. Federal Endangered Species Act of 1973 (ESA).
- P.L. 95-217. Federal Clean Water Act
- P.L. 96-510. Federal Comprehensive, Environmental Response, Compensations and Liability Act of 1980 (CERCLA).
- P.L. 105-312. Federal Migratory Bird Treaty Act of 1918.

N.J.S.A. 13:1B-15.151 et seq. New Jersey Endangered Plant Species Act.

N.J.S.A. 23:2A et seq. New Jersey Endangered and Nongame Species Conservation Act of 1973.

N.J.S.A. 58:10A-1 et seq. New Jersey Water Pollution Control Act.

N.J.S.A 58:16A-50 et seq. New Jersey Flood Hazard Area Control Act.

N.J.A.C. 7:7A et seq. New Jersey Freshwater Wetlands Protection Act Rules.

N.J.A.C 7:8 et seq. Stormwater Management Rules

N.J.A.C. 7:9B-1.12. New Jersey Surface Water Quality Standards.

N.J.A.C. 7:9E. Private Well Testing Act

N.J.A.C. 7:13 et seq. New Jersey Flood Hazard Area Control.

N.J.A.C. 7:14A-2 et seq. *New Jersey Pollution Discharge Elimination System – General Program Requirements.*

N.J.A.C 7:15 et seq. Water Quality Management Planning Rule

N.J.A.C. 10:1B. Open Public Records Act of 2002



APPENDICES

- Appendix A: Vernal Pools in Evesham Township
- Appendix B: Federal and State Conservation Programs for Farmers
- Appendix C: Private Well Testing Act
- Appendix D: Streamside Plants Documented in the Pineland Areas of Evesham Township

Appendix E: Vertebrate Animals Known or Probable in Evesham Township

- Appendix F: Endangered and Threatened Species in Evesham Township
- Appendix G: State Threatened and Endangered Species
- Appendix H: Partial Inventory of Locally Significant Historic Sites in Evesham, NJ

APPENDIX A: VERNAL POOLS IN EVESHAM TOWNSHIP

| Vernal Pool Status | X-Coordinate | Y-Coordinate |
|-----------------------------------|---------------|----------------|
| Potential vernal habitat location | 508902.718738 | 4403937.999910 |
| Potential vernal habitat location | 508873.624988 | 4404040.999910 |
| Potential vernal habitat location | 507404.093739 | 4412356.499910 |
| Potential vernal habitat location | 507193.437489 | 4412598.499910 |
| Potential vernal habitat location | 507320.749989 | 4412723.999910 |
| Potential vernal habitat location | 509236.503570 | 4413972.400910 |
| Potential vernal habitat location | 508370.372406 | 4414930.632340 |
| Potential vernal habitat location | 508619.677945 | 4416073.979130 |
| Potential vernal habitat location | 511475.720045 | 4416229.830290 |
| Potential vernal habitat location | 507863.057495 | 4417034.873060 |
| Potential vernal habitat location | 511554.566251 | 4418495.995290 |
| Potential vernal habitat location | 511266.611075 | 4418614.025670 |
| Vernal habitat location | 509420.593738 | 4409360.999910 |
| Vernal habitat location | 511629.178685 | 4416436.205700 |

Source: www.dbcrssa.rutgers.edu/ims/vernal

APPENDIX B: FEDERAL & STATE CONSERVATION PROGRAMS FOR FARMERS

Several financial and economic incentive programs, and technical assistance, are available to help farmers plan and use conservation practices on their farms. The United States Department of Agriculture Natural Resources Conservation Service (NRCS) has a Farm Service Agency office in Woodstown, Salem County, that serves Burlington County. NRCS staff members are available to work with farmers to help identify their conservation goals and then craft appropriate conservation plans to meet those goals.

Numerous programs provide financial incentives to help farmers voluntarily engage in these practices. Financial incentives can include rental payments to farmers for reserved land, easement payments, and cost sharing – up to 100% for some programs – to develop and follow conservation plans.

FEDERAL PROGRAMS

The **Conservation Reserve Program** (**CRP**) is offered by NRCS and administered by the Farm Service Agency. It provides technical and financial aid and gives farmers assistance in complying with federal, state and tribal environmental laws. The primary environmental goals of this program include reducing soil erosion, reducing sedimentation in streams and lakes, improving water quality, establishing wildlife habitat, and enhancing forest and wetland resources. Website: www.nrcs.usda.gov/programs/crp/.

The State of New Jersey partnered with the USDA to help farmers protect water quality by establishing a \$100 million Conservation Reserve Enhancement Program (CREP), which is the New Jersey version of the federal program. Under a joint agreement between the USDA and State of New Jersey, \$100 million in funding has been provided for New Jersey farmers to install stream buffers in order to reduce the flow of nonpoint source pollution into the state's waterways. Types of buffers to be installed include trees, shrubs, vegetative filter strips, contour grass strips, and grass waterways. Under the program, a landowner installs and maintains approved practices through a 10- or 15-year rental contract agreement. A landowner entering the state Farmland Preservation Program or Green Acres Program also may opt for a permanent easement under the Conservation Reserve Enhancement Program. This would provide additional payment for permanent maintenance of approved conservation practices. The program will pay landowners annual rental and incentive payments for participating in the program, as well as 100% of the cost to establish approved practices. Additional information can be found at www.fsa.usda.gov or contact the local Farm Services Agency (FSA) Office or Soil and Water Conservation District Office.

Another program targeted for wetlands preservation is called the **Wetlands Reserve Program (WRP)**. WRP is a voluntary resource conservation program that provides landowners with the opportunity to receive financial incentive to restore, protect and enhance wetlands in exchange for returning marginal land from agriculture. WRP is made possible by a reauthorization in the Food, Conservation and Energy Act of 2008, known as the Farm Bill. The program has three enrollment options: permanent easement, 30-year easement, or restoration cost-share agreement, which has a minimum 10-year commitment. Applications are accepted on a continuous basis and may be obtained and filed at any time. Please see the website for more details: www.nrcs.usda.gov/programs/wrp/.

The **Grassland Reserve Program** (**GRP**) is another conservation program authorized by the 2008 Farm Bill. GRP is a voluntary program that protects grasslands, pasturelands, and rangelands without prohibiting grazing. Participants voluntarily put limitations on the future use of their land while retaining the ability and right to conduct grazing practices, produce hay, mow or harvest for seed production, conduct fire rehabilitation, and construct firebreaks and fences. There are four enrollment options: permanent easement; 30-year easement; rental agreement, which is available in 10-, 15-, 20-, or 30-year contracts; and restoration agreement. Participants are compensated in different ways according to the enrollment option. For more information and application procedures, visit the GRP website: www.nrcs.usda.gov/programs/grp/.

The **Wildlife Habitat Incentives Program (WHIP)** is another USDA voluntary program, that targets landowners who want to preserve and protect fish and wildlife habitat on nonfederal lands. WHIP applicants develop a plan of operations outline conservation practices and implementation schedules. The NJ State Conservationist, in conjunction with the State Technical Committee, identifies and prioritizes plans that complement the goals and objectives of relevant fish and wildlife conservation initiative at the state, regional and national levels. If selected, a plan forms the basis of a cost-share agreement, lasting between 1 to 10 years. NRCS will pay for up to 75% of costs of implementing conservation practices that protect fish and wildlife habitat. For beginning farmers, socially disadvantaged or limited resource producers, NRCS will pay for up to 90% of costs. In New Jersey, a state plan has been developed that targets a number of priority habitat areas: pollinator habitat, grasslands habitat, disturbance-dependent habitat, bog turtle priority species habitat, wetland habitat and Delaware Bay priority habitat. For more information and application procedures, visit the NJ WHIP website: www.nj.nrcs.usda.gov/programs/whip/_

The Environmental Quality Incentives Program (EQIP) is also a part of the reauthorized Farm Bill of 2008. EQIP is a voluntary program that focuses on conservation that promotes both agricultural production and environmental quality. The program itself offers technical and financial assistance with installation and implementation of structural and management practices on agricultural land. EQIP features a minimum contract term compared to other programs, lasting a maximum of 10 years. Landowners are eligible for incentive and cost-share payments of up to 75% and sometimes up to 90%, while still engaging in livestock or agricultural production activities. For more information please visit the website: www.nrcs.usda.gov/programs/eqip.

The **Conservation Stewardship Program (CSP)** is a voluntary program administered by the NRCS that replaces the Conservation Security Program. This program is intended to promote conservation and improvement of soil, water, air, energy, plant and animal life, etc. on tribal and private working lands. Working lands refer to a variety of land types, including cropland, grassland, prairie land, improved pasture, and range land. In some cases, forested lands would also be included in this category. CSP is available in 50 states, as well as the Caribbean and Pacific Basin areas, and provides equal access to funding. For more information please visit the website: www.nrcs.usda.gov/programs/new_csp/csp.html.

The **Farm and Ranch Lands Protection Program (FRPP)** is a voluntary land conservation program that assists farmers in keeping their lands for agricultural purposes. FRPP provides matching funds to those provided by state, tribal, local government, or nongovernment organizations, offering farm and ranch protection programs designed to purchase conservation easements. The FRPP is managed by the NRCS. Conservation easements are purchased by the state, tribal, or local entity. A participating landowner agrees not to convert their land to nonagricultural uses, and to develop a conservation plan for any highly erodable lands. Landowners do, however, maintain all of their rights to utilize their land for agricultural purposes. For more information about FRPP, please visit the website: www.nrcs.usda.gov/programs/frpp/.

The federal Environmental Protection Agency (EPA) offers the **Strategic Agricultural Initiative**, an outreach program designed to demonstrate and facilitate the adoption of agricultural management practices that will enable growers to transition away from the use of high-risk pesticides. Funds are provided to projects that develop agricultural management practices that offer risk reductions to human health and the environment. For additional information visit <u>www.epa.gov/region02</u>.

The EPA also offers the Source Reduction Assistance Program, which prioritizes water conservation and the minimization of chemicals of concern, such as pesticides, endocrine disruptors, and fertilizers. For additional information visit <u>www.epa.gov/region02.</u>

The U.S. Fish and Wildlife offers technical and financial assistance to private landowners through the **Partners for Fish and Wildlife** Program. The owners restore wetlands, streams and river conditions, as well as other important fish and wildlife habitat, for federal trust species. More information is available at: http://njfieldoffice.fws.gov/partners.

STATE PROGRAMS

The **State Agricultural Development Committee (SADC) in New Jersey** has made soil and water conservation grants available as part of the Farmland Preservation Program. The grants give landowners up to 50% of costs associated with approved soil and water conservation projects. Farms are only eligible if they are already enrolled in a permanent or 8-year easement program. Soil projects can include measures to prevent or control erosion, control pollution on agricultural land, and improve water management for agricultural purposes. Projects must be completed within three years of SADC funding approval. However, under special circumstances the grant may be renewed for an additional year. For more information contact the local Soil Conservation District or the State Agricultural Development Committee at (609) 984-2504 or visit the website: www.state.nj.us/agriculture/sadc/sadc.htm for additional details.

The Landowner Incentive Program (LIP) is a preservation program for private landowners who wish to protect and conserve rare wildlife habitat and species. LIP is funded by the U.S. Fish and Wildlife Service and is administered by NJDEP's Division of Fish and Wildlife Endangered Nongame Species Program. Participating landowners receive both technical and financial assistance through this competitive grant program. Generally, a five-year minimum commitment is required and longer terms are preferred. A 25% cost-share is required of the landowner. While the LIP is seeking funding for additional habitat protection projects, it may be another year before grants are available. To learn more about the program in general visit the website: www.state.nj.us/dep/fgw/ensp/lip_prog.htm.

NJDEP's 319(h) Non-point Source Pollution Control Pass-through Grant Program provides financial assistance to reduce non-point source pollution through riparian

buffers, manufactured treatment devices, and other methods. (Applicant must be a government entity or a non-profit organization, but can partner with farmers.)

APPENDIX C: PRIVATE WELL TESTING ACT

The Private Well Testing Act (*N.J.S.A. 58:12A-26 et seq.*), passed in 2002 and administered by NJDEP, requires that well water be tested for contaminants when properties served by certain types of drinking water wells are sold or leased. The law does not prohibit the sale of property if the water fails one or more drinking water test standards. Rather, the fundamental goal of the PWTA is to ensure that purchasers and lessees of properties served by private potable wells are fully aware of the quality of the untreated drinking water sources prior to sale or lease. The state law allows the buyer and seller to determine which party will pay for the test, as well as what actions, if any, need to be taken if test results indicate a contaminant is present in the water above an applicable standard. However, individual county health rules may mandate that certain actions are required in order for a real estate transaction to be finalized.

The PWTA program requires that water be tested for primary contaminants (healthbased) and secondary parameters (aesthetic characteristics). Primary contaminants are contaminants that may cause a potential health risk if consumed on a regular basis above the established maximum contaminant level (MCL). New Jersey regulates 18 primary

contaminants, five more than federal EPA requirements. Primary contaminants include bacteriological (fecal coliform and *E. coli*), Volatile Organic Compounds (VOCs), inorganics (arsenic, lead, mercury, and nitrates), and Radiological (radium decay) substances. A certified laboratory must collect a water sample at a point before the water goes through any treatment. This sample represents the condition of the ground water in the aquifer, which may be different from water out of a kitchen faucet. Property owners may choose to also have the tap water tested to assure that filters or treatments are working effectively.

The PWTA program requires tests for three naturally occurring secondary parameters: pH, iron, and manganese. Secondary drinking water standards address aesthetics such as corrosivity, taste, and color, and testing for these parameters determines if water is suitable for laundering, plumbing, and showering. For example, due to the nature of soils and geology in southern New Jersey, the ground waters tend to be acidic (pH below 7), while ground waters in the northern part are neutral (pH=7) to basic (pH above 7). If the pH is too low (less than 6.5) water has a bitter metallic taste, and causes corrosion of pipes and fixtures. If the pH is too high (greater than 8.5) the water has a slippery feel, it tastes like soda, and deposits can form on plumbing fixtures.

Volatile Organic Compounds regulated by NJDEP

- Benzene
- Carbon Tetrachloride
- meta-Dichlorobenzene
- ortho-Dichlorobenzene
- para-Dichlorobenzene
- 1, 1-Dichloroethane
- 1, 2-Dichloroethane
- 1, 1-Dichloroethylene
- *cis* 1, 2-Dichloroethylene
- *trans* 1, 2-Dichloroethylene
- 1, 2-Dichloropropane
- Ethylbenzene
- Methyl tertiary butyl ether
- Methylene Chloride
- Monochlorobenzene
- Naphthalene
- Styrene
- 1, 1, 2, 2-Tetrachloroethane
- Tetrachloroethylene
- Toluene
- 1, 2, 4-Trichlorobenzene
- 1, 1, 1-Trichloroethane
- 1. 2. 2-Trichloroethane
- Trichloroethylene
- Vinyl Chloride
- Xylenes (Total)

Test results are reported by the lab to the person who requested the testing, to NJDEP, and to the local health authority. Suspicious or unexpected results are neither confirmed nor verified by NJDEP. Local health authorities will investigate suspect results, if necessary.

In February 2004, NJDEP released an online report summarizing the initial well test results reported to the agency during the PWTA program's first six months (September 2002 to March 2003). Results for 5,179 wells are included, which represent approximately 1% of private wells used as potable water supplies in New Jersey. The compilation of water test results is organized by county and municipality but does not include the names of specific property owners, their addresses, or well locations, because releasing that information is prohibited by law. About 92% of the 5,179 wells passed all the required (health-based) standards, with the exception of lead. Of the 8% (417 wells) of wells sampled that exceeded the maximum contaminant level for primary contaminants, the most common reason for failure statewide was nitrate (inorganics), followed by fecal coliform (bacteriological), and VOCs. Nitrates are found in groundwater due to a number of factors, including natural deposits, runoff from fertilizer, leaching from septic tanks, and from sewage pipes.

More wells in northern New Jersey were found to have fecal coliform or *E. coli* bacteria than in southern New Jersey. The northern/southern difference is probably due to the different geology in these regions. Northern New Jersey is characterized by limestone subject to solution cavities, fractured bedrock, or gravel water-bearing zones, while the southern part of the state is composed mainly of coastal plain sand and gravel, which appears to provide better protection of groundwater from fecal contaminants.

For those wells in the counties where mercury testing is required, 14 wells failed for mercury. Nine southern counties, including Gloucester, Camden, Burlington, and Salem, are required to test for mercury, which has been linked to neurological problems.

APPENDIX D: STREAMSIDE PLANTS DOCUMENTED IN PINELAND AREAS OF EVESHAM TOWNSHIP

| Scientific Name | Common Name |
|---------------------------|---------------------------------|
| Acer rubrum | red maple |
| Ailanthus altissima | tree of heaven |
| Alnus serrulata | azel alder |
| Amelanchier canadensis | anadian serviceberry |
| Apios americana | groundnut |
| Apocynum cannabinum | Indianhemp |
| Arisaema triphyllum | Jack in the pulpit |
| Aronia arbutifolia | Red Chokeberry |
| Asclepias incarnata | swamp milkweed |
| Aster nemoralis | bog aster |
| Aster racemosus | white aster |
| Bidens coronata | crowned beggarticks |
| Bidens frondosa | devil's beggartick |
| Bidens laevis | smooth beggartick |
| Boehmeria cylindrica | smallspike false nettle |
| Botrychium dissectum | cutleaf grapefern |
| Callitriche heterophylla | twoheaded water-starwort |
| Carex canescens | silvery sedge |
| Carex debilis | white edge sedge |
| Carex lurida | shallow sedge |
| Carex striata | Walter's sedge or tussock sedge |
| Carya sp | hickory |
| Catalpa bignonioides | southern catalpa |
| Cephalanthus occidentalis | common buttonbush |
| Chamaecyparis thyoides | Atlantic white cedar |
| Chamaedaphne calyculata | leatherleaf |
| Chasmanthium laxum | slender woodoats |
| Cinna arundinacea | sweet woodreed |
| Clethra alnifolia | coastal sweetpepperbush |
| Commelina communis | Asiatic dayflower |
| Cornus amomum | silky dogwood |
| Cuscuta sp | dodder |
| Cyperus strigosus | strawcolored flatsedge |
| Decodon verticillatus | swamp loosestrife |
| Dioscorea villosa | wild yam |
| Drosera intermedia | spoonleaf sundew |
| Dulichium arundinaceum | threeway sedge |
| Echinochloa muricata | rough barnyardgrass |
| Eleocharis acicularis | needle spikerush |
| Erechtites hieracifolia | American burnweed |
| Eubotrys racemosa | swamp doghobble |
| Eupatorium dubium | coastalplain joepyeweed |
| Eupatorium leucolepis | justiceweed |
| Eupatorium rotundifolium | roundleaf thoroughwort |
| Eupatorium rugosum | white snakeroot |
| Fraxinus pennsylvanica | green ash |
| Galium tinctorium | stiff marsh bedstraw |

| Scientific Name | Common Name |
|-----------------------------|-------------------------------|
| Gaylussacia dumosa | dwarf huckleberry |
| Glechoma hederacea | ground ivy |
| Glyceria obtusa | Atlantic mannagrass |
| Helonias bullata | Swamp pink |
| Hypericum canadense | lesser Canadian St. Johnswort |
| Hypericum densiflorum | bushy St. Johnswort |
| Ilex laevigata | smooth winterberry |
| Ilex verticillata | common winterberry |
| Impatiens capensis | jewelweed |
| Iris versicolor | harlequin blueflag |
| Itea virginica | Virginia sweetspire |
| Juglans nigra | black walnut |
| Juncus canadensis | Canadian rush |
| Juncus effusus | common rush |
| Kalmia latifolia | mountain laurel |
| Leersia oryzoides | rice cutgrass |
| Lindera benzoin | northern spicebush |
| Liquidambar styraciflua | sweetgum |
| Liriodendron tulipifera | tuliptree, yellow poplar |
| Lobelia canbyi | Canby's lobelia |
| Lonicera japonica | Japanese honeysuckle |
| Ludwigia alternifolia | seedbox |
| Ludwigia palustris | marsh seedbox |
| Lycopus uniflorus | northern bugleweed |
| Lycopus virginicus | Virginia water horehound |
| Lysimachia terrestris | earth loosestrife |
| Magnolia virginiana | sweetbay |
| Microstegium vimineum | Nepalese browntop |
| Mikania scandens | climbing hempvine |
| Mimulus ringens | Allegheny monkeyflower |
| Mitchella repens | partridgeberry |
| Morus rubra | red mulberry |
| Nuphar variegata | varigated yellow pond-lily |
| Nyssa sylvatica | tupelo, blackgum |
| Onoclea sensibilis | sensitive fern |
| Osmunda cinnamomea | cinnamon fern |
| Oxalis sp | wood sorrel |
| Panicum clandestinum | deertongue |
| Parthenocissus quinquefolia | Virginia creeper |
| Peltandra virginica | green arrow arum |
| Phalaris arundinacea | reed canarygrass |
| Phragmites australis | common reed |
| Picea abies | Norway spruce |
| Pilea pumila | Canadian clearweed |
| Pinus rigida | pitch pine |
| Platanus occidentalis | American sycamore |
| Polygonum arifolium | halberdleaf tearthumb |
| Polygonum cespitosum | cepitose knotweed |
| Polygonum cuspidatum | Japanese knotweed |
| Polygonum persicaria | spotted ladysthumb |
| Polygonum punctatum | dotted smartweed |
| Polygonum sagittatum | arrowleaf tearthumb |

| tamogeton diversifolius tamogeton epihydrus unus serotina ercus alba exia virginica | hair-like pondweed ribbonleaf pondweed black cherry white oak handsome Harry swamp azalea bristly dewberry |
|---|--|
| inus serotina ercus alba exia virginica | black cherry white oak handsome Harry swamp azalea bristly dewberry |
| ercus alba exia virginica | white oak handsome Harry swamp azalea bristly dewberry |
| exia virginica | handsome Harry swamp azalea bristly dewberry |
| | swamp azalea bristly dewberry |
| 1 1 1 . | bristly dewberry |
| ododendron viscosum | |
| bus hispidus | |
| bus sp | blackberry |
| ix sp | willow |
| nbucus canadensis | American black elderberry |
| nicula canadensis | Canadian blacksnakeroot |
| rpus cyperinus | woolgrass |
| itellaria lateriflora | blue skullcap |
| ilax rotundifolia | roundleaf greenbrier |
| anum nigrum | black nightshade |
| idago rugosa | wrinkleleaf goldenrod |
| arganium americanum | American bur-reed |
| raea alba var latifolia | white meadowsweet |
| nplocarpus foetidus | skunk cabbage |
| alictrum pubescens | king of the meadow |
| elypteris palustris | eastern marsh fern |
| elypteris simulata | bog fern |
| cicodendron radicans | eastern poison ivy |
| adenum virginicum | Virginia marsh St. Johnswort |
| oha latifolia | broadleaf cattail |
| ia subulata | zigzag bladderwort |
| ccinium corymbosum | highbush blueberry |
| urnum dentatum | southern arrowwood |
| la lanceolata | bog white violet |
| is labrusca | fox grape |
| odwardia areolata | netted chainfern |

Source: Zampella, Robert A., John F. Bunnell, Kim J. Laidig, and Nicholas A. Procopio. *The Rancocas Creek Basin. A Report to the Pinelands Commission on the Status of Selected Aquatic and Wetland Resources.* New Lisbon, NJ: The Pinelands Commission, 2003.

APPENDIX E: VERTEBRATE ANIMALS KNOWN OR PROBABLE IN EVESHAM TOWNSHIP

| MAMMALS | | | |
|--------------------|-----------------------------|------------------------|--|
| Species | General Habitat | Township Locations | |
| | | | |
| Opossum | All Habitats | Throughout | |
| Short-tailed Shrew | Woodlands | Throughout | |
| Eastern Mole | Uplands | Throughout | |
| Star-nosed Mole | Uplands | Throughout, Occasional | |
| Little Brown Bat | Uplands | Throughout | |
| Eastern Pipistrel | Uplands | Throughout | |
| Eastern Cottontail | All Habitats | Throughout, Common | |
| Eastern Chipmunk | Woodlands | Throughout | |
| Woodchuck | Woodlands and Fields | Throughout | |
| Gray Squirrel | Woodlands | Throughout, Common | |
| White-footed Mouse | Woodlands | Throughout | |
| Jumping Mouse | Fields | Throughout | |
| Meadow Vole | Open Fields | Throughout | |
| Red-backed Vole | Woodlands | Throughout | |
| Muskrat | Wetlands | Throughout | |
| Brown Rat | Wetlands, Homes, Farms | Throughout | |
| House Mouse | Homes and residential areas | Throughout | |
| Red Fox | All Habitats | Throughout | |
| Raccoon | All Habitats | Throughout, Common | |
| Long-tailed Weasel | Wetlands | Throughout | |
| Striped Skunk | Uplands | Throughout, Common | |
| White-tailed Deer | All Habitats | Throughout, Common | |
| Mink | Wetlands | Throughout | |
| Coyote | Woodlands and Fields | Throughout | |

| REPTILES | | | |
|--------------------------|-------------------------------|--------------------|--|
| Species | General Habitat | Township Locations | |
| | | | |
| Common Snapping Turtle | Ponds and Lakes | Throughout | |
| Stinkpot Turtle | Wetlands | Throughout | |
| Spotted Turtle | Freshwater Wetlands and Ponds | Throughout | |
| Eastern Box Turtle | Uplands | Throughout | |
| Red-bellied Turtle | Lakes and Ponds | Throughout | |
| Eastern Painted Turtle | Lakes and Ponds | Throughout | |
| Northern Fence Lizard | Uplands | Throughout | |
| Northern pine snake | Uplands | Threatened - NJ | |
| Northern Water Snake | Wetlands | Throughout | |
| Garter Snake | All Habitats | Throughout | |
| Eastern Ribbon Snake | Wetlands | Throughout | |
| Southern Ring neck Snake | Woodlands | Throughout | |
| Northern Black Racer | Edge of Woodlands | Throughout | |
| Rough Green Snake | Woodlands | Throughout | |
| Black Rat Snake | All Habitats | Throughout | |
| Timber Rattlesnake | Pinelands | Endangered - NJ | |

| AMPHIBIANS | | |
|------------------------|-----------------|---|
| Species | General Habitat | Township Locations |
| | | |
| Carpenter frog | | Documented occurrence; Black Run bog |
| | | - upper, Kettle Run at camp Kettle Run |
| | | Documented occurrence: Lady's Lake, |
| Fowler's Toad | | Kettle Run above Hopewell Road, Haynes |
| | | Creek tributary above Kettle Run Road |
| | | Documented occurrence: Mullica River |
| Northern Spring Peeper | | impoundment above Jackson-Medford |
| | | Road (Lady's Lake) |
| | | Documented occurrence: Mullica River |
| | | impoundment above Jackson-Medford |
| | | Road (Lady's Lake); Jennings Lake; Black |
| Green Frog | | Run Bog - upper; Kettle Run |
| - | | impoundment above Georgia O'Keefe |
| | | Way; Kettle Run above Hopewell Road; Kettle Run at camp Kettle Run; Haynes |
| | | Creek tributary above Kettle Run Road |
| Northern gray treefrog | | possible |
| Pine Barrens Treefrog | | Pinelands |
| | | Documented occurrence: Mullica River |
| | | impoundment above Jackson-Medford |
| | | Road (Lady's Lake); Barton Run |
| Dullfrog | | Impoundment above Tuckerton Road; |
| Bullfrog | | Jennings Lake; Black Run Bog - upper; |
| | | Kettle Run above Hopewell Road; Kettle |
| | | Run at camp Kettle Run; Haynes Creek |
| | | tributary above Kettle Run Road |
| Southern leopard frog | | possible |

| FISH | | | |
|------------------------|---------------------------|----------------------------|--|
| Species | General Habitat | Township Locations | |
| | | | |
| American eel | Rivers and streams | Throughout | |
| Goldfish | Lakes | Throughout | |
| Grass Carp | Rivers and streams | Throughout | |
| Satinfin shiner | Rivers and streams | Rancocas, Pennsauken Creek | |
| Spotfin shiner | Rivers and streams | Rancocas | |
| Common carp | Rivers and streams, Lakes | Rancocas, Pennsauken Creek | |
| Eastern silvery minnow | Rivers and streams | Pennsauken Creek | |
| Common shiner | Rivers and streams | Rancocas | |
| Golden shiner | Rivers and streams | Documented PC | |
| Ironcolor shiner | Rivers and streams | Rancocas, Pennsauken Creek | |
| Spottail shiner | Rivers and streams | Rancocas | |
| Swallowtail shiner | Rivers and streams | Rancocas | |
| Blacknose dace | Rivers and streams | Rancocas | |
| White sucker | Rivers and streams | Rancocas, Pennsauken Creek | |
| Creek chubsucker | Rivers and streams | Documented PC | |
| White catfish | Rivers and streams | Rancocas | |
| Yellow bullhead | Rivers and streams | Documented PC | |
| Brown bullhead | Rivers and streams | Documented PC | |
| Tadpole madtom | Rivers and streams | Documented PC | |

| Redfin pickerel | Rivers and streams | Documented PC |
|---------------------|--|--|
| Chain pickerel | Rivers and streams | Documented PC |
| Eastern mudminnow | Rivers and streams | Throughout |
| Pirate perch | Rivers and streams | Documented PC |
| Banded killifish | Rivers and streams | Mullica River |
| Mud sunfish | Rivers and streams | Throughout |
| Blackbanded sunfish | Rivers and streams | Throughout |
| Bluespotted sunfish | Rivers and streams | Documented PC |
| Banded sunfish | Rivers and streams | Documented PC |
| Redbreast sunfish | Rivers and streams | Documented PC |
| Pumpkinseed | Rivers and streams | Documented PC |
| Bluegill | Rivers and streams | Documented PC |
| Largemouth bass | Rivers and streams | Documented PC |
| White crappie | Rivers and streams | Rancocas |
| Black crappie | Rivers and streams | Documented PC |
| Swamp darter | Rivers and streams | Documented PC |
| Tessellated darter | Rivers and streams | Documented PC |
| Yellow perch | Rivers and streams | Rancocas |
| | rt on Rudolph Arndt's Annotated Checkl Pinelands Commission ("Documented PO | ist (see Sources) and reflects historical records as well as \mathbb{C}^{n}). |

| BIRDS | | | |
|---------------------------|--------------------------------|---|-------------------------------|
| Species | General Habitat | Preferred Habitat/Township Sightings | Status in South Jersey* |
| : | * B = Breeding; M = Migrant; W | = Winter; R = Year-round resident | |
| Pied-bill grebe | Lakes, ponds | Kings Grant lake | B - Scattered Locations; W |
| Double-crested cormorant | Open water | Kings Grant lake – Spring & fall | В |
| Great blue heron | Open marsh, lake edges | | В |
| Great egret | Open marsh, lake edges | Occasional visitor | В |
| Snowy egret | Open marsh, lake edges | Migrant in Evesham | B - Coast & Del. R. |
| Green heron | Open marsh, lake edges | | В |
| Black-crowned night heron | Open marsh, lake edges | Occasional visitor | В |
| Black vulture | Open fields | Nest in Evesham | R |
| Turkey vulture | Open fields, woodlands | Found in Pinelands | R |
| Snow goose | Open farm fields | Winter migrant in fields | W & M |
| Canada goose | Open water, fields | | R |
| Mute swan | Open water | Large lakes | R |
| Wood duck | Forested wetlands | Need tree cavities or nest boxes for breeding; rare in winter | R |
| Gadwall | Open water | Winter migrant | W |
| American wigeon | Open water | Winter migrant | W |
| Black duck | Marsh, lakes | | R |
| Mallard | Open water, marshes | | R |
| Blue-winged teal | Wetlands | Winter Migrant | В |
| Northern shoveler | Open water | Winter migrant | W |
| Northern pintail | Open water, | Winter migrant | W |
| Green-winged teal | Wetlands | Winter Migrant | W |
| Ring-necked duck | Open water | Winter migrant | W |
| Lesser scaup | Open water | Winter migrant | W |

| Species | General habitat | Preferred habitat/township sightings | Status In South Jersey* |
|-------------------------|---|---|----------------------------|
| Bufflehead | Open water | Winter migrant | W |
| Hooded merganser | Open water | Winter migrant | W |
| Common merganser | Open water | Winter migrant | W |
| Ruddy duck | Open water | Winter migrant | W |
| Osprey | Open water | Lakes and ponds | В |
| | | May be nesting in Evesham, near | |
| Bald eagle | Lakes, waterways, open fields | Kings Grant | R |
| Northern harrier | Open fields, marshes | | R |
| | | | B - Mostly North |
| Sharp-shinned hawk | Woodlands | Migrant & Winter most likely | Jersey |
| | | Coniferous & mixed forests including wet forests; usually near | |
| Cooper's hawk | Woodlands | water | R |
| Red-shouldered hawk | Wet forests - deciduous | Usually near water; endangered | R |
| Broad-winged hawk | Woodlands | Pinelands forests | В |
| 0 | Open areas, woodlands, urbanized | | |
| Red-tailed hawk | areas | Most common hawk | R |
| American kestrel | Open fields, farmland | Summer; have declined | R |
| Merlin | Open fields near trees | Uncommon migrant | M & W |
| Peregrine falcon | Near water | Uncommon | R |
| Ringed-neck pheasant | Old fields, farms | Released; otherwise uncommon esp in Pinelands | R |
| Wild turkey | Open fields, woodlands | Becoming common | R |
| Northern bobwhite | Old field, brushy areas, woodlands | Has declined | R |
| American coot | Ponds and lakes, marshes | Kings Grant lake | W |
| Killdeer | Open areas, farmland, parking lots | Bare ground | R |
| Greater yellowlegs | Lake edges, mudflats | Summer/fall migrant | M |
| Lesser yellowlegs | Lake edges, mudflats | Summer/fall migrant | M & W |
| Solitary sandpiper | Lake edges, mudflats, pond edges | Summer/fall migrant; uncommon | M |
| Spotted sandpiper | Lake and pond edges, streams | Uncommon | B |
| Least sandpiper | Lake edges, mudflats | Spring & fall migrant | M |
| American woodcock | Wet forests; woodland edges | Spring & fair inigrant | R |
| Laughing gull | Open water, parking lots | Summer visitor | B - NJ Coast |
| Ring-billed gull | Open water, parking lots | Winter visitor in Evesham | W |
| Herring gull | Open water, dumps, parking lots | Winter visitor in Evesham | R |
| Great black-backed gull | Open water, mudflats | Winter visitor in Evesham | R on Coast |
| Rock dove | Houses and bridges | Residential areas | R |
| Mourning dove | Suburbs, farmland, woodlands | Common; often on overhead wires | R |
| Black-billed cuckoo | Woodlands, shrub thickets | Like large unbroken forests | B |
| Yellow-billed cuckoo | Woodlands, dense thickets | Pinelands | B |
| Barn owl | Farmland | Uncommon | R |
| Eastern screech owl | Woodlands | Forest edges; open fields near forests | R |
| Great horned owl | Woodlands | Woods; fields; forest edges | R |
| Barred owl | Wet forests | NJ threatened status | R |
| | | | Γ |
| Saw-whet owl | Mixed deciduous & coniferous woods | Uncommon breeder; sightings in Pinelands | R |
| Common nighthawk | Cities and towns; pastures; open fields | Nest on flat gravel roofs; summer evening sky | B & M |

| Species | General habitat | Preferred habitat/township sightings | Status In South Jersey* |
|-------------------------------|--------------------------------------|---|--------------------------------------|
| Whip-poor-will | Mixed pine and deciduous woods | | В |
| Chimney swift | Residential areas | Bridges, house chimneys | В |
| Ruby-throated hummingbird | Woodlands and fields | Woodland edges; feeders | B & M |
| Belted kingfisher | Open water | Rare in winter | R |
| Red-headed woodpecker | Upland forest | Open, dry, mixed woodlands - NJ threatened species | R |
| Red-bellied woodpecker | Woodlands | Common winter visitor at feeders | R |
| Yellow-bellied sapsucker | Woodlands | More likely as fall migrant but uncommon | M & W |
| Downy woodpecker | Woodlands | Frequently at feeders | R |
| Hairy woodpecker | Woodlands | Mature woods - uncommon | R |
| Northern flicker | Woodlands | Woods with openings - common | R |
| Eastern wood peewee | Woodlands | Upland woods | В |
| Willow flycatcher | Old fields, brush, near bogs | Wetland forests | В |
| Alder flycatcher | Old fields, brush; near bogs | Wetland forests | B - North Jersey |
| Least flycatcher | Woodlands | Mature forest; forest edges | B - North Jersey M |
| Acadian flycatcher | Woodlands | Nests In Kings Grant II and Hamilton Georgetown | В |
| Eastern phoebe | Woodlands; near houses | Nests on man-made structures | В |
| Great crested flycatcher | Woodlands | Upland mature deciduous forests | B & M |
| Eastern kingbird | Fields, farmland; often near water | | В |
| Warbling vireo | Open woodlands, near streams & ponds | Nests in Evesham | B - Mostly North Jersey |
| White eyed vireo | Woodlands; edges; brushy areas | | В |
| Red-eyed vireo | Woodlands | | В |
| Yellow-throated vireo | Woodlands - deciduous or mixed | Forest edges; uncommon | B - More Abundant In North Jersey |
| Blue jay | Woodland | Common | R |
| American crow | All habitats | Common | R |
| Fish crow | All habitats | Near water | R |
| Purple martin | Open fields, wetlands | Agricultural & some suburban areas; nests only in man-made boxes | В |
| | Open fields; over water; open | | |
| Tree swallow | woods | Nests in birdhouses and cavities | В |
| Barn swallow | Buildings, bridges | Nests in man-made structures | В |
| Northern rough-winged swallow | Buildings, bridges, streambanks | Locally common | В |
| Bank swallow | Open fields; gravel pits; sand dunes | Locally common; nest in colonies | В |
| Carolina chickadee | Woodlands | Common | R |
| Tufted titmouse | Woodlands | Common | R |
| Red-breasted nuthatch | Coniferous woodlands | Largely a winter resident | М |
| White breasted nuthatch | Woodlands; feeders | | R |
| Brown creeper | Woodlands | Pinelands forests; migrants in yards, forest edges | B & M |
| Carolina wren | Edge of woodlands; yards | | В |
| House wren | Edge habitat altered by man | | В |

| Species | General habitat | Preferred habitat/township sightings | Status In South Jersey* |
|------------------------------|---|---|-------------------------------------|
| Winter wren | Woodlands | Winter migrant | B - North Jersey |
| Golden-crowned kinglet | Woodlands | Winter migrant | B - North Jersey |
| Ruby-crowned kinglet | Edge of woodlands | Fall migrant | М |
| Blue-gray gnatcatcher | Woodlands | Nests in deciduous trees within Pinelands | В |
| Eastern bluebird | Edge of woodlands; fields | | R |
| Veery | Woodlands | Most likely seen as migrant | В |
| Hermit thrush | Woodlands | Migrant | М |
| Gray-cheeked thrush | Woodlands | Migrant | М |
| Swainson's thrush | Woodlands | Migrant | М |
| Wood thrush | Woodlands | Deciduous upland and wet woods | В |
| American robin | Edge of woodlands, parks, suburbs | May leave in winter if it's severe | R |
| Catbird | Edge of woodlands, brushy areas | Common | В |
| Mockingbird | Suburbs, open areas, parks, yards | Common | В |
| Brown thrasher | All habitats | Brushy areas, forest edges, hedgerows | В |
| European starling | Old fields, developed areas, woodland edges | Very common | R |
| American pipit | Open fields | | М |
| Cedar waxwing | Upland forest | B - mixed woods; fairly common in Pinelands | R |
| Blue-winged warbler | Woodlands | Forest edges | В |
| Golden-winged warbler | Brushy areas | Uncommon | B – North Jersey |
| Nashville warbler | Woodlands, gardens | Shrubby woods | M |
| Northern parula warbler | Woodlands | Large tracts of wet forests, deciduous or mixed | В |
| | | Adjacent to marshes, ponds & | |
| Yellow warbler | Wet brushy areas | streams | В |
| Chestnut-sided warbler | Brushy areas, old fields, orchards | Migrant | B - North NJ |
| Magnolia warbler | Woodlands, brushy areas | Coniferous forests | M & Early W |
| Black-throated blue warbler | Woodlands | Migrant | B - North NJ |
| Yellow-rumped warbler | Woodlands; brushy areas | Winter resident- dunes, field edges among shrubs | M & W |
| Black-throated green warbler | Woodlands, esp. Coniferous | Mostly migrant in Evesham | B - North NJ & Eastern Pinelands |
| Blackburnian warbler | Woodlands | Migrant - coniferous forests | B - North NJ; M |
| | | Moist mixed oak-pine forests; | B - Eastern Pinelands & |
| Yellow-throated warbler | Wet woodlands | probably migrant in Evesham | Bayshore Area |
| Pine warbler | Woodlands | OPEN PINE OR MIXED FOREST | B |
| Prairie warbler | Old fields, woodland edges | Pinelands | B |
| Palm warbler | Weedy fields, marsh edges | Migrant | M, Possibly W |
| Bay-breasted warbler | Woodlands | Migrant | M |
| Blackpoll warbler | Woodlands; forest edges | Fall migrant | M |
| Black and white warbler | Woodlands | Pineland forests | В |
| American redstart | Woodlands | Deciduous wet forests but more common in fall | B & M |

| Species | General habitat | Preferred habitat/township sightings | Status In South Jersey* |
|------------------------|---|--|---|
| Prothonotary warbler | Woodlands | Wet forests - Pinelands | В |
| • | | Wooded slopes; forested ravines; | |
| Worm-eating warbler | Woodlands | require large unbroken forest | В |
| Ovenbird | Woodlands | Dry deciduous or mixed forests | В |
| Northern waterthrush | Woodlands | Wet woodlands & brushy bogs | B – Pinelands, White Cedar Swamps |
| Louisiana waterthrush | Woodlands | Along streams | B - Limited - Western Pinelands |
| Kentucky warbler | Woodlands | Wet deciduous forests | B - Patchy |
| Connecticut warbler | Woodlands | Fall migrant | M |
| Mourning warbler | Woodlands | Fall migrant | M |
| Canada warbler | Woodlands | Migrant | B - North NJ; M |
| Common yellowthroat | Brushy & marshy areas | Low, wet open areas; forest edges; wet forest understory | B |
| Hooded warbler | Woodlands | Wet deciduous forests, esp with laurel understory; Pinelands, white cedar swamps | В |
| | Woodialids | Fallow farm fields, brushy areas, | В |
| Yellow-breasted chat | Old fields, open areas | hedgerows, marsh edges | B - Not Common |
| Summer tanager | Woodlands | Mixed pine and deciduous forest; western pinelands | В |
| Scarlet tanager | Woodlands | Upland deciduous or mixed forests, forest edges | В |
| Eastern towhee | Brushy areas, woodlands with shrubby understory | Upland areas | В |
| American tree sparrow | Brushy areas | | W |
| Chipping sparrow | Open woodlands, parks, yards | Also nests in open or mixed pine woods | В |
| Field sparrow | Old fields | Likes some trees present in weedy overgrown fields | В |
| Savannah sparrow | Open fields; marshes; dunes | Farmland, airports, man-made habitats. Probably seen in winter in Evesham | B - North Jersey & Salem Co.; W |
| Grasshopper sparrow | Old fields, fallow farm fields | Likes hedgerows. Uncommon | В |
| Fox sparrow | Woodlands | Brushy Thickets In Woodlands | M & W |
| Song sparrow | Open areas, suburbs, yards | Bushy areas and edges; hedgerows | В |
| Lincoln's sparrow | Grassy patches near brush and trees | Fall migrant | M |
| Swamp sparrow | Wetlands | Freshwater marshes; edges of bogs | B & M |
| Swamp sparrow | | Woodland edges, thickets, hedgerows, feeders; common in | Dam |
| White-throated sparrow | Woodlands; brushy areas | winter | W |
| White-crowned sparrow | Brushy areas; pastures | Uncommon | W |
| Dark-eyed junco | Woodlands, open areas, feeders | Common in winter | W |
| Northern cardinal | Woodlands, suburbs, parks, yards | Common in all habitats | В |
| Rose-breasted grosbeak | Woodlands | Open deciduous woods; edges | B-North Jersey; M |
| Blue grosbeak | Old fields; woodland edges | Nests at Aerohaven | В |
| Indigo bunting | Woodland edges; open brushy areas; farmland | Not abundant in much of Pinelands | В |

| Species | General habitat | Preferred habitat/township sightings | Status In South Jersey* |
|-----------------------------------|---|---|----------------------------|
| Bobolink | Farmland; marshes | Fallow fields; marsh reeds. Uncommon | B - Mostly North Jersey |
| Red-winged blackbird | Wetlands, fields, pastures | Common. Mix in winter flocks | В |
| Eastern meadowlark | Farmland, open fields | Grassy fields, open meadows. Uncommon | В |
| Rusty blackbird Common grackle | Woodlands, ;swampy thickets Open areas | Mix less with other blackbirds. Winter visitor Highly abundant. Mix in winter flocks | W & M B |
| Brown-headed cowbird | Open woodlands | Mix in winter flocks | В |
| Orchard oriole | Scrubby woodlands with some tall trees | Also orchards, parks. Somewhat uncommon. Not in Pinelands center. | В |
| Baltimore oriole | Open woodlands | Deciduous tall trees; edges; parks. Fairly common. Not in Pinelands center. | В |
| Purple finch | Woodlands; brushy areas | Winter visitor in Evesham | B- North Jersey; W |
| House finch | Suburbs; feeders | Nest in conifers; abundant at winter feeders | В |
| Pine siskin | Open woodlands, old fields | Often with goldfinches in small flocks | R |
| American goldfinch | Old fields; orchards; hedgerows; suburbs, thistle feeders | Residential areas; common | В |
| House sparrow | Open areas | Common in all habitats | В |

* **B** = **Breeding**; **M** = **Migrant**; **W** = **Winter**; **R** = **Year-round resident** Sources: Walsh, Joan, et al. <u>Birds of New Jersey</u>; Personal observation: Ken Tischner, Steven Sobocinski

APPENDIX F: ENDANGERED AND THREATENED SPECIES IN EVESHAM TOWNSHIP

| Scientific name | Common Name | Federal Status* | NJ Status* | State Rank** |
|-------------------------------------|---------------------------|--------------------|------------|---------------------|
| Carex barrattii | Barratt's Sedge | | | S4 |
| Cornus foemina | Stiff Dogwood | | | S2 |
| Helonias bullata | Swamp-pink | LT | E | S3 |
| Penstemon laevigatus | Smooth Beardtongue | | E | S1 |
| Ranunculus longirostris | Long-beak Water Buttercup | | | S2 |
| Satittaria australis | Southern Arrowhead | | E | S1 |
| Sphenopholis pensylvanica | Swamp Oats | | | S2 |
| Utricularia biflora | Two-flower Bladderwort | | E | S1 |
| Haliaeetus leucocephalus | bald eagle | | Е | S1B,S1N |
| Strix varia | barred owl | | <u> </u> | S1B,S1N S2B, S2N |
| Toxostoma rufum | brown thrasher | | SC/S | S3B, S4N |
| Rana virgatipes | carpenter frog | | SC | \$3 |
| Terrapene carolina carolina | eastern box turtle | | SC | S3 |
| Lampropeltis g. getula | eastern king snake | | U | S3 |
| Bufo woodhousii fowleri | Fowler's toad | | SC | S3 |
| Ardea Herodias | great blue heron | | SC/S | S3B, S4N |
| Pituophis melanoleucus melanoleucus | northern pine snake | | Т | S2 |
| Hyla andersonii | Pine barrens tree frog | | Т | S2 |
| Melanerpes erythrocephalus | red-headed woodpecker | | T/T | S2B, S2N |
| Buteo lineatus | red-shouldered hawk | | E/T | S1B, S2N |
| Crotalus horridus horridus | timber rattlesnake | | E | S1 |
| Alasmidonta undulate | triangle floater | | Т | S2 |
| Hylocichla mustelina | wood thrush | | SC/S | S3B |

* Key to Federal and State Status Codes

| Т | Threatened species – may become endangered if conditions surrounding the species begin to or continue to |
|-----|--|
| | deteriorate. |
| E | Endangered species – one whose prospects for survival within the state are in immediate danger due to one or |
| | many factors. |
| INC | Increasing species – population has exhibited a significant increase |
| S | Stable species |
| D | Declining species – species that exhibited a continued decline in population numbers of the years. |
| SC | Special Concern – specials that warrant special attention because of some evidence of decline, inherent |
| | vulnerability to environmental deterioration, or habitat modification that would result in their becoming a |
| | Threatened species |

** Key to State Element Rank

| S1 | Critically imperiled in NJ because of extreme rarity (5 or fewer occurrences or very few remaining individuals or |
|----|---|
| | acres). |
| S2 | Imperiled in NJ because of rarity (6 to 20 occurrences). |
| S3 | Rare in state with 21 to 50 occurrences. Includes elements which are widely distributed but with small |
| | populations/acreage, or with restricted distribution but locally abundant. |
| S4 | Apparently secure in state, with many occurrences. |
| S5 | Demonstrably secure in state and essentially ineradicable under present conditions. |
| SX | Elements that have been determined or are presumed to be extirpated from New Jersey. All historical occurrences |
| | have been searched and a reasonable search of potential habitat has been completed. No longer a conservation |
| | priority. |
| SH | Element of historical occurrence in New Jersey. No extant occurrences are known, but not all historical |
| | occurrences have been surveyed, and unsearched potential habitat remains. Remains a conservation priority. |
| В | Breeding |
| Ν | Non-breeding |

CAUTIONS AND RESTRICTIONS ON NATURAL HERITAGE DATA

The quantity and quality of data collected by the Natural Heritage Program is dependent on the research and observations of many individuals and organizations. Not all of this information is the result of comprehensive or site-specific field surveys. Some natural areas in New Jersey have never been thoroughly surveyed. As a result, new locations for plant and animal species are continuously added to the database. Since data acquisition is a dynamic, ongoing process, the Natural Heritage Program cannot provide a <u>definitive</u> statement on the presence, absence, or condition of biological elements in any part of New Jersey. Information supplied by the Natural Heritage Program summarizes existing data known to the program at the time of the request regarding the biological elements on the elements or areas being considered, nor should hever be regarded as final statements on the elements assessments. The attached data is provided as one source of information to assist others in the preservation of natural diversity.

This office cannot provide a letter of interpretation or a statement addressing the classification of wetlands as defined by the Freshwater Wetlands Act. Requests for such determination should be sent to the DEP Land Use Regulation Program, P.O. Box 401, Trenton, NJ 08625-0401.

The Landscape Project was developed by the Division of Fish & Wildlife, Endangered and Nongame Species Program to map critical habitat for rare animal species. Some of the rare species data in the Landscape Project is in the Natural Heritage Database, while other records were obtained from other sources. Natural Heritage Database response letters will list <u>all</u> species (if any) found during a search of the Landscape Project. However, any reports that are included with the response letter will only reference specific records if they are in the Natural Heritage Database. This office cannot answer any inquiries about the Landscape Project. All questions should be directed to the DEP Division of Fish and Wildlife, Endangered and Nongame Species Program, P.O. Box 400, Trenton, NJ 08625-0400.

This cautions and restrictions notice must be included whenever information provided by the Natural Heritage Database is published.

NJ De Divis

NJ Department of Environmental Protection Division of Parks and Forestry Natural Lands Management

APPENDIX G: STATE THREATENED AND ENDANGERED SPECIES

| | В | irds | | |
|---------------------------|-----------------------------|--------|-------------------------|---------------------------------|
| Ene | dangered | | Threate | ened |
| Bittern, American | Botaurus lentiginosos BR | Bob | olink | Dolichonyx oryzivorus BR |
| Eagle, bald | Haliaeetus leucocephalus BR | Eagl | e, bald | Haliaeetus leucocephalus NB |
| Falcon, peregrine | Falco peregrinus | Haw | k, Cooper's | Accipiter cooperii |
| Goshawk, northern | Accipiter gentilis BR | Haw | k, red-shouldered | Buteo lineatus NB |
| Grebe, pied-billed | Podilymbus podiceps | Nigh | t-heron, black-crowned | Nycticorax nycticorax BR |
| Harrier, northern | Circus cyaneus BR | - | t-heron, yellow-crowned | Nyctanassa violaceus |
| Hawk, red-shouldered | Buteo lineatus BR | Knot | , red | Calidris canutus BR |
| Owl, short-eared | Asio flammeus BR | Ospr | rey | Pandion haliaetus BR |
| Plover, piping | Charadrius melodus** | Owl | barred | Strix varia |
| Sandpiper, upland | Batramia longicauda | Owl | long-eared | Asio otus |
| Shrike, loggerhead | Lanius ludovicianus | Rail, | black | Laterallus jamaicensis |
| Skimmer, black | Rynchops niger BR | Skin | nmer, black | Rynchops niger NB |
| Sparrow, Henslow's | Ammodramus henslowii | Spar | row, grasshopper | Ammodramus savannarum BR |
| Sparrow, vesper | Pooecetes gramineus BR | Spar | row, Savannah | Passerculus sandwichensis BR |
| Tern, least | Sterna antillarum | Spar | row, vesper | Pooecetes gramineus NB |
| Tern, roseate | Sterna dougallii** | Woo | dpecker, red-headed | Melanerpes erythrocephalus |
| Wren, sedge | Cistothorus platensis | | | |
| | Re | ptiles | 5 | |
| Ι | Endangered | • | | atened |
| Rattlesnake, timber | Crotalus h. horridus | | Snake, northern pine | Pituophis m. melanoleucus |
| Snake, corn | Elaphe g. guttata | | Turtle, Atlantic green | Chelonia mydas** |
| Snake, queen | Regina septemvittata | | Turtle, wood | Clemmys insculpta |
| Turtle, bog | Clemmys muhlenbergii** | | Turrie, wood | Cieninys inscuipia |
| | Clemmys munienbergu | | | |
| Atlantic hawksbill | Eretmochelys imbricata** | | | |
| Atlantic leatherback | Dermochelys coriacea** | | | |
| Atlantic loggerhead | Caretta caretta** | | | |
| Atlantic Ridley | Lepidochelys kempi** | | | |
| | Amp | hihia | inc | • |
| I | Endangered | 111010 | | atened |
| Salamander, blue-spotted | Ambystoma laterale | | Salamander, eastern mud | Pseudotriton montanus |
| Salamander, eastern tiger | Ambystoma tigrinum | | Salamander, long-tailed | Eurycea longicauda |
| Treefrog, southern gray | Hyla chrysocelis | | Treefrog, pine barrens | Hyla andersonii |

| | Inverteb | orates | |
|--|----------------------------|---|--------------------------|
| En | dangered | Thre | atened |
| Beetle, American burying | Nicrophorus mericanus** | Elfin, frosted (butterfly) | Callophrys irus |
| Beetle, northeastern beach tiger | Cincindela d. dorsalis** | Floater, triangle (mussel) | Alasmidonta undulata |
| Copper, bronze | Lycaena hyllus | Fritillary, silver-bordered (butterfly) | Bolaria selene myrina |
| Floater, brook (mussel) | Alasmidonta varicosa | Lampmussel, eastern (mussel) | Lampsilis radiata |
| Floater, green (mussel) | Lasmigona subviridis | Lampmussel, yellow (mussel) | Lampsilis cariosa |
| Satyr, Mitchell's (butterfly) | Neonympha m. mitchellii** | Mucket, tidewater (mussel) | Leptodea ochracea |
| Skipper, arogos (butterfly) | Atrytone arogos arogos | Pondmussel, eastern (mussel) | Ligumia nasuta |
| Skipper, Appalachian grizzled (butterfly) | Pyrgus wyandot | White, checkered (butterfly) | Pontia protodice |
| Wedgemussel, dwarf | Alasmidonta heterodon** | | |
| Μ | ammals | Fis | shes |
| En | dangered | Endangered | |
| Bat, Indiana | Myotis sodalis** | Sturgeon, shortnose | Acipenser brevirostrum** |
| Bobcat | Lynx rufus | | |
| Whale, black right | Balaena glacialis** | | |
| Whale, blue | Balaenoptera musculus** | | |
| Whale, fin | Balaenoptera physalus** | | |
| Whale, humpback | Megaptera novaeangliae** | | |
| Whale, sei | Balaenoptera borealis** | | |
| Whale, sperm | Physeter macrocephalus** | | |
| Woodrat, Allegheny | Neotoma floridana magister | | |

** Also on the federal Endangered and Threatened list BR – breeding population only; NB – non-breeding population only

Source: NJ Division of Fish and Wildlife Endangered and Nongame Species Program. "New Jersey's Endangered and Threatened Wildlife." 2008. Available online: <u>http://www.nj.gov/dep/fgw/tandespp.htm</u> (Accessed March 3, 2009).

Information was taken from the Evesham Historic Preservation Commission's website **EVESHAM TOWNSHIP**

APPENDIX H: PARTIAL INVENTORY OF LOCALLY SIGNIFICANT HISTORIC SITES IN

(http://www.historic-evesham.org/hpc/sites.asp)

Key: | NR = National Register | SR = State Register | SHPO = State Historic Preservation Office

| Name | Location/ National Register/ State Register | Description |
|--|--|---|
| Savich Farm (Benjamin | E. Main St. | The mimary cionificance of this momenty lies in the notantial for the aveavation of |
| Cooper Farm) [Site] (ID#807) | NR: 12/12/1978 (NR Reference #: 78001744) | Archaic cremation contents property has in the potentiar of the extension of additional archeological remains. Excavation revealed extensive and unusual Archaic cremation cemetery dating back to 2,300 B.C. and late Woodland features. Unfortunately, the Italianate Savich farmhouse, built circa 1870, and its noteworthy |
| | SR: 12/16/1977 | interior burned in 1985. |
| | Brick Road, west of Evans Road | Dr. Daniel Wills settled on a plantation on Rancocas Creek after arriving in Burlington on the "Kent" in 1677. He later acquired large landholdings in the region. This house stands on a 1888 acre parcel originally purchased by James |
| Jacob Wills House (ID#809) | NR: 11/1/1990 (NR Reference #: 89002296) | Wills in 1737. The house remained in the Wills family until 1906 when the property was sold to George and Margaret Olt. The exterior of the house is an excellent example of a local 18th Flemish checkerboard farm house. The clapboard section appears to be the oldest part of the house. The center chimnev placement is |
| | SR: 11/29/1989 | unusual for this region. This house is one of the few surviving Flemish bond with glazed headers farmhouses in Evesham. |
| | 810 Cropwell Road | The Meeting House is a fine example of a traditional rural Quaker meeting house, typical of those built in the Philadelphia/southern New Jersey region. In 1785, Cronvell mambers of the Freeham Friends enveloped of a second to on which they |
| Cropwen Friends Meetinghouse (ID#795) | NR: 8/14/1992 (NR Reference #: 92000976) | cuopwent memors of the Dysamm 11 ruleus purchased a 2 acts from Evesham's built a school, completed 1786. They desired a meeting separate from Evesham's and first worshipped in a nearby schoolhouse in 1794. The brick meeting house was built in 1809, with money bequeathed by Samuel Borroughs expressly for that |
| | SR: 6/25/1992 | purpose, and reflects the prosperity of the Friends at that time. This structure and its setting is the only tangible non-residential link to the original colonial Quaker settlements of Evesham Township. |

| Name | Location/ National Register/ State Register | Description |
|---|--|--|
| William and Susan Evans House (ID#801) | 2 Bills Lane NR: 8/14/1992 (NR Reference #: 92000978) SR: 6/25/1992 | The house is architecturally significant as a structure embodying the distinctive characteristics of early 19th century brick farmhouse once so numerous in southern New Jersey. Because the house was built in sections, it also effectively conveys the evolution of a house from its beginnings in the Federal period to a larger house with Victorian features. As a whole, the house illustrates the evolution of a Quaker farmhouse from the late 18th century through the 19th century. The house is also historically significant because of its affiliation with members of the Evans family, early settlers of Evesham Township. Descendants of the original owners continue to live at Hillside Farm. |
| Thomas Hollinshead House (ID#804) | 18 West Stow Road NR: 8/14/1992 (NR Reference #: 92000977) SR: 6/25/1992 | Thomas Hollinshead inherited 450 acres from his grandfather Thomas Eves II and built the house in 1776. Gable end headers "H" is for Hollinshead, "T" for Thomas and "L" for his wife, Lydia. Hollinshead actively participated in township affairs as a trustee of the Cropwell Meeting, as an executor of and witness to many wills and as a guardian to orphans. The house is believed to be one of the sites in Evesham used by British soldiers retreating from Philadelphia to Monmouth June 18-19, 1778, and being devout Quakers with no desire for combat, the Hollinshead family abandoned their home during the retreat. The Hollinshead family heirs sold the property to William Allcott, whose name appears on the 1859 and 1876 maps. The last to farm the property was Ed Stowe. He sold the property to the Formigli Company in 1982. The house was sold to Frank Messina for \$1 for restoration. Architecturally, the house significant as a fine example of colonial architecture in this area with some unique features. The asymmetry of the three bay front facade, house in half are some of the unusual features of the house. Interior woodwork house in half are some of the unusual features of the house. Interior woodwork house in half are some of the unusual features of the house. Interior woodwork |
| Evans-Cooper House (ID#799) | North Elmwood Road NR: 8/26/1993 (NR Reference #: 93000868) SR: 7/20/1993 | The house is architecturally significant as a structure embodying the distinctive characteristics of a late 18th and early 19th century brick farmhouse. Because the house was built in sections, it also effectively conveys the evolution of a house from its beginnings in the Federal period to a larger house with Second Empire features. As a whole, the house illustrates the evolution of a late 18th century farmhouse through the 19th century. The house is also historically significant because of its affiliation with members of the Evans family, early settlers of Evesham Township. The house was probably built by John Evans [1770-1841]. The house descended in the Evans family in the 19th century. Lydia Evans Cooper, wife of Benjamin Cooper inherited the house. It was probably during her ownership that the house was "modernized" with Second Empire features. |

| Name | Location/National | Description |
|---|---|---|
| Thomas and Mary Evens House (ID#802) | South Elmwood Road NR: 8/26/1993 (NR Reference #: 93000867) SR: 7/20/1993 | The house is significant as a structure that shows the evolution of a late 18th century residence through two centuries. The building is a good example of a brick Evesham farmhouse with a dated gable, a building type acknowledged as being threatened in the 1985 Survey. The house is also historically significant because of its affiliation with members of the Evens and Eves families, early settlers of Evesham Township. The house is located on the original 1,000 acre Evans tract. Thomas Evens was the grandson of the original settler Thomas Evans tract. Thomas Evens was the grandson of the original settler Thomas Evans. Letters formed by brick headers in the E gable end are "E" Evens. "T" Thomas and "M" "Mary Eves, his wife. Mary Evens, was the duaghter of Joseph Eves, for whom "Eveshor" was named. The land at this site provided meadows for a dairy, prime farmhand for grains, thay and vegetables, and a clear spring. Thomas Rootal several farms and tracts of stroodlands. The last farmer at the site was Robert Jaggard, for whom the Jaggard School was named. |
| John Inskeep Homestead (ID#2987) | 70 North Locust Road NR: 8/26/1993 (NR Reference #: 93000866) SR: 7/20/1993 | The house is significant as an example of an 18th century Evesham township farmhouse that has evolved over time. The first house on the site, built in c. 1725 by John Inskeep II, burned in 1770. A new house was built in 1771 by John Inskeep III probably on the same foundation of the burned structure. It is believed that the north side of the structure is the house built in c. 1771. A c. 1810 addition was addeed by either John Inskeep Haines and her husband Joshua Haines. The house remained in Inskeep family until 1936. The most profitable use of the land was for a dairy, meadows, grain and hay. The enormous barns, now demolished, stored hay and house the large dairy herd. The house appears on the 1876 Burlington County map as the property of Dr. Elijah Woolston, husband of Rachel Inskeep Haines Woolston. |
| Amos Evans House (ID#797) | 501 East Main Street, Marlton NR: 9/2/1994 (NR Reference #: 94001008) SR: 6/28/1994 | This house sits on part of the original 1000 acre property of the Thomas Evans family. William, eldest son of Thomas, received 200 acres of the property as a gift from his father, and constructed the original house on this site c. 1740. Two brick additions were made to the original frame house. The current house on this site was probably built in 1785 by Enoch Evans. Two families and their descendants have occupied the farm, Evans for 211 years, and Goorge Bowker since 1912. The house is significant because it has retained a high degree of late 18th century architectural details. It is one of the few remaining brick farmhouses with glazed headers and construction date on the gale end. The house has retained an extraordinary amount of original interior detail including hardware, doors, and beaded board partitions. The house is also historically significant because of its affiliation with members of the Evans, early settlers of Evesham Township. |

| Name | Location/ National Revister/ State Revister | Description |
|--------------------------------|---|---|
| Stokes-Evans House (ID#808) | 52 East Main Street, Marlton NR: 8/30/1994 (NR Reference #: 94001009) SR: 6/28/1994 | The house is an outstanding example of a vermacular Federal/Greek Revival style house. Most notable are its Greek Revival N elevation porch and the numerous surviving interior elements. The property is also notable for its associations with local residents, merchant Isaac Stokes and State Assemblyman and surveyor Ezra Evans. Henry Lippincott [surveyor, sheriff] and Mark Lippincott [coal dealer] also resided here. The public library was also housed in this building for many years. This building on East Main Street is one on the streetscape which reflects Marlton's history from the nineteenth to the twentieh centuries. Architecture found in Mark streetscape has an example of almost every type of architecture found in Marlton including Federal, Victorian pattern book, and American Foursquares. See the East Main Street Streetscape Survey Form for further information. |
| Darnell House (ID#796) | 960 Tuckerton Rd. SHPO Opinion: 2/15/1978 | This house sits on part of the original 1000 acre property of the Evans family. Nathan Evans purchased 233 acres from his father Thomas in 1756 and presumably built this house. The house was built to face the Marlton Pike constructed in the 1750s. When Nathan died in 1769 the property was divided among his four sons. His son Isaac inherited the house. The house is identified on the 1849, 1859 and 1876 Evesham Township maps as the property of the Darnell family. This dwelling is one of several brick farmhouses in the Township. |
| Isaac Evans House (ID#800) | 875 East Main Street SHPO Opinion: 2/15/1978 | This house sits on part of the original 1000 acre property of the Evans family. Isaac Evans purchased 186 acres from his father Thomas in 1750 and presumably built a house. The Evesham Township maps indicate that the house was owned by the Evans family through much of the 19th century. The house was owned by Clayton Evens in c. 1900. The house is believed to have been a stop on the Underground Railroad although there is no known documentary evidence to prove this claim. |
| Pine Grove Chapel (ID#805) | Tuckerton Road and Marlton Pike SHPO Opinion: 2/15/1978 | This building is the focal point of the hamlet of Pine Grove and the only building to perpetuate the name. Until the building was built in 1906 the congregants met in a nearby Quaker schoolhouse at 130 Paul Road. |

| Name | Location/National Register/State Register | Description |
|---------------------------|---|---|
| Quaker School (ID#806) | 130 Paul Rd. SHPO Opinion: 2/15/1978 | This building is one of two schools in Evesham built by the Quakers in the 18th century. The earliest school located at Cropwell, built in 1785, was demolished. Atlases of Evesham Township indicate it was used as public school in the 19th century. Congregants met here at the turn of the century before Pine Grove Chapel [Survey #087] was constructed. |
| M.R. Wills House (ID#810) | 2240 Old Marlton Pike SHPO Opinion: 2/15/1978 | The 1849, 1859 and 1876 Evesham township maps identify this as the property of M. R. Wills. The Wills family were early settlers of Evesham Township. |

DELAWARE VALLEY REGIONAL PLANNING COMMISSION

Publication Abstract

| Title: | Environmental Resource Inventory for Evesham Township, Burlington County, New Jersey | Date Published: Publication No. | July 2009 09065 | |
|--------|--|------------------------------------|--------------------|--|
| | | | | |

Geographic Area Covered: Evesham Township, Burlington County, New Jersey

Key Words: Burlington County, conservation, conservation planning, endangered species, Evesham Township, environment, environmental resource inventory, environmental commission, historic structures, master planning, natural resources, threatened species, wildlife.

ABSTRACT

This publication documents the natural and community resources of Evesham Township, Burlington County, New Jersey. The natural resource information includes descriptions, tables and maps of land use; soils; steep slopes; drinking water aquifers and wells; surface waters including watersheds, streams, lakes, wetlands, and floodplains; impacts on water resources; groundwater; vegetation including forests and grasslands; animal communities; threatened and endangered species; NJ Landscape Project, Heritage Priority Sites, and Pinelands conditions. There is also an Environmental Issues section that includes information on known contaminated sites, radon, flooding, and well contamination. Community resources that are briefly described include population, transportation, water and sewer infrastructure, township services, and protected open space. A short history of the community is also included along with an inventory of registered historic buildings.

For More Information Contact:

Delaware Valley Regional Planning Commission 190 North Independence West Philadelphia, PA 19106-1572 Phone: 215-592-1800 Fax: 215-592-9125 Internet: www.dvrpc.org

Staff Contacts:

Suzanne McCarthy, Project Manager Elizabeth Houser GIS Analyst

<u>Email</u>

smccarthy@dvrpc.org ehouser@dvrpc.org

